

+NOTICE!!

These documents have been scanned!

Do not place un-scanned documents beneath this notice!

Do not remove this notice from this file!

GPO Jacket No. 560-102
Print Order 61549
Rise Business Services, LLC
Job=AZ15 9/11/2019



Box Number= AZ15236



Claim Begin-End: AMC089414-AMC089423

1 Initial Receipt



AZ15236-3

AMC087936-AMC093366

BUREAU OF LAND MANAGEMENT

No. 95950

Internal 6-9-80 of

10-22-79

DATE

PARENT SERIAL NUMBER

ASSIGNMENT SERIAL NUMBER

Mining Claim Location Notices(10): Wolf #1 et al - SUBJECT
APPLICANT: REMITTER IF DIFFERENT THAN APPLICANT:

T. M. Johnson
Box 164
Mayer, AZ 86333

Indexed

A me 89414 thru 89423

PURPOSE	FUND SYMBOL	AMOUNT
FILING FEE EARNED	140850	50.00
ADVANCE FILING FEE AND/OR RENTAL	14X6800	

ACRES	COUNTY	OLD LEASE	NEW LEASE
NEW LEASE			

	FUND SYMBOL	COUNTY	AMOUNT
APPLY: FILING FEE	140850		
RENTAL			

ASSIGNMENT: COMPLETE AREA

PORTION OF AREA: ASSIGNED AREA

RETAINED AREA

REFUND

RETAIN IN UNEARNED ACCOUNT

TOTAL

REMARKS

OF INTEREST BUT NOT OF SPECIFIC AREA:

BOND FILED

NO BOND FILED

BY _____ DATE _____

DO NOT ACCEPT THIS COPY AS A RECEIPT

ACCOUNTING ADVICE COPY

UNITED STATES
DEPARTMENT OF THE INTERIOR
BUREAU OF LAND MANAGEMENT

No. **959500**

Internal
6-4-80 of

10-22-79

DATE

PARENT SERIAL NUMBER

ASSIGNMENT SERIAL NUMBER

Mining Claim Location Notices(10): Wolf #1 et al SUBJECT
APPLICANT: REMITTER IF DIFFERENT THAN APPLICANT:

T. M. Johnson
Box 164
Mayer, AZ 86333

Indexed

Ame 89414 thru 89423

PURPOSE	FUND SYMBOL	AMOUNT
FILING FEE EARNED	140850	50.00
ADVANCE FILING FEE AND/OR RENTAL	14X6800	

ACRES	COUNTY	OLD LEASE	NEW LEASE
NEW LEASE			

	FUND SYMBOL	COUNTY	AMOUNT
APPLY: FILING FEE	140850		
RENTAL			

ASSIGNMENT:
COMPLETE AREA

PORTION OF AREA:
ASSIGNED AREA

RETAINED AREA

OF INTEREST BUT NOT
OF SPECIFIC AREA:

BOND FILED

NO BOND FILED

REFUND

RETAIN IN UNEARNED ACCOUNT

TOTAL

REMARKS

BY _____ DATE _____

DO NOT ACCEPT THIS COPY AS A RECEIPT

CASE FOLDER COPY

T. M. JOHNSON
Box 164
Mayer, AZ. 86333

10-17-79

Holding check for

\$15.00

8 claims timely filed - arcot
Wolf - \$25.00 due

Goodwin claim not timely filed.

10-22 12:30 -

talked to Mr. Johnson.

He will bring \$25.00 in
today. AS

RECEIVED
B. L. M. AZ STATE OFFICE
OCT 18 1979
10:00 A.M.
PHOENIX, ARIZONA

ARCO GROUP 1-2-3-4

Placer

timely filed

4 claims

480

8 claims timely filed
1 claim not timely
filed

Need 25.00 more

Tom Johnson

Mayer A 2

183

632-9294

10/22
10:30 AM - no answer

10-15-79

(480)

\$ Blounts
acceptable

[Faint, illegible handwritten notes in red ink]

NOTICE!!

These documents have been scanned!

Do not place un-scanned documents beneath this notice!

Do not remove this notice from this file!

GPO Jacket No. 560-102
Print Order 61549
Rise Business Services, LLC
Job=AZ15 9/11/2019



Box Number= AZ15236



Claim Begin-End: AMC089414-AMC089423

2 Correspondence



AZ15236-3

AMC087936-AMC093366

**NO
DOCUMENTS
FOUND**

NO DOCUMENTS FOUND
NO DOCUMENTS FOUND

NOTICE!!

These documents have been scanned!

Do not place un-scanned documents beneath this notice!

Do not remove this notice from this file!

GPO Jacket No. 560-102
Print Order 61549
Rise Business Services, LLC
Job=AZ15 9/11/2019



Box Number= AZ15236



Claim Begin-End: AMC089414-AMC089423

3 Transfers



AZ15236-3

AMC087936-AMC093366

**NO
DOCUMENTS
FOUND**

NO DOCUMENTS FOUND
NO DOCUMENTS FOUND

NOTICE!!

These documents have been scanned!

Do not place un-scanned documents beneath this notice!

Do not remove this notice from this file!

GPO Jacket No. 560-102
Print Order 61549
Rise Business Services, LLC
Job=AZ15 9/11/2019



Box Number= AZ15236



Claim Begin-End: AMC089414-AMC089423

4 Annual Filings



AZ15236-3 AMC087936-AMC093366

LEAD AMC SERIAL NUMBER	Lead AMC SERIAL NUMBER(S) Lead		
AMC 32569	82212	92803	313473
326311	329388	362558	74734
33180	328593	368415	198365
291140	60532	254410	258455
328689	350903	96051	170911
374274	142355	357837	11413
329800	356380	112605	371350
329013	48976	355930	300332
308433	316493	321061	326754
291104	356553	129334	292017
126405	329388	157621	292924
331232	89414	102389	38911
350275	235841	364340	259812
326772	174224	76950	
327930	395761	91760	
328302	366267	130488	
374726	236096	366269	
339964	62606	313836	
364689	95198	314626	
247112	254410	371802	
338207	126534	89414	
338379	244561	329318	
371802	358378	314304	

When recorded mail to:
 Roadrunner Prospectors Club
 P. O. Box 56804
 Phoenix, AZ 85079

AMC 32569
 326311
 33180
 291140
 328689
 374274
 329800
 329013
 308433

MAINTENANCE FEE PAYMENT IN LIEU OF ASSESSMENT WORK FOR THE UPCOMING
 ASSESSMENT YEAR BEGINNING SEPTEMBER 1, 2009.

Seq. #	AMC #	Claim Name	County	Cnty Record Data	Township	Range	Section
1	326311	Carrie #1	Maricopa	93 0174157	7N	3W	31
2	326312	Carrie #2	Maricopa	93 0174158	7N	3W	31
3	326313	Carrie #3	Maricopa	93 0174160	7N	3W	30
4	326314	Carrie #4	Maricopa	93 0174159	7N	3W	30
5	291104	Cass #2	Maricopa	92 0366284	7N	3W	29
6	328698	Cass #4	Maricopa	93 0885578	7N	3W	29
7	328699	Cass #5	Maricopa	93 0885577	7N	3W	29
8	328700	Cass #6	Maricopa	93 0885576	7N	3W	29
9	328701	Cass #7	Maricopa	93 0885575	7N	3W	29
10	328702	Cass #8	Maricopa	93 0885574	7N	3W	29
11	374275	Charles' Dream	Maricopa	2006 1491112	7N	3W	20
12	326322	Double R	Maricopa	93 0174149	6N	4W	12
13	350275	Gold Bug	Maricopa	98 0535738	6N	6W	26
14	350276	Gold Master	Maricopa	98 0535739	6N	6W	26
15	329800	Gypsy Moth 1	Maricopa	94 0218517	7N	3W	21
16	329801	Gypsy Moth 2	Maricopa	94 0218518	7N	3W	21
17	326323	Jake #1	Maricopa	93 0174147	7N	3W	29
18	326324	Jake #2	Maricopa	93 0174146	7N	3W	29
19	326325	Jake #3	Maricopa	93 0174145	7N	3W	29
20	329013	Jake #4	Maricopa	94 0021775	7N	3W	29
21	333426	La Siesta #1	Maricopa	94 0185054	7N	3W	30
22	333427	La Siesta #3	Maricopa	94 0185054	7N	3W	30
23	350277	Lobo	Maricopa	98 0535741	6N	6W	26
24	374274	Lori's Place	Maricopa	2006 1491113	7N	3W	20
25	350278	Mine Lab	Maricopa	98 0535740	6N	6W	26
26	308433	Ocotillo #1	Maricopa	90 0506459	7N	3W	17 & 20
27	308434	Ocotillo #2	Maricopa	90 0506460	7N	3W	17 & 18
28	326326	Ocotillo #3	Maricopa	93 0174155	7N	3W	17
29	326319	Pat	Maricopa	93 0174152	7N	3W	31
30	326315	Pennyweight #1	Maricopa	93 0174148	7N	3W	29

RECEIVED
 STATE OF ARIZONA
 AUG 26 A 0:14

The name and address of the owner of the Claims for which this is prepared is:

Roadrunners Prospectors Club Inc.
 P. O. Box 56804
 Phoenix, AZ 85079

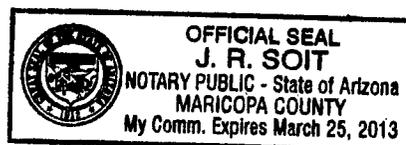
Signature: [Handwritten Signature] (agent)

Date: 8/26/09

STATE OF ARIZONA }
 COUNTY OF MARICOPA } SS

This instrument was acknowledged before me this 26 day of August, 2009, by Jack Englund in witness whereof, I herewith set my hand and official seal.

[Handwritten Signature] NOTARY PUBLIC
 Expires March 25th 2013



When recorded mail to:
 Roadrunner Prospectors Club
 P. O. Box 56804
 Phoenix, AZ 85079

AMC 126405
 331232
 350275

MAINTENANCE FEE PAYMENT IN LIEU OF ASSESSMENT WORK FOR THE UPCOMING
 ASSESSMENT YEAR BEGINNING SEPTEMBER 1, 2009.

Seq. #	AMC #	Claim Name	County	Cnty Record Data	Township	Range	Section
✓ 31	326316	Pennyweight #2	Maricopa	93 0174156	7N	3W	29
✓ 32	326327	Pilgram #1	Maricopa	93 0174153	7N	3W	31
✓ 33	126406	Randy B.	Maricopa	15049 221-222	7N	3W	30
✓ 34	326772	Range Bull # 1	Maricopa	93 0363063	7N	3W	21
✓ 35	331233	Red Basin #1	Maricopa	94 0383049	6N	6W	26
✓ 36	327930	Red Bird # 7	Maricopa	93 0897433	7N	3W	17
✓ 37	327931	Red Bird # 8	Maricopa	93 0897432	7N	3W	20
✓ 38	328302	Red Bird # 9	Maricopa	93 0897431	7N	3W	17
✓ 39	328303	Red Bird #10	Maricopa	93 0819961	7N	3W	17
✓ 40	374726	Roslyn's Roost	Maricopa	2006 1445012	7N	3W	17
✓ 41	329020	RR #1	Maricopa	94 0021782	6N	4W	1
✓ 42	329021	RR #2	Maricopa	94 0021783	6N	4W	1
✓ 43	329022	RR #3	Maricopa	94 0021784	6N	4W	1
✓ 44	329023	RR #4	Maricopa	94 0021785	6N	4W	1
✓ 45	339964	RR #5	Maricopa	96 0488373	6N	4W	1
✓ 46	339965	RR #6	Maricopa	96 0488374	6N	4W	1
✓ 47	364688	RR #7	Maricopa	2005 0477984	6N	4W	1
✓ 48	364689	RR #8	Maricopa	2005 0477985	6N	4W	1
✓ 49	247112	Sando	Maricopa	85 0559653	7N	3W	28
✓ 50	338207	Seven Grand	Maricopa	98 0139764	7N	4W	25
✓ 51	350279	Webster Mine	Maricopa	98 0535742	6N	6W	26
✓ 52	350280	Whistler	Maricopa	98 0535743	6N	6W	26
✓ 53	350281	Wickenburg	Maricopa	98 0535744	6N	6W	26

23

STATE OF ARIZONA }
 COUNTY OF MARICOPA }SS

This instrument was acknowledged before me this 26th day of August, 2009, by Jack Simpson
 in witness whereof I herewith set my hand and official seal.

[Signature] NOTARY PUBLIC
 March 25th 2013 Expires

The name and address of the owner of the Claims for which this is prepared is:

Roadrunners Prospectors Club Inc. ARIZONA
 P. O. Box 56804
 Phoenix, AZ 85079

Signature: [Signature] (agent)

Date: 8/26/09



When recorded mail to:

Roadrunner Prospectors Club
P. O. Box 56804
Phoenix, AZ 85079

82212
329388
328593
60532
350983
142355
356380

MAINTENANCE FEE PAYMENT IN LIEU OF ASSESSMENT WORK FOR THE UPCOMING
ASSESSMENT YEAR BEGINNING SEPTEMBER 1, 2009.

Seq. #	AMC #	Claim Name	County	Cnty Record Data	Township	Range	Section
1	358379	Aquarius Ext. West #1	Yavapai	3633817 4076 797	10N	2E	18
2	358380	Aquarius Ext. West #2	Yavapai	3633818 4076 798	10N	2E	18
3	358381	Aquarius Ext. West #3	Yavapai	3633819 4076 799	10N	2E	18
4	358382	Aquarius Ext. West #4	Yavapai	3633820 4076 800	10N	2E	18
5	48976	Aquarius #1	Yavapai	0801 192	10N	2E	7
6	62606	Aquarius #2	Yavapai	1001 437	10N	2E	7
7	48977	Aquarius #3	Yavapai	0801 194	10N	2E	7, 18
8	316493	Aquarius Extension	Yavapai	2402 767	10N	2E	18
9	356553	Au Sum 1	Yavapai	4511 771	10N	2E	28,29,32,33
10	329388	Bad Luck	Yavapai	2780 912-913	12N	1W	14, 23
11	82213	Bean Bag #1	Yavapai	0965 338	12N	1W	28
12	89414	Bean Bag #2	Yavapai	1249 413	12N	1W	28
13	235841	Betty 4	Yavapai	1713 778	12N	1W	14
14	235842	Betty 5	Yavapai	1713 780	12N	1W	14
15	174224	Big Rock #1	Yavapai	1469 76-77	12N	1W	12, 11
16	174225	Big Rock #2	Yavapai	1469 78-79	12N	1W	10
17	329394	Bonny	Yavapai	2780 924-925	2N	1W	30
18	395761	Bumble Bee King	Yavapai	4651 956	9N	2E	5
19	328605	Burro #1	Yavapai	2742 988-989	12N	1W	33
20	328606	Burro #2	Yavapai	2742 986-978	11N	1W	4
21	64830	Cat Claw	Yavapai	0912 239	9N	4W	6
22	328703	CeeDee #1	Yavapai	2746 703	8N	1W	5
23	328593	CeeDee #2	Yavapai	2742 961	8N	1W	5
24	328594	CeeDee #3	Yavapai	2742 963	8N	1W	5
25	328595	CeeDee #4	Yavapai	2742 965	8N	1W	5
26	328704	CeeDee #5	Yavapai	2746 705	8N	1W	5
27	328597	CeeDee #7	Yavapai	2742 969	8N	1W	4
28	328598	CeeDee #8	Yavapai	2742 971	8N	1W	4
29	329392	Clinton	Yavapai	2780 920-921	12N 12N	1W 2W	30, 25
30	329393	Clyde	Yavapai	2780 922-923	12N 12N	1W 2W	30, 25
31	366267	Cobis Gold	Yavapai	4281 505	11.5N	1E	19
32	350910	Devils Nest AU 12	Yavapai	3620 62-63	9N	4W	6
33	350907	Devils Nest AU 9	Yavapai	3620 60-61	9N	4W	6
34	142356	Donkey Mine #4	Yavapai	1422 292-293	12N	1W	33
35	356382	Ducbill #1	Yavapai	27429 1402 63-64	12N	1W	17
36	356383	Ducbill #2	Yavapai	27430 1402 65	12N	1W	17
37	236096	Gary's Place #1A	Yavapai	1714 194	12N	1W	14
38	328705	Genes Dream	Yavapai	2746 707-708	9.5N	2E	20, 21

The name and address of the owner of the Claims for which this is prepared is:

Roadrunners Prospectors Club Inc.
P. O. Box 56804
Phoenix, AZ 85079

STATE OF ARIZONA }
COUNTY OF MARICOPA } SS

This instrument was acknowledged before me this 26th day of August, 2009, by John E. S. Bright
In witness whereof I herewith set my hand and official seal.

Signature: [Signature] (agent)

[Signature] NOTARY PUBLIC
Expires

Date: 8/26/09



When recorded mail to:
 Roadrunner Prospectors Club
 P. O. Box 56804
 Phoenix, AZ 85079

95198
 254410
 126534

RECEIVED
 STATE OF ARIZONA
 MARICOPA COUNTY
 PHOENIX, ARIZONA
 AUG 26 2009

MAINTENANCE FEE PAYMENT IN LIEU OF ASSESSMENT WORK FOR THE UPCOMING
 ASSESSMENT YEAR BEGINNING SEPTEMBER 1, 2009.

Seq. #	AMC #	Claim Name	County	Cnty Record Data	Township	Range	Section
39	244561	Gold Dust #2	Yavapai	1781 512	11N	3E	30
40	95198	Gold Palace I	Yavapai	1256 447-448	12N	1W	19
41	95199	Gold Palace II	Yavapai	1256 450-451	12N	1W	19
42	95200	Gold Palace III	Yavapai	1256 453-454	12N	1W	19
43	95201	Gold Palace IV	Yavapai	1256 456-457	12N	1W	19
44	95202	Gold Palace V	Yavapai	1256 459-460	12N	1W	19
45	95205	Gold Palace VIII	Yavapai	1256 468-469	12N	1W	30
46	329390	Good Luck	Yavapai	2780 916-917	12N	1W	23, 24
47	92803	Goodwin #1	Yavapai	1058 779	12N	1W	28, 33
48	329391	Great Luck	Yavapai	2780 918-919	12N	1W	24
49	371802	Happy Times	Yavapai	4390 621	13N	3W	29, 32
50	358378	Hidden Treasure	Yavapai	3633816 4076 796	12N	2W	25, 30, 36
51	254411	Hinny	Yavapai	20571	11N	1E	34
52	362558	Holly Marie	Yavapai	3769442 4190 312	9.5N	2E	20, 21
53	368415	Jack's Hideaway	Yavapai	4308 863	13N	3W	29
54	254410	JackAss	Yavapai	20570	11N	1E	34, 35
55	112606	Janet Lynn #2	Yavapai	1331 561	10N	1E	12, 13
56	96051	JDR 1	Yavapai	1267 825-826	12.5N	2W	21
57	96052	JDR 2	Yavapai	1267 827-828	12.5N	2W	21
58	96053	JDR 3	Yavapai	1267 829-830	12.5 13N	2W 2W	21, 33
59	254412	Jenny	Yavapai	20569	11N	1E	34
60	357837	Karen Lynn	Yavapai	4039 541-542	9N	4W	6
61	350905	King Duck II	Yavapai	3620 58-59	10N 9N	4W 3W	31, 6
62	112605	Laura Kay #1	Yavapai	1331 563-565	10N	1E	12, 13
63	355930	Leave No Holes #1	Yavapai	3892 472	9N	5W	12
64	355931	Leave No Holes #2	Yavapai	3892 471	9N	5W	12
65	355932	Leave No Holes #3	Yavapai	3892 470	9N	5W	13
66	355933	Leave No Holes #4	Yavapai	3892 469	9N	5W	13
67	321061	Lefty #2	Yavapai	2479 560-561	8N	1E	30
68	350906	Little Terry	Yavapai	3620 63-64	9N	4W	6
69	95204	Lots Of Rock	Yavapai	1256 465-466	12N	1W	19
70	126538	Mandella 10	Yavapai	1371 343-344	10N	2E	31
71	129334	Mandella 12	Yavapai	1376 706-708	10N	2E	30
72	157621	Mandella 14	Yavapai	1436 981-982	10N	2E	30
73	102389	Mandella 2 & 3	Yavapai	1293 289-290	10N	2E	30
74	126535	Mandella 7	Yavapai	1437 985	10N	2E	30
75	126536	Mandella 8	Yavapai	1371 339-340	10N	2E	30
76	126537	Mandella 9	Yavapai	1371 341-342	10N	2E	30
77	364340	Mary Francis	Yavapai	3824744 4236 718	13N	1E	29

The name and address of the owner of the Claims for which this is prepared is:

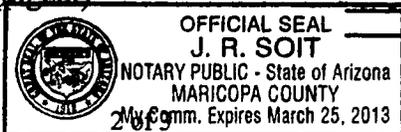
Roadrunners Prospectors Club Inc.
 P. O. Box 56804
 Phoenix, AZ 85079

STATE OF ARIZONA }
 COUNTY OF MARICOPA } SS

This instrument was acknowledged before me this 26th day of August, 2009, by Jack S. Soit in witness whereof I herewith set my hand and official seal.

Signature: *Jack S. Soit* (agent)

Date: 8/29/09



NOTARY PUBLIC
 Expires

When recorded mail to:
 Roadrunner Prospectors Club
 P. O. Box 56804
 Phoenix, AZ 85079

76950
 91760
 138488
 366267
 313836
 314626
 371802
 89414

MAINTENANCE FEE PAYMENT IN LIEU OF ASSESSMENT WORK FOR THE UPCOMING
 ASSESSMENT YEAR BEGINNING SEPTEMBER 1, 2009.

Seq. #	AMC #	Claim Name	County	Cnty Record Data	Township	Range	Section
78	329318	Mercer's Place	Yavapai	2777 216	11N	1W	4
79	76951	Merciful Heavens #2	Yavapai	0956 72	12N 11N	1W 1W	33, 4
80	95203	More Than Lot Of Rock	Yavapai	1256 462-463	12N	1W	19
81	329389	No Luck	Yavapai	2780 914-915	12N	1W	23
82	314304	Oro De Valenzuela	Yavapai	3436 378-002	11N	1E	14
83	313473	Patriot #1	Yavapai	2347 704-705	11N	1W	4
84	313474	Patriot #2	Yavapai	2347 706-707	11N	1W	3, 4
85	313475	Patriot #3	Yavapai	2347 708-709	11N	1W	3
86	313476	Patriot #4	Yavapai	2347 710-711	11N	1W	3
87	313477	Patriot #5	Yavapai	2347 712-713	11N	1W	3
88	130489	Protecto #2	Yavapai	1381 826-827	12N	1W	33
89	366268*	Renees Best Chance	Yavapai	4281 507	13N	3W	32
90	191670	Roadrunner #1	Yavapai	1514 754-755	12.5N	1W	25
91	191671	Roadrunner #2	Yavapai	1514 756-757	12.5N	1W	25
92	366269*	Rough Road	Yavapai	4281 503	11.5N	1E	30
93	313839	RR Humbug #1	Yavapai	2352 464	8N	1E	31
94	313840	RR Humbug #2	Yavapai	2352 401	8N	1E	31
95	314631	RR Humbug #3	Yavapai	2360 845	8N	1E	29, 30, 31
96	371803	Saddle Tramps	Yavapai	4390 622	13N	3W	29
97	74734	Sharon Lee #1	Yavapai	0912 397	11N	1E	35, 36
98	74735	Sharon Lee #2	Yavapai	0912 398	11N	1E	35
99	74736	Sharon Lee #3	Yavapai	0912 399	10N	1E	2
100	74737	Sharon Lee #4	Yavapai	0912 400	10N	1E	1, 2
101	366270*	Stuck Duck	Yavapai	4281 506	13N	3W	32
102	366271	Tegans Bank	Yavapai	4281 504	11.5N	1E	30
103	196365	Turkey Buzzard #1	Yavapai	1529 712	11N	3E	30
104	258456	Turkey Buzzard #2	Yavapai	1838 872	11N	3E	30
105	258457	Turkey Buzzard #3	Yavapai	1838 874	11N	3E	30
106	258458	Turkey Buzzard #4	Yavapai	1838 876	11N	3E	30
107	258455	Turkey Buzzard Ext.	Yavapai	1838 870	11N	3E	30
108	170911	Wednesday Hope #1	Yavapai	1467 691	10N	2E	31
109	11413	Wednesday Hope #4	Yavapai	1015 726	9.5N 10N	2E 2E	20, 32
110	371350	Wilgers Wish	Yavapai	4372 442	13N	3W	32
111	89420	Wolf 1	Yavapai	0961 673	11.5N	1E	31
112	89421	Wolf 2	Yavapai	0961 674	11.5N	1E	31
113	89422	Wolf 3	Yavapai	0961 675	11.5N	1E	31
114	89423	Wolf 4	Yavapai	0961 676	11.5N	1E	31
115	300332	Wolf 5	Yavapai	2208 526-527	11.5N	1E	31
116	300333	Wolf 6	Yavapai	2208 524-525	11N	1E	6

The name and address of the owner of the Claims for which this is prepared is:

Roadrunners Prospectors Club Inc.
 P. O. Box 56804
 Phoenix, AZ 85079

STATE OF ARIZONA
 COUNTY OF MARICOPA } SS

Signature: *[Handwritten Signature]*

Date: *8/26/09*



This instrument was acknowledged before me this *26* day of *August*, 20*09*, by *Jack Embrecht* in witness whereof I herewith set my hand and official seal.
[Signature] NOTARY PUBLIC
 Expires *March 25 2013*

When recorded mail to:
 Roadrunner Prospectors Club
 P. O. Box 56804
 Phoenix, AZ 85079

MAINTENANCE FEE PAYMENT IN LIEU OF ASSESSMENT WORK FOR THE UPCOMING
 ASSESSMENT YEAR BEGINNING SEPTEMBER 1, 2009.

Seq. #	AMC #	Claim Name	County	Cnty Record Data	Township	Range	Section
✓ 1	326754	Keystone #1	Pinal	1922 836	5S	15E	4
✓ 2	326764	Keystone #11	Pinal	1922 856	5S	15E	4
✓ 3	326765	Keystone #12	Pinal	1922 858	5S	15E	4
✓ 4	326757	Keystone #4	Pinal	1922 842	5S	15E	4
✓ 5	326758	Keystone #5	Pinal	1922 844	5S	15E	4
✓ 6	326760	Keystone #7	Pinal	1922 848	5S	15E	4
✓ 7	326761	Keystone #8	Pinal	1922 850	5S	15E	4
✓ 8	326762	Keystone #9	Pinal	1922 852	5S	15E	4

RECEIVED
 MARICOPA STATE OFFICE
 2009 AUG 26 A 10:14
 PHOENIX, ARIZONA

STATE OF ARIZONA }
 COUNTY OF MARICOPA } SS

This instrument was acknowledged before me this 26th day of August, 2009, by Jack Engbrecht
 In witness whereof I herewith set my hand and official seal.

[Signature] NOTARY PUBLIC
March 25th 2013 Expires

The name and address of the owner of the Claims for which this is prepared is:

Roadrunners Prospectors Club Inc.
 P. O. Box 56804
 Phoenix, AZ 85079

Signature: [Signature] (agent)
 Date: 8/24/09



When recorded mail to:
 Roadrunner Prospectors Club
 P. O. Box 56804
 Phoenix, AZ 85079

259812

MAINTENANCE FEE PAYMENT IN LIEU OF ASSESSMENT WORK FOR THE UPCOMING
 ASSESSMENT YEAR BEGINNING SEPTEMBER 1, 2009.

Seq. #	AMC #	Claim Name	County	Cnty Record Data	Township	Range	Section
✓ 1	292017	C-6 Placer	La Paz	86 6719	4N	20W	23
✓ 2	292924	CD7 Placer	La Paz	86 6943	4N	20W	14,15,23
✓ 3	259813	D6 Placer	La Paz	86 4195	4N	20W	26
✓ 4	38911	Diablo Placer	La Paz	1089 958-959	4N	20W	24 & 25
✓ 5	259814	Eastside Placer	La Paz	86 4196	4N	20W	23

RECEIVED
 PHOENIX, ARIZONA
 2009 AUG 26 A 10:14
 PHOENIX, ARIZONA

STATE OF ARIZONA }
 COUNTY OF MARICOPA } SS

This instrument was acknowledged before me this 26th day of August, 2009, by Jack Engelbrecht
 In witness whereof I herewith set my hand and official seal.

[Signature] NOTARY PUBLIC
 My Comm. Expires March 25th 2013

The name and address of the owner of the Claims for which this is prepared is:

Roadrunners Prospectors Club Inc.
 P. O. Box 56804
 Phoenix, AZ 85079

Signature: [Signature] (agent)

Date: 8/26/09



United States Department of the Interior

Bureau of Land Management
 BUSINESS & SUPPORT SVCS DIV
 ONE N CENTRAL AVE SUITE 800
 PHOENIX, AZ 85004 -4427
 Phone: (602) 417-9200

Receipt

No: 1987532

Transaction #: 2051706
Date of Transaction: 08/26/2009

CUSTOMER:	ROADRUNNER PROSPECTORS CLUB INC PO BOX 56804 PHOENIX, AZ 85079-6804 US
------------------	--

LINE #	QTY	DESCRIPTION	REMARKS	UNIT PRICE	TOTAL
1	1.00	LOCATABLE MINERALS / MINING CLAIMS-NOT NEW-UNADJUD, ONE AUTH NO. ONLY / MINING CLAIM MONEY RECEIVED CASES: AMC326311/\$25480.00	MAINT 2010/182	- n/a -	25480.00
TOTAL:					\$25,480.00

PAYMENT INFORMATION			
1	AMOUNT:	25480.00	POSTMARKED: N/A
	TYPE:	CHECK	RECEIVED: 08/26/2009
	CHECK NO:	6928	
	NAME:	ROADRUNNER PROSPECTORS CLUB INC PO BOX 56804 PHOENIX AZ 85079-6804 US	

REMARKS

This receipt was generated by the automated BLM Collections and Billing System and is a paper representation of a portion of the official electronic record contained therein.

ENTERED INTO COMPUTER

SEP 16 2008

LEAD FILE NUMBERS:

AMC 126403; 247112; 291104; 302433; 3026311; 326772;
 327930; 328902; 328689; 329019; 329019; 329820; 331232;
 333426; 338207; 339964; 350275; 364688; 374274;
 374275; 374726; 258453; 300332; 319836; 314304; 314626;
 316492; 321061; 328573; 328689; 329318; 329988; 368415;
 371950; 371802; 344938; 355930; 356703; 356380; 313473;
 357837; 358903; 371802; 381455; 364940; 364820; 365711; 366267;

LEAD AMC SERIAL NUMBER	AMC SERIAL NUMBER(S)	NUMBER OF CLAIM(S)
AMC 362558		
11419		
48976		
62606		
64830		
74734		
76950		
88818		
89414		
92803		
95198		
358378		
358377		
358379		
348628		
95198		
96051		
102389		
112605		
126534		
129934		
130488		
142355		

ENTERED INTO COMPUTER

SEP 16 2008

LEAD FILE NUMBERS:

AMC 126405; 247112; 291104; 308433; 326311; 326772;
 327930; 328902; 328689; 329019; 329019; 329800; 331232;
 333426; 338207; 339964; 350275; 364688; 374274;
 374275; 374726; 258455; 300332; 313836; 314304; 314626;
 316492; 321061; 328593; 328689; 329318; 329388; 368415;
 371350; 371802; 344338; 355990; 356709; 356380; 313473;
 357837; 350902; 371802; 331455; 364340; 364820; 365711; 366267;

LEAD AMC SERIAL NUMBER	AMC SERIAL NUMBER(S)	NUMBER OF CLAIM(S)
AMC 362558		
11413		
48976		
62606		
64830		
74734		
76950		
82210		
89414		
92803		
95198		
358378		
358377		
358379		
348638		
95198		
96051		
102389		
112605		
136534		
129334		
130488		
142355		

When recorded mail to:
 Roadrunner Prospectors Club
 P. O. Box 56804
 Phoenix, AZ 85079

RECEIVED
 BLM AZ STATE OFFICE

2008 AUG 27 P 12: 38


MAINTENANCE FEE PAYMENT IN LIEU OF ASSESSMENT WORK FOR THE UPCOMING
 ASSESSMENT YEAR BEGINNING SEPTEMBER 1, 2008.

#	AMC #	Claim Name	County	Cty Record Data	Twnshp	Range	Section
1	126406	Randy B.	Maricopa	15049 221-222	7N	3W	30
L 2	247112	Sando	Maricopa	85 0559653	7N	3W	28
L 3	291104	Cass #2	Maricopa	92 0366284	7N	3W	29
L 4	308433	Ocotillo #1	Maricopa	90 0506459	7N	3W	17 & 20
5	308434	Ocotillo #2	Maricopa	90 0506460	7N	3W	17 & 18
L 6	326311	Carrie #1	Maricopa	93 0174157	7N	3W	31
7	326312	Carrie #2	Maricopa	93 0174158	7N	3W	31
8	326313	Carrie #3	Maricopa	93 0174160	7N	3W	30
9	326314	Carrie #4	Maricopa	93 0174159	7N	3W	30
10	326315	Pennyweight #1	Maricopa	93 0174148	7N	3W	29
11	326316	Pennyweight #2	Maricopa	93 0174156	7N	3W	29
12	326319	Pat	Maricopa	93 0174152	7N	3W	31
13	326322	Double R	Maricopa	93 0174149	6N	4W	12
14	326323	Jake #1	Maricopa	93 0174147	7N	3W	29
15	326324	Jake #2	Maricopa	93 0174146	7N	3W	29
16	326325	Jake #3	Maricopa	93 0174145	7N	3W	29
17	326326	Ocotillo #3	Maricopa	93 0174155	7N	3W	17
18	326327	Pilgram #1	Maricopa	93 0174153	7N	3W	31
L 19	326772	Range Bull # 1	Maricopa	93 0363063	7N	3W	21
L 20	327930	Red Bird # 7	Maricopa	93 0897433	7N	3W	17
21	327931	Red Bird # 8	Maricopa	93 0897432	7N	3W	20
L 22	328302	Red Bird # 9	Maricopa	93 0897431	7N	3W	17
23	328303	Red Bird # 10	Maricopa	93 0819961	7N	3W	17
24	328698	Cass #4	Maricopa	93 0885578	7N	3W	29
25	328699	Cass #5	Maricopa	93 0885577	7N	3W	29
26	328700	Cass #6	Maricopa	93 0885576	7N	3W	29
27	328701	Cass #7	Maricopa	93 0885575	7N	3W	29
28	328702	Cass #8	Maricopa	93 0885574	7N	3W	29
L 29	329013	Jake #4	Maricopa	94 0021775	7N	3W	29

The name and address of the owner of the Claims for which this is prepared is:
 Roadrunners Prospectors Club Inc.
 P. O. Box 56804
 Phoenix, AZ 85079

29/50

Signature: *[Handwritten Signature]* (agent) Date: *8/27/08*



When recorded mail to:
 Roadrunner Prospectors Club
 P. O. Box 56804
 Phoenix, AZ 85079

RECEIVED
 BLM AZ STATE OFFICE

2008 AUG 27 P 12:38


MAINTENANCE FEE PAYMENT IN LIEU OF ASSESSMENT WORK FOR THE UPCOMING
 ASSESSMENT YEAR BEGINNING SEPTEMBER 1, 2008.

#	AMC #	Claim Name	County	Cty Record Data	Twncshp	Range	Section
19013 30	329020	RR #1	Maricopa	94 0021782	6N	4W	1
31	329021	RR #2	Maricopa	94 0021783	6N	4W	1
32	329022	RR #3	Maricopa	94 0021784	6N	4W	1
33	329023	RR #4	Maricopa	94 0021785	6N	4W	1
L 34	329800	Gypsy Moth 1	Maricopa	94 0218517	7N	3W	21
35	329801	Gypsy Moth 2	Maricopa	94 0218518	7N	3W	21
1232 36	331233	Red Basin #1	Maricopa	94 0383049	6N	6W	26
L 37	333426	La Siesta #1	Maricopa	94 0185054	7N	3W	30
38	333427	La Siesta #3	Maricopa	94 0185054	7N	3W	30
L 39	338207	Seven Grand	Maricopa	98 0139764	7N	4W	25
L 40	339964	RR #5	Maricopa	96 0488373	6N	4W	1
41	339965	RR #6	Maricopa	96 0488374	6N	4W	1
L 42	350275	Gold Bug	Maricopa	98 0535738	6N	6W	26
43	350276	Gold Master	Maricopa	98 0535739	6N	6W	26
44	350277	Lobo	Maricopa	98 0535741	6N	6W	26
45	350278	Mine Lab	Maricopa	98 0535740	6N	6W	26
46	350279	Webster Mine	Maricopa	98 0535742	6N	6W	26
47	350280	Whistler	Maricopa	98 0535743	6N	6W	26
48	350281	Wickenburg	Maricopa	98 0535744	6N	6W	26
L 49	364688	RR #7	Maricopa	2005 0477984	6N	4W	1
50	364689	RR #8	Maricopa	2005 0477985	6N	4W	1
L 51	374274	Lori's Place	Maricopa	2006 1491113	7N	3W	20
L 52	374275	Charles' Dream	Maricopa	2006 1491112	7N	3W	20
L 53	374726	Roslyn's Roost	Maricopa	2006 1445012	7N	3W	17

04/SC

The name and address of the owner of the Claims for which this is prepared is:
 Roadrunners Prospectors Club Inc.
 P. O. Box 56804
 Phoenix, AZ 85079

Signature: [Handwritten Signature] (agent) Date: 8/27/08



When recorded mail to:

Roadrunner Prospectors Club
P. O. Box 56804
Phoenix, AZ 85079

RECEIVED
BLMAZ STATE OFFICE

2008 AUG 27 P 12:38

MAINTENANCE FEE PAYMENT IN LIEU OF ASSESSMENT WORK FOR THE UPCOMING
ASSESSMENT YEAR BEGINNING SEPTEMBER 1, 2008.

#	AMC #	CLAIM NAME	COUNTY	CNTY RECORD DATA	TWNSHIP	RANGE	SECTION
58455 65	258456	Turkey Buzzard #2	Yavapai	1838 872	11N	3E	30
66	258457	Turkey Buzzard #3	Yavapai	1838 874	11N	3E	30
67	258458	Turkey Buzzard #4	Yavapai	1838 876	11N	3E	30
L 68	300332	Wolf 5	Yavapai	2208 526-527	11.5N	1E	31
69	300333	Wolf 6	Yavapai	2208 524-525	11N	1E	6
318836 70	313839	RR Humbug #1	Yavapai	2352 464	8N	1E	31
71	313840	RR Humbug #2	Yavapai	2352 401	8N	1E	31
L 72	314304	Oro De Valenzuela	Yavapai	3436 378-002	11N	1E	14
314626 73	314631	RR Humbug #3	Yavapai	2360 845	8N	1E	29, 30, 31
L 74	316493	Aquarius Extension	Yavapai	2402 767	10N	2E	18
L 75	321061	Lefty #2	Yavapai	2479 560-561	8N	1E	30
L 76	328593	CeeDee #2	Yavapai	2742 961	8N	1W	5
77	328594	CeeDee #3	Yavapai	2742 963	8N	1W	5
78	328595	CeeDee #4	Yavapai	2742 965	8N	1W	5
79	328597	CeeDee #7	Yavapai	2742 969	8N	1W	4
80	328598	CeeDee #8	Yavapai	2742 971	8N	1W	4
81	328605	Burro #1	Yavapai	2742 988-989	12N	1W	33
82	328606	Burro #2	Yavapai	2742 986-978	11N	1W	4
328684 83	328703	CeeDee #1	Yavapai	2746 703	8N	1W	5
84	328704	CeeDee #5	Yavapai	2746 705	8N	1W	5
85	328705	Genes Dream	Yavapai	2746 707-708	9.5N	2E	20, 21
L 86	329318	Mercer's Place	Yavapai	2777 216	11N	1W	4
L 87	329388	Bad Luck	Yavapai	2780 912-913	12N	1W	14, 23
88	329389	No Luck	Yavapai	2780 914-915	12N	1W	23
89	329390	Good Luck	Yavapai	2780 916-917	12N	1W	23, 24
90	329391	Great Luck	Yavapai	2780 918-919	12N	1W	24
91	329392	Clinton	Yavapai	2780 920-921	12N 12N	1W 2W	30, 25
92	329393	Clyde	Yavapai	2780 922-923	12N 12N	1W 2W	30, 25
93	329394	Bonny	Yavapai	2780 924-925	2N	1W	30
L 94	368415	Jack's Hideaway	Yavapai	4308 863	13N	3W	29
L 95	371350	Wilgers Wish	Yavapai	4372 442	13N	3W	32
371802 96	371803	Saddle Tramps	Yavapai	4390 622	13N	3W	29

The name and address of the owner of the Claims for which this is prepared is:

Roadrunners Prospectors Club Inc.
P. O. Box 56804
Phoenix, AZ 85079

Signature: *[Handwritten Signature]* (agent)

Date: 8/27/08

32/50

[Handwritten Signature]

When recorded mail to:
 Roadrunner Prospectors Club
 P. O. Box 56804
 Phoenix, AZ 85079

RECEIVED
 BLM AZ STATE OFFICE

2008 AUG 27 P 12:38
 MAINTENANCE FEE PAYMENT IN LIEU OF ASSESSMENT FOR THE UPCOMING
 ASSESSMENT YEAR BEGINNING SEPTEMBER 1, 2008.

PHOENIX, ARIZONA

#	AMC #	CLAIM NAME	COUNTY	CNTY RECORD DATA	TWNSHIP	RANGE	SECTION
L 97	344338	Ambush Canyon	Yavapai	3353 481-482	7N	2W	10
98	344340	Hold-up Creek	Yavapai	3353 485-486	7N	2W	10
99	344342	Kathi's Place	Yavapai	3353 489-490	7N	2W	11
100	344343	Tres Creeks	Yavapai	3353 491-492	7N	2W	10
L 101	355930	Leave No Holes #1	Yavapai	3892 472	9N	5W	12
102	355931	Leave No Holes #2	Yavapai	3892 471	9N	5W	12
103	355932	Leave No Holes #3	Yavapai	3892 470	9N	5W	13
104	355933	Leave No Holes #4	Yavapai	3892 469	9N	5W	13
L 105	356703	Bitter Creek Flats	Yavapai	3353 473-474	7N	2W	11
356382 106	356382	Ducbill #1	Yavapai	27429 1402 63-64	12N	1W	17
107	356383	Ducbill#2	Yavapai	27430 1402 65	12N	1W	17
L 108	313473	Patriot #1	Yavapai	2347 704-705	11N	1W	4
109	313474	Patriot #2	Yavapai	2347 706-707	11N	1W	3, 4
110	313475	Patriot #3	Yavapai	2347 708-709	11N	1W	3
111	313476	Patriot #4	Yavapai	2347 710-711	11N	1W	3
112	313477	Patriot #5	Yavapai	2347 712-713	11N	1W	3
L 113	357837	Karen Lynn	Yavapai	4039 541-542	9N	4W	6
350905 114	350905	King Duck II	Yavapai	3620 58-59	10N 9N	4W 4W	31, 6
115	350906	Little Terry	Yavapai	3620 63-64	9N	4W	6
116	350907	Devils Nest AU 9	Yavapai	3620 60-61	9N	4W	6
117	350910	Devils Nest AU 12	Yavapai	3620 62-63	9N	4W	6
L 118	371802	Happy Times	Yavapai	4390 621	13N	3W	29, 32
L 119	331455	Chris #1	Yavapai	2919 631	12N	2W	36
L 120	364340	Mary Francis	Yavapai	3824744 4236 718	13N	1E	29
64820 121	364821	Ray's Right Place	Yavapai	3837647 4247 553	12N	1W	24
L 122	365711	Diggerns Paradise	Yavapai	3864391 4269 775	12.5N	1W	26, 27
L 123	366267	Cobis Gold	Yavapai	4281 505	11.5N	1E	19
124	366271	Tegans Bank	Yavapai	4281 504	11.5N	1E	30
125	366269	Rough Road	Yavapai	4281 503	11.5N	1E	30
L 126	362558	Holly Marie	Yavapai	3769442 4190 312	9.5N	2E	20, 21
366267 127	366268	Renees Best Chance	Yavapai	4281 507	13N	3W	32
128	366270	Stuck Duck	Yavapai	4281 506	13N	3W	32

The name and address of the owner of the Claims for which this is prepared is:

Roadrunners Prospectors Club Inc.
 P. O. Box 56804
 Phoenix, AZ 85079

Signature: *Justin E. [Signature]* (agent)

Date: *8/27/08*



OFFICIAL SEAL
 ZACHARY P. GREEN
 NOTARY PUBLIC State of Arizona
 MARICOPA COUNTY
 My Comm. Expires June 2, 2011

When recorded mail to:
 Roadrunner Prospectors Club
 P. O. Box 56804
 Phoenix, AZ 85079

RECEIVED
 BLM AZ STATE OFFICE

2008 AUG 27 P 12:38

MAINTENANCE FEE PAYMENT IN LIEU OF ASSESSMENT WORK FOR THE UPCOMING
 ASSESSMENT YEAR BEGINNING SEPTEMBER 1, 2008.

#	AMC #	CLAIM NAME	COUNTY	CNTY RECORD DATA	TWNSHIP	RANGE	SECTION
L 1	11413	Wednesday Hope #4	Yavapai	1015 726	9.5N 10N	2E 2E	20, 32
L 2	48976	Aquarius #1	Yavapai	0801 192	10N	2E	7
L 3	48977	Aquarius #3	Yavapai	0801 194	10N	2E	7, 18
L 4	62606	Aquarius #2	Yavapai	1001 437	10N	2E	7
L 5	64830	Cat Claw	Yavapai	0912 239	9N	4W	6
L 6	74734	Sharon Lee #1	Yavapai	0912 397	11N	1E	35, 36
L 7	74735	Sharon Lee #2	Yavapai	0912 398	11N	1E	35
L 8	74736	Sharon Lee #3	Yavapai	0912 399	10N	1E	2
L 9	74737	Sharon Lee #4	Yavapai	0912 400	10N	1E	1, 2
76950 82212 L 10	76951	Merciful Heavens #2	Yavapai	0956 72	12N 11N	1W 1W	33, 4
L 11	82213	Bean Bag #1	Yavapai	0965 338	12N	1W	28
L 12	89414	Bean Bag #2	Yavapai	1249 413	12N	1W	28
L 13	89420	Wolf 1	Yavapai	0961 673	11.5N	1E	31
L 14	89421	Wolf 2	Yavapai	0961 674	11.5N	1E	31
L 15	89422	Wolf 3	Yavapai	0961 675	11.5N	1E	31
L 16	89423	Wolf 4	Yavapai	0961 676	11.5N	1E	31
L 17	92803	Goodwin #1	Yavapai	1058 779	12N	1W	28, 33
L 18	95198	Gold Palace I	Yavapai	1256 447-448	12N	1W	19
L 19	95199	Gold Palace II	Yavapai	1256 450-451	12N	1W	19
L 20	95200	Gold Palace III	Yavapai	1256 453-454	12N	1W	19
L 21	95201	Gold Palace IV	Yavapai	1256 456-457	12N	1W	19
L 22	95202	Gold Palace V	Yavapai	1256 459-460	12N	1W	19
L 23	95203	More Than Lot Of Rock	Yavapai	1256 462-463	12N	1W	19
L 24	95204	Lots Of Rock	Yavapai	1256 465-466	12N	1W	19
L 25	358378	Hidden Treasure	Yavapai	3633816 4076 796	12N	2W	25, 30, 36
L 26	358377	Lucky Strike #1	Yavapai	3633815 4076 795	9N	2E	4
L 27	358379	Aquarius Ext. West #1	Yavapai	3633817 4076 797	10N	2E	18
L 28	358380	Aquarius Ext. West #2	Yavapai	3633818 4076 798	10N	2E	18
L 29	358381	Aquarius Ext. West #3	Yavapai	3633819 4076 799	10N	2E	18
L 30	358382	Aquarius Ext. West #4	Yavapai	3633820 4076 800	10N	2E	18
L 31	348628	Vira Anne	Yavapai	9769230 3527 707	12.5N	1W	27

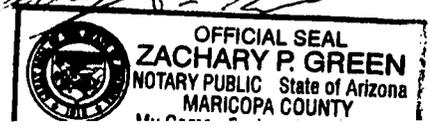
The name and address of the owner of the Claims for which this is prepared is:

Roadrunners Prospectors Club Inc.
 P. O. Box 56804
 Phoenix, AZ 85079

31/50

Signature: *[Handwritten Signature]* (agent)

Date: 8/27/08



When recorded mail to:
 Roadrunner Prospectors Club
 P. O. Box 56804
 Phoenix, AZ 85079

RECEIVED
 BLM AZ STATE OFFICE

2008 AUG 27 P 12:38

MAINTENANCE FEE PAYMENT IN LIEU OF ASSESSMENT WORK FOR THE UPCOMING
 ASSESSMENT YEAR BEGINNING SEPTEMBER 1, 2008.

5198

L

L

L

126534

L

130488

142355

L

L

L

L

L

L

L

L

L

L

L

L

L

L

L

L

#	AMC #	CLAIM NAME	COUNTY	CNTY RECORD DATA	TWNSHIP	RANGE	SECTION
32	95205	Gold Palace VIII	Yavapai	1256 468-469	12N	1W	30
33	96051	JDR 1	Yavapai	1267 825-826	12.5N	2W	21
34	96052	JDR 2	Yavapai	1267 827-828	12.5N	2W	21
35	96053	JDR 3	Yavapai	1267 829-830	12.5 13N	2W 2W	21, 33
36	102389	Mandella 2 & 3	Yavapai	1293 289-290	10N	2E	30
37	112605	Laura Kay #1	Yavapai	1331 563-565	10N	1E	12, 13
38	112606	Janet Lynn #2	Yavapai	1331 561	10N	1E	12, 13
39	126535	Mandella 7	Yavapai	1437 985	10N	2E	30
40	126536	Mandella 8	Yavapai	1371 339-340	10N	2E	30
41	126537	Mandella 9	Yavapai	1371 341-342	10N	2E	30
42	126538	Mandella 10	Yavapai	1371 343-344	10N	2E	31
43	129334	Mandella 12	Yavapai	1376 706-708	10N	2E	30
44	130489	Protecto #2	Yavapai	1381 826-827	12N	1W	33
45	142356	Donkey Mine #4	Yavapai	1422 292-293	12N	1W	33
46	157621	Mandella 14	Yavapai	1436 981-982	10N	2E	30
47	170911	Wednesday Hope #1	Yavapai	1467 691	10N	2E	31
48	174224	Big Rock #1	Yavapai	1469 76-77	12N	1W	12, 11
49	174225	Big Rock #2	Yavapai	1469 78-79	12N	1W	10
50	191670	Roadrunner #1	Yavapai	1514 754-755	12.5N	1W	25
51	191671	Roadrunner #2	Yavapai	1514 756-757	12.5N	1W	25
52	196365	Turkey Buzzard #1	Yavapai	1529 712	11N	3E	30
53	235841	Betty 4	Yavapai	1713 778	12N	1W	14
54	235842	Betty 5	Yavapai	1713 780	12N	1W	14
55	236096	Gary's Place #1A	Yavapai	1714 194	12N	1W	14
56	244561	Gold Dust #2	Yavapai	1781 512	11N	3E	30
57	254410	JackAss	Yavapai	20570	11N	1E	34, 35
58	254411	Hinny	Yavapai	20571	11N	1E	34
59	254412	Jenny	Yavapai	20569	11N	1E	34
60	258455	Turkey Buzzard Ext.	Yavapai	1838 870	11N	3E	30
61	356553	Au Sum 1	Yavapai	B 4511 P 771	10N	2E	28,29,32,33
62	374511	Carolyn D	Yavapai	B 4444 P 69	13N	3W	29
63	374512	Cole Ryan	Yavapai	B 4452 P 916	12.5N	1W	24
64	374513	Caitlin Lisa	Yavapai	B 4452 P 917	12.5, 13N	1W	23,24,35,36

The name and address of the owner of the Claims for which this is prepared is:


Roadrunners Prospectors Club Inc.
 P. O. Box 56804
 Phoenix, AZ 85079

Signature :

[Handwritten Signature] (agent)

Date:

8/27/08



When recorded mail to:
Roadrunner Prospectors Club
P. O. Box 56804
Phoenix, AZ 85079

RECEIVED
BLM AZ STATE OFFICE

2008 AUG 27 P 12:38


MAINTENANCE FEE PAYMENT IN LIEU OF ASSESSMENT WORK FOR THE UPCOMING
ASSESSMENT YEAR BEGINNING SEPTEMBER 1, 2008.
PHOENIX, ARIZONA

#	AMC #	Claim Name	County	Cnty Record Data	Twنشp	Range	Section
L 1	38911	Diablo Placer	LaPaz	1089 958-959	4N	20W	24 & 25
259812 2	259813	D6 Placer	LaPaz	86 4195	4N	20W	26
3	259814	Eastside Placer	LaPaz	86 4196	4N	20W	23
L 4	292017	C-6 Placer	LaPaz	86 6719	4N	20W	23
L 5	292924	CD7 Placer	LaPaz	86 6943	4N	20W	14,15,23

The name and address of the owner of the Claims for which this is prepared is:
Roadrunners Prospectors Club Inc.
P. O. Box 56804
Phoenix, AZ 85079

5/16

Signature: *[Handwritten Signature]* (agent) Date: 8/27/08



When recorded mail to:
Roadrunner Prospectors Club
P. O. Box 56804
Phoenix, AZ 85079

RECEIVED
BLMAZ STATE OFFICE
2008 AUG 27 P 12: 39
PHOENIX, ARIZONA

MAINTENANCE FEE PAYMENT IN LIEU OF ASSESSMENT WORK FOR THE UPCOMING
ASSESSMENT YEAR BEGINNING SEPTEMBER 1, 2008.

#	AMC #	Claim Name	County	Cnty Rec. Data	Twnshp	Range	Section
L 1	326754	Keystone #1	Pinal	1922 836	5S	15E	4
2	326757	Keystone #4	Pinal	1922 842	5S	15E	4
3	326758	Keystone #5	Pinal	1922 844	5S	15E	4
4	326760	Keystone #7	Pinal	1922 848	5S	15E	4
5	326761	Keystone #8	Pinal	1922 850	5S	15E	4
6	326762	Keystone #9	Pinal	1922 852	5S	15E	4
7	326764	Keystone #11	Pinal	1922 856	5S	15E	4
8	326765	Keystone #12	Pinal	1922 858	5S	15E	4

The name and address of the owner of the Claims for which this is prepared is:
Roadrunners Prospectors Club Inc.
P. O. Box 56804
Phoenix, AZ 85079

8/50

Signature: *Jude English* (agent) Date: 8/27/08



When recorded mail to:
Roadrunner Prospectors Club
P. O. Box 56804
Phoenix, AZ 85079


RECEIVED
BLMAZ STATE OFFICE
2008 AUG 27 P 12:39

MAINTENANCE FEE PAYMENT IN LIEU OF ASSESSMENT WORK FOR THE UPCOMING
ASSESSMENT YEAR BEGINNING SEPTEMBER 1, 2008.

#	AMC #	Claim Name	County	Cty Record Data	TwnsHP	Range	Section
1	36282	Bedrock #1	Gila	340 453-454	1N	13E	11
2	36283	Bedrock #2	Gila	598 690-691	1N	13E	11
3	127666	Diamond #1	Gila	598 692-693	1N	13E	14
4	127667	Diamond #2	Gila	598 690-691	1N	13E	14
5	127668	Diamond #3	Gila	598 694-695	1N	13E	11
6	127669	Diamond #4	Gila	529 222-223	1N	13E	2
7	211542	The Gamble	Gila	601 997-998	1N	13E	11

7/5c

The name and address of the owner of the Claims for which this is prepared is:
Roadrunners Prospectors Club Inc.
P. O. Box 56804
Phoenix, AZ 85079



Signature: [Handwritten Signature] (agent) Date: 8/27/08

United States Department of the Interior
Bureau of Land Management
 BUSINESS & SUPPORT SVCS DIV
 ONE N CENTRAL AVE SUITE 800
 PHOENIX, AZ 85004 -4427
 Phone: (602) 417-9200

Receipt

No: 1772745

Transaction #: 1830469	
Date of Transaction: 08/27/2008	
CUSTOMER:	ROADRUNNER PROSPECTORS CLIUB PO BOX 56804 PHOENIX,AZ 85079

LINE #	QTY	DESCRIPTION	REMARKS	UNIT PRICE	TOTAL
1	1.00	LOCATABLE MINERALS / MINING CLAIMS-NOT NEW-UNADJUD,ONE AUTH NO. ONLY / MINING CLAIM MONEY RECEIVED (455) CASES: AMC11413/\$25125.00	MAINT 2009 (201)	- n/a -	25125.00
TOTAL:					\$25,125.00

PAYMENT INFORMATION			
1	AMOUNT:	\$24,125.00	POSTMARKED: N/A
	TYPE:	CHECK	RECEIVED: 08/27/2008
	CHECK NO:	6656	
	NAME:	ROADRUNNER PROSPECTO,	
2	AMOUNT:	\$1,000.00	POSTMARKED: N/A
	TYPE:	CHECK	RECEIVED: 08/27/2008
	CHECK NO:	6669	
	NAME:	ROADRUNNER PROSPECTO,	

REMARKS

This receipt was generated by the automated BLM Collections and Billing System and is a paper representation of a portion of the official electronic record contained therein.

RECEIPT NUMBER: 1554880

85 LEAD FILE NUMBERS (202 CLAIMS)

LEAD AMC NUMBERS:

11413
36282
38911
48976
62606
64830
74734
76950
82212
89414
92803
95198
96051
102389
112605
126405
126534

127666
129334
130488
142355
157621
170911
174224
191670
196365
211542
235841
236096
244561
247112
254410
258455
259812

291104
292017
292924
300332
308433
313473
313836
314304
314626
316493
321061
326311
326754
326772
327930
328302
328593

328689
329013
329318
329388
329800
331232
331455
333426
338207
339964
344338
347608
350275
350903
355930
356380
356553

356703
357837
358377
358378
358379
362558
364340
364688
364820
365711
366267
368415
371350
371802
374274
374511
374726

AMC 362558

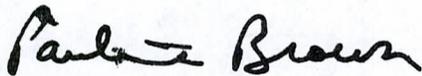
Mailed 10/9/07

October 09, 2007

Dear Mining Claimant:

I wish to bring to your attention an error in your listing of the mining claim number for HOLLY MARIE. You listed AMC328705 (GENES DREAM), when it should actually be AMC362558. I have enclosed a copy of the details along with a copy of the serial register page for the HOLLY MARIE claim. Please note your records and if you have any questions, you can give me a call at 602-417-9360.

Thank You,



Pauline Brown (L.I.E)

LEAD AMC FILE NUMBERS:

RECEIPT NUMBER: 1554880
85 LEAD FILE NUMBERS (202 CLAIMS)
SEE ATTACH LIST FOR LEAD AMC NUMBERS:

TRANSACTION DATE: 08/29/2007 AMOUNT PAID: 25,250.00 DATE ENTERED INTO COMPUTER: Sept. 20, 2007

RECEIPT NUMBER: 1554880 CODE ENTERED: 582 ENTERED BY INITIALS: PB + VERIFIED

LEAD AMCSERIAL NUMBER	AMC SERIAL NUMBER RANGE	NUMBER OF CLAIMS
36282	36282-36283	2
127666	127666-127669	4
211542	211542	1
38911	38911	1
259812	259813-259814	2
292017	292017	1
292924	292924	1
347608	347608-347609	2
326754	326754	1
"	326757-326758	2
"	326760-326762	3
"	326764-326765	2
126405	126406	1
247112	247112	1
291104	291104	1
308433	308433-308434	2
326311	326311-326316	6
"	326319	1
"	326322-326327	6
326772	326772	1

SUB TOTAL = 41

LEAD AMCSERIAL NUMBER	AMC SERIAL NUMBER RANGE	NUMBER OF CLAIMS
327930	327930-327931	2
328302	328302-328303	2
328689	328698-328702	5
329013	329013	1
329013	329020-329023	4
329800	329800-329801	2
331232	331233	1
333426	333426-333427	2
338207	338207	1
339964	339964-339965	2
350275	350275-350281	7
364688	364688-364689	2
374274	374274-374275	2
374726 11413	374726 11413	1 1
48976	48976-48977	2
62606	62606	1
64830	64830	1
74734	74734-74737	4
76950	76951	1
82212	82213	1

SUB TOTAL = 45

LEAD AMCSERIAL NUMBER	AMC SERIAL NUMBER RANGE	NUMBER OF CLAIMS
89414	89414	1
"	89420-89423	4
92803	92803	1
95198	95198-95204	7
358377; 18; 79;	358378-358382	6
95198	95205	1
96051	96051-96053	3
102389	102389	1
112605	112605-112606	2
126534	126535-126538	4
129334	129334	1
130488	130489	1
142355	142356	1
157621	157621	1
170911	170911	1
174224	174224-174225	2
191670	191670-191671	2
196365	196365	1
235841	235841-235842	2
236096	236096	1
244561	244561	1
254410	254410-254412	3
258455	258455-258458	4
356553	356553	1
374511	374511-374513	3
300332	300332-300333	2
313836	313839-313840	2
314304	314304	1
314626	314631	1

SUB TOTAL = 61

LEAD AMCSERIAL NUMBER	AMC SERIAL NUMBER RANGE	NUMBER OF CLAIMS
316493	316493	1
321061	321061	1
328593	328593-328595	3
328593	328597-328598	2
"	328605-328606	2
328689	328703-328705	3
329318	329318	1
329388	329388-329394	7
368415	368415	1
371350	371350	1
371802	371803	1
344338	344338; 340; 342; 343	4
355930	355930-355933	4
356703	356703	1
356380	356382-383	2
313473	313473-313477	5
357837	357837	1
350903	350905-350907	3
"	350910	1
371802	371802	1
331455	331455	1
364340	364340	1
364820	364821	1
365711	365711	1
366267	366267	1
366267	366271	1
"	366268-366270	3
362558	362558	1

SUBTOTAL = 55

GRAND TOTAL = 202 CLAIMS

Mass Add/Delete/Update Action Data

Starting Serial Number Ending Serial Number

328705

328705

Errors:

INVALID ACTION CODE / ASSESSMENT YEAR COMBINATION. - [AMC328705]

	Action Data:	
Action Code:	582	<input type="button" value="Lookup"/>
Action Remark:	2008	
Action Date:	08/28/2007	
Receipt Nr:	1554880	

AMC328705 was listed 2-times, one with claim Name Genes Dream, and the other as Holly Marie. I ran a MC Customer Info Report & found that Holly Marie is actually listed under AMC 362558, therefore I applied the M fee payment to AMC 362558 (Holly Marie)

FB

**DEPARTMENT OF THE INTERIOR
BUREAU OF LAND MANAGEMENT**

MINING CLAIMS

MC Customer Information - WITH Legal Description

ACTIVE CLAIMS

Run Date: 09/26/2007 03:10 PM

Page 6 of 7

Serial No	Claim Name/Number	County	D Claim Type	Last A Yr	Mc Loc Dt	Mr	Twn	Rng	Sec	Subdivision
AMC356383	DUCBILL #2	YAVAPAI	A LODE CLAIM	2008	05/01/2002	14	0120N	0010W	017	NE NW SW
AMC356553	AU SUM 1	YAVAPAI	A PLACER CLAIM	2008	09/07/2002	14	0100N	0020E	028	SW
		YAVAPAI	A PLACER CLAIM	2008	09/07/2002	14	0100N	0020E	029	SE
		YAVAPAI	A PLACER CLAIM	2008	09/07/2002	14	0100N	0020E	032	NE
		YAVAPAI	A PLACER CLAIM	2008	09/07/2002	14	0100N	0020E	033	NW
AMC356703	BITTER CREEK FLATS	YAVAPAI	A PLACER CLAIM	2008	09/01/2002	14	0070N	0020W	011	NW
AMC357837	KAREN LYNN	YAVAPAI	A PLACER CLAIM	2008	01/21/2003	14	0090N	0040W	006	SE
AMC358377	LUCKY STRIKE #1	YAVAPAI	A PLACER CLAIM	2008	09/01/2003	14	0090N	0020E	004	NW
AMC358378	HIDDEN TREASURE	YAVAPAI	A PLACER CLAIM	2008	09/01/2003	14	0120N	0010W	030	SW
		YAVAPAI	A PLACER CLAIM	2008	09/01/2003	14	0120N	0010W	031	NW
		YAVAPAI	A PLACER CLAIM	2008	09/01/2003	14	0120N	0020W	025	SE
		YAVAPAI	A PLACER CLAIM	2008	09/01/2003	14	0120N	0020W	036	NE
AMC358379	AQUARIOUS EXT W #1	YAVAPAI	A PLACER CLAIM	2008	09/01/2003	14	0100N	0020E	018	NW
AMC358380	AQUARIOUS EXT W #2	YAVAPAI	A PLACER CLAIM	2008	09/01/2003	14	0100N	0020E	018	NW
AMC358381	AQUARIOUS EXT W #3	YAVAPAI	A PLACER CLAIM	2008	09/01/2003	14	0100N	0020E	018	NW
AMC358382	AQUARIOUS EXT W #4	YAVAPAI	A PLACER CLAIM	2008	09/01/2003	14	0100N	0020E	018	NW
<u>AMC362558</u>	<u>HOLLY MARIE</u>	YAVAPAI	A PLACER CLAIM	2007	09/01/2004	14	0092N	0020E	020	NE
		YAVAPAI	A PLACER CLAIM	2007	09/01/2004	14	0092N	0020E	021	NW
AMC364340	MARY FRANCIS	YAVAPAI	A PLACER CLAIM	2008	01/21/2005	14	0130N	0010E	029	NE NW
AMC364688	RR #7	MARICOPA	A PLACER CLAIM	2008	02/20/2005	14	0060N	0040W	001	SE
AMC364689	RR #8	MARICOPA	A PLACER CLAIM	2008	02/20/2005	14	0060N	0040W	001	SE
AMC364821	RAY'S RIGHT PLACE	YAVAPAI	A PLACER CLAIM	2008	02/15/2005	14	0120N	0010W	024	NW SW
AMC365711	DIGGERS PARADISE	YAVAPAI	A PLACER CLAIM	2008	05/15/2005	14	0122N	0010W	026	NW
		YAVAPAI	A PLACER CLAIM	2008	05/15/2005	14	0122N	0010W	027	NE
AMC366267	COBI'S GOLD	YAVAPAI	A PLACER CLAIM	2008	06/11/2005	14	0112N	0010E	019	SE
AMC366268	RENEE'S BEST CHANCE	YAVAPAI	A PLACER CLAIM	2008	06/13/2005	14	0130N	0030W	032	NE NW SE
AMC366269	ROUGH ROAD	YAVAPAI	A PLACER CLAIM	2008	06/11/2005	14	0112N	0010E	030	NE
AMC366270	STUCK DUCK	YAVAPAI	A PLACER CLAIM	2008	06/13/2005	14	0130N	0030W	032	NE NW SW SE
AMC366271	TEGANS BANK	YAVAPAI	A PLACER CLAIM	2008	06/11/2005	14	0112N	0010E	030	NE
AMC368415	JACKS HIDEAWAY	YAVAPAI	A PLACER CLAIM	2008	09/08/2005	14	0130N	0030W	029	NE
AMC371350	WILGERS WISH	YAVAPAI	A PLACER CLAIM	2008	03/09/2006	14	0130N	0030W	032	SW
AMC371802	HAPPY TIMES	YAVAPAI	A PLACER CLAIM	2008	04/29/2006	14	0130N	0030W	029	SE
		YAVAPAI	A PLACER CLAIM	2008	04/29/2006	14	0130N	0030W	032	NE
AMC371803	SADDLE TRAMPS	YAVAPAI	A PLACER CLAIM	2008	04/29/2006	14	0130N	0030W	029	SE
AMC374274	LORI'S PLACE	MARICOPA	A PLACER CLAIM	2008	09/30/2006	14	0070N	0030W	020	SE
AMC374275	CHARLES' DREAM	MARICOPA	A PLACER CLAIM	2008	09/30/2006	14	0070N	0030W	020	SE
AMC374511	CAROLYN D	YAVAPAI	A PLACER CLAIM	2008	10/10/2006	14	0130N	0030W	029	NE
AMC374512	COLE RYAN	YAVAPAI	A PLACER CLAIM	2008	10/07/2006	14	0122N	0010W	024	NW
AMC374513	SQUAW MAN #2	YAVAPAI	A PLACER CLAIM	2008	10/07/2006	14	0122N	0010W	024	NW
		YAVAPAI	A PLACER CLAIM	2008	10/07/2006	14	0130N	0010W	035	SE
		YAVAPAI	A PLACER CLAIM	2008	10/07/2006	14	0130N	0010W	036	SW
AMC374726	ROSLYN'S ROOST	MARICOPA	A LODE CLAIM	2008	10/18/2006	14	0070N	0030W	017	SE

SEP 26 2007

AK

Message:

202 ROWS RETRIEVED

CBS Export Results Report

Include Resolved Records

Record Status

Search Criteria Responsible Ar

- Error Records (E/M/I)
- Accepted Records (A/W)
- "On Hold" Records (H)
- All Records (for s/n or receipt nr)
- Exported, No Results From CBS
- New (not yet exported)

Enter export Date (mm/dd/yyyy) ALL

User (U,X)

Serial Number match (optional)

Programme

Receipt Nr (optional) 1554880

All (U,P,X)

Export Nr (exclusive)

LR2000 User (defaults to login) ALL

Query

Reset

User

	Resend?	Export Nr	A/D	Serial Nr	Mult	Code	\$ Amount	Remarks	Receipt Nr	LR2000 User	#Msg	R
1	<input type="checkbox"/>	1498546	A	AMC36282		582	125.00	2008	1554880	P5BROWN	1	<input type="checkbox"/>

When recorded mail to:
 Roadrunner Prospectors Club
 P. O. Box 56804
 Phoenix, AZ 85079

MAINTENANCE FEE PAYMENT IN LIEU OF ASSESSMENT WORK FOR THE UPCOMING
 ASSESSMENT YEAR BEGINNING SEPTEMBER 1, 2007.

AMC #	Claim Name	County	Cty Record Data	Twncshp	Range	Section
36282	Bedrock #1	Gila	340 453-454	1N	13E	11
36283	Bedrock #2	Gila	598 690-691	1N	13E	11
127666	Diamond #1	Gila	598 692-693	1N	13E	14
127667	Diamond #2	Gila	598 690-691	1N	13E	14
127668	Diamond #3	Gila	598 694-695	1N	13E	11
127669	Diamond #4	Gila	529 222-223	1N	13E	2
211542	The Gamble	Gila	601 997-998	1N	13E	11

ENTERED INTO COMPUTER
 SEP 20 2007 PB + VERIFIED

RECEIVED
 B.L.M. AZ STATE OFFICE
 2007 AUG 28 A 11: 02
 PHOENIX, AZ

STATE OF ARIZONA }
 COUNTY OF MARICOPA } ss.

This instrument was acknowledged before me this 28 day of
Aug, 20 07, by Jack Engstrom
 in witness whereof I herewith set my hand and official seal.
Sharrell Price, NOTARY PUBLIC.
6.14.2010 Expires

The name and address of the owner of the Claims for which this is prepared is:
 Roadrunners Prospectors Club Inc.
 P. O. Box 56804
 Phoenix, AZ 85079

Signature: Jack Engstrom (agent) Date: 8/28/07
 1 OF 1



When recorded mail to:
 Roadrunner Prospectors Club
 P. O. Box 56804
 Phoenix, AZ 85079

MAINTENANCE FEE PAYMENT IN LIEU OF ASSESSMENT WORK FOR THE UPCOMING
 ASSESSMENT YEAR BEGINNING SEPTEMBER 1, 2007.

AMC #	Claim Name	County	Cnty Record Data	Twncshp	Range	Section
38911	Diablo Placer	LaPaz	1089 958-959	4N	20W	24 & 25
259813	D6 Placer	LaPaz	86 4195	4N	20W	26
259814	Eastside Placer	LaPaz	86 4196	4N	20W	23
292017	C-6 Placer	LaPaz	86 6719	4N	20W	23
292924	CD7 Placer	LaPaz	86 6943	4N	20W	14,15,23

ENTERED INTO COMPUTER

SEP 20 2007 PB

RECEIVED
 B.L.M. AZ STATE OFFICE
 2007 AUG 28 A 11: 02
 PHOENIX, AZ

STATE OF ARIZONA } ss.
 COUNTY OF MARICOPA }

This instrument was acknowledged before me this 28 day of Aug, 2007, by Jack Engreen in witness whereof I herewith set my hand and official seal.
Sharrell Price, NOTARY PUBLIC.
10-14-2010 Expires

The name and address of the owner of the Claims for which this is prepared is:
 Roadrunners Prospectors Club Inc.
 P. O. Box 56804
 Phoenix, AZ 85079

Signature [Handwritten Signature] (agent) Date: 8/28/07



1 OF 1

When recorded mail to:
 Roadrunner Prospectors Club
 P. O. Box 56804
 Phoenix, AZ 85079

MAINTENANCE FEE PAYMENT IN LIEU OF ASSESSMENT WORK FOR THE UPCOMING
 ASSESSMENT YEAR BEGINNING SEPTEMBER 1, 2007.

AMC #	Claim Name	County	Cty Recording Data	Twncshp	Range	Section
347608	Johnnie Lee	Pima	10610 574	19 S	16E	28
347609	Tom's Place	Pima	10610 578	19 S	16E	28

ENTERED INTO COMPUTER
 SEP 20 2007 RB

RECEIVED
 B.L.M. AZ STATE OFFICE
 2007 AUG 28 A 11: 03
 PHOENIX, AZ

STATE OF ARIZONA }
 COUNTY OF MARICOPA } ss.

This instrument was acknowledged before me this 28 day of Aug, 2007, by John Englund in witness whereof I herewith set my hand and official seal.
Sharrell Price NOTARY PUBLIC.
6-14-2010 Expires

The name and address of the owner of the Claims for which this is prepared is:
 Roadrunners Prospectors Club Inc.
 P. O. Box 56804
 Phoenix, AZ 85079

Signature: John Englund (agent) Date: 8/28/07
 1 of 1



When recorded mail to:
 Roadrunner Prospectors Club
 P. O. Box 56804
 Phoenix, AZ 85079

MAINTENANCE FEE PAYMENT IN LIEU OF ASSESSMENT WORK FOR THE UPCOMING
 ASSESSMENT YEAR BEGINNING SEPTEMBER 1, 2007.

AMC #	Claim Name	County	Cnty Rec. Data	Twncshp	Range	Section
326754	Keystone #1	Pinal	1922 836	5S	15E	4
326757	Keystone #4	Pinal	1922 842	5S	15E	4
326758	Keystone #5	Pinal	1922 844	5S	15E	4
326760	Keystone #7	Pinal	1922 848	5S	15E	4
326761	Keystone #8	Pinal	1922 850	5S	15E	4
326762	Keystone #9	Pinal	1922 852	5S	15E	4
326764	Keystone #11	Pinal	1922 856	5S	15E	4
326765	Keystone #12	Pinal	1922 858	5S	15E	4

ENTERED INTO COMPUTER
 SEP 20 2007 *JB*

RECEIVED
 B.L.M. AZ STATE OFFICE
 2007 AUG 28 A 11: 03
 PHOENIX, AZ

STATE OF ARIZONA }
 COUNTY OF MARICOPA } ss.

This instrument was acknowledged before me this 28 day of Aug, 2007, by Joel Endorche in witness whereof I herewith set my hand and official seal.
Sharrell Price NOTARY PUBLIC.
6-14-2010 Expires

The name and address of the owner of the Claims for which this is prepared is:
 Roadrunners Prospectors Club Inc.
 P. O. Box 56804
 Phoenix, AZ 85079

Signature: *Joel Endorche* (agent) Date: 8/28/07

1 OF 1



When recorded mail to:
 Roadrunner Prospectors Club
 P. O. Box 56804
 Phoenix, AZ 85079

RECEIVED
 B.L.M. AZ STATE OFFICE
 2001 AUG 28 A 11:03
 PHOENIX, AZ

MAINTENANCE FEE PAYMENT IN LIEU OF ASSESSMENT WORK FOR THE U.S. COMMUNITY
 ASSESSMENT YEAR BEGINNING SEPTEMBER 1, 2007.

AMC #	Claim Name	County	Cty Record Data	Twnshp	Range	Section
126406	Randy B.	Maricopa	15049 221-222	7N	3W	30
247112	Sando	Maricopa	85 0559653	7N	3W	28
291104	Cass #2	Maricopa	92 0366284	7N	3W	29
308433	Ocotillo #1	Maricopa	90 0506459	7N	3W	17 & 20
308434	Ocotillo #2	Maricopa	90 0506460	7N	3W	17 & 18
326311	Carrie #1	Maricopa	93 0174157	7N	3W	31
326312	Carrie #2	Maricopa	93 0174158	7N	3W	31
326313	Carrie #3	Maricopa	93 0174160	7N	3W	30
326314	Carrie #4	Maricopa	93 0174159	7N	3W	30
326315	Pennyweight #1	Maricopa	93 0174148	7N	3W	29
326316	Pennyweight #2	Maricopa	93 0174156	7N	3W	29
326319	Pat	Maricopa	93 0174152	7N	3W	31
326322	Double R	Maricopa	93 0174149	6N	4W	12
326323	Jake #1	Maricopa	93 0174147	7N	3W	29
326324	Jake #2	Maricopa	93 0174146	7N	3W	29
326325	Jake #3	Maricopa	93 0174145	7N	3W	29
326326	Ocotillo #3	Maricopa	93 0174155	7N	3W	17
326327	Pilgram #1	Maricopa	93 0174153	7N	3W	31
326772	Range Bull # 1	Maricopa	93 0363063	7N	3W	21
327930	Red Bird # 7	Maricopa	93 0897433	7N	3W	17
327931	Red Bird # 8	Maricopa	93 0897432	7N	3W	20
328302	Red Bird # 9	Maricopa	93 0897431	7N	3W	17
328303	Red Bird # 10	Maricopa	93 0819961	7N	3W	17
328698	Cass #4	Maricopa	93 0885578	7N	3W	29
328699	Cass #5	Maricopa	93 0885577	7N	3W	29
328700	Cass #6	Maricopa	93 0885576	7N	3W	29
328701	Cass #7	Maricopa	93 0885575	7N	3W	29
328702	Cass #8	Maricopa	93 0885574	7N	3W	29
329013	Jake #4	Maricopa	94 0021775	7N	3W	29

ENTERED INTO COMPUTER

SEP 20 2007 RB

The name and address of the owner of the Claims for which this is prepared is:
 Roadrunners Prospectors Club Inc.
 P. O. Box 56804
 Phoenix, AZ 85079

STATE OF ARIZONA }
 COUNTY OF MARICOPA } ss.

This instrument was acknowledged before me this 28 day
Aug, 2007, by Jake England
 in witness whereof I herewith set my hand and official seal
Sharrell Price NOTARY PUBLIC
08-14-2010 Expi

Signature: Jake England (agent) Date: 8/28/07
 1 of 2



When recorded mail to:
 Roadrunner Prospectors Club
 P. O. Box 56804
 Phoenix, AZ 85079

RECEIVED
 B.L.M. AZ STATE OFFICE
 2007 AUG 28 A 11:03
 PHOENIX, AZ

MAINTENANCE FEE PAYMENT IN LIEU OF ASSESSMENT WORK FOR THE UPCOMING
 ASSESSMENT YEAR BEGINNING SEPTEMBER 1, 2007.

AMC #	Claim Name	County	Cty Record Data	Twنشp	Range	Section
329020	RR #1	Maricopa	94 0021782	6N	4W	1
329021	RR #2	Maricopa	94 0021783	6N	4W	1
329022	RR #3	Maricopa	94 0021784	6N	4W	1
329023	RR #4	Maricopa	94 0021785	6N	4W	1
329800	Gypsy Moth 1	Maricopa	94 0218517	7N	3W	21
329801	Gypsy Moth 2	Maricopa	94 0218518	7N	3W	21
331233	Red Basin #1	Maricopa	94 0383049	6N	6W	26
333426	La Siesta #1	Maricopa	94 0185054	7N	3W	30
333427	La Siesta #3	Maricopa	94 0185054	7N	3W	30
338207	Seven Grand	Maricopa	98 0139764	7N	4W	25
339964	RR #5	Maricopa	96 0488373	6N	4W	1
339965	RR #6	Maricopa	96 0488374	6N	4W	1
350275	Gold Bug	Maricopa	98 0535738	6N	6W	26
350276	Gold Master	Maricopa	98 0535739	6N	6W	26
350277	Lobo	Maricopa	98 0535741	6N	6W	26
350278	Mine Lab	Maricopa	98 0535740	6N	6W	26
350279	Webster Mine	Maricopa	98 0535742	6N	6W	26
350280	Whistler	Maricopa	98 0535743	6N	6W	26
350281	Wickenburg	Maricopa	98 0535744	6N	6W	26
364688	RR #7	Maricopa	2005 0477984	6N	4W	1
364689	RR #8	Maricopa	2005 0477985	6N	4W	1
374274	Lori's Place	Maricopa	2006 1491113	7N	3W	20
374275	Charles' Dream	Maricopa	2006 1491112	7N	3W	20
374726	Roslyn's Roost	Maricopa	2006 1445012	7N	3W	17

ENTERED INTO COMPUTER

SEP 20 2007 *pb*

STATE OF ARIZONA } ss.
 COUNTY OF MARICOPA }

This instrument was acknowledged before me this 18 day of Aug, 2007, by Jack Engbrecht in witness whereof I herewith set my hand and official seal.
Sharrell Price NOTARY PUBLIC.
 Expires 6-14-2010

The name and address of the owner of the Claims for which this is prepared is:
 Roadrunners Prospectors Club Inc.
 P. O. Box 56804
 Phoenix, AZ 85079

Signature: *Jack Engbrecht* (agent) Date: 8/28/07
2 OF 2



When recorded mail to:
 Roadrunner Prospectors Club
 P. O. Box 56804
 Phoenix, AZ 85079

RECEIVED
 B.L.M. AZ STATE OFFICE
 2007 AUG 28 A 11:03
 PHOENIX, AZ

MAINTENANCE FEE PAYMENT IN LIEU OF ASSESSMENT WORK FOR THE UPCOMING
 ASSESSMENT YEAR BEGINNING SEPTEMBER 1, 2007.

AMC #	CLAIM NAME	COUNTY	CNTY RECORD DATA	TWNSHIP	RANGE	SECTION
11413	Wednesday Hope #4	Yavapai	1015 726	9.5N 10N	2E 2E	20, 32
48976	Aquarius #1	Yavapai	0801 192	10N	2E	7
48977	Aquarius #3	Yavapai	0801 194	10N	2E	7, 18
62606	Aquarius #2	Yavapai	1001 437	10N	2E	7
64830	Cat Claw	Yavapai	0912 239	9N	4W	6
74734	Sharon Lee #1	Yavapai	0912 397	11N	1E	35, 36
74735	Sharon Lee #2	Yavapai	0912 398	11N	1E	35
74736	Sharon Lee #3	Yavapai	0912 399	10N	1E	2
74737	Sharon Lee #4	Yavapai	0912 400	10N	1E	1, 2
76951	Merciful Heavens #2	Yavapai	0956 72	12N 11N	1W 1W	33, 4
82213	Bean Bag #1	Yavapai	0965 338	12N	1W	28
89414	Bean Bag #2	Yavapai	1249 413	12N	1W	28
89420	Wolf 1	Yavapai	0961 673	11.5N	1E	31
89421	Wolf 2	Yavapai	0961 674	11.5N	1E	31
89422	Wolf 3	Yavapai	0961 675	11.5N	1E	31
89423	Wolf 4	Yavapai	0961 676	11.5N	1E	31
92803	Goodwin #1	Yavapai	1058 779	12N	1W	28, 33
95198	Gold Palace I	Yavapai	1256 447-448	12N	1W	19
95199	Gold Palace II	Yavapai	1256 450-451	12N	1W	19
95200	Gold Palace III	Yavapai	1256 453-454	12N	1W	19
95201	Gold Palace IV	Yavapai	1256 456-457	12N	1W	19
95202	Gold Palace V	Yavapai	1256 459-460	12N	1W	19
95203	More Than Lot Of Rock	Yavapai	1256 462-463	12N	1W	19
95204	Lots Of Rock	Yavapai	1256 465-466	12N	1W	19
358378	Hidden Treasure	Yavapai	3633816 4076 796	12N	2W	25, 30, 36
358377	Lucky Strike #1	Yavapai	3633815 4076 795	9N	2E	4
358379	Aquarious Ext. West #1	Yavapai	3633817 4076 797	10N	2E	18
358380	Aquarious Ext. West #2	Yavapai	3633818 4076 798	10N	2E	18
358381	Aquarious Ext. West #3	Yavapai	3633819 4076 799	10N	2E	18
358382	Aquarious Ext. West #4	Yavapai	3633820 4076 800	10N	2E	18

ENTERED INTO COMPUTER
 SEP 20 2007 RB

STATE OF ARIZONA } ss.
 COUNTY OF MARICOPA }

This Instrument was acknowledged before me this 18 day of Aug, 2007, by Jack Englbrecht in witness whereof I herewith set my hand and official seal.
Sharrell Price NOTARY PUBLIC.
 Expires 6-14-2010

The name and address of the owner of the Claims for which this is prepared is:
 Roadrunners Prospectors Club Inc.
 P. O. Box 56804
 Phoenix, AZ 85079

Signature: Jack Englbrecht (agent) Date: 8/28/07
 1 of 4



When recorded mail to:
 Roadrunner Prospectors Club
 P. O. Box 56804
 Phoenix, AZ 85079

RECEIVED
 B.L.M. AZ STATE OFFICE
 2007 AUG 28 A 11:00
 PHOENIX, AZ

MAINTENANCE FEE PAYMENT IN LIEU OF ASSESSMENT WORK FOR THE UPCOMING
 ASSESSMENT YEAR BEGINNING SEPTEMBER 1, 2007.

AMC #	CLAIM NAME	COUNTY	CNTY RECORD DATA	TWNSHIP	RANGE	SECTION
95205	Gold Palace VIII	Yavapai	1256 468-469	12N	1W	30
96051	JDR 1	Yavapai	1267 825-826	12.5N	2W	21
96052	JDR 2	Yavapai	1267 827-828	12.5N	2W	21
96053	JDR 3	Yavapai	1267 829-830	12.5 13N	2W 2W	21, 33
102389	Mandella 2 & 3	Yavapai	1293 289-290	10N	2E	30
112605	Laura Kay #1	Yavapai	1331 563-565	10N	1E	12, 13
112606	Janet Lynn #2	Yavapai	1331 561	10N	1E	12, 13
126535	Mandella 7	Yavapai	1437 985	10N	2E	30
126536	Mandella 8	Yavapai	1371 339-340	10N	2E	30
126537	Mandella 9	Yavapai	1371 341-342	10N	2E	30
126538	Mandella 10	Yavapai	1371 343-344	10N	2E	31
129334	Mandella 12	Yavapai	1376 706-708	10N	2E	30
130489	Protecto #2	Yavapai	1381 826-827	12N	1W	33
142356	Donkey Mine #4	Yavapai	1422 292-293	12N	1W	33
157621	Mandella 14	Yavapai	1436 981-982	10N	2E	30
170911	Wednesday Hope #1	Yavapai	1467 691	10N	2E	31
174224	Big Rock #1	Yavapai	1469 76-77	12N	1W	12, 11
174225	Big Rock #2	Yavapai	1469 78-79	12N	1W	10
191670	Roadrunner #1	Yavapai	1514 754-755	12.5N	1W	25
191671	Roadrunner #2	Yavapai	1514 756-757	12.5N	1W	25
196365	Turkey Buzzard #1	Yavapai	1529 712	11N	3E	30
235841	Betty 4	Yavapai	1713 778	12N	1W	14
235842	Betty 5	Yavapai	1713 780	12N	1W	14
236096	Gary's Place #1A	Yavapai	1714 194	12N	1W	14
244561	Gold Dust #2	Yavapai	1781 512	11N	3E	30
254410	JackAss	Yavapai	20570	11N	1E	34, 35
254411	Hinny	Yavapai	20571	11N	1E	34
254412	Jenny	Yavapai	20569	11N	1E	34
258455	Turkey Buzzard Ext.	Yavapai	1838 870	11N	3E	30
356553	Au Sum 1	Yavapai	B 4511 P 771	10N	2E	28,29,32,33
374511	Carolyn D	Yavapai	B 4444 P 69	13N	3W	29
374512	Cole Ryan	Yavapai	B 4452 P 916	12.5N	1W	24
374513	Caitlin Lisa	Yavapai	B 4452 P 917	11N ss.		23,24,35,36

ENTERED INTO COMPUTER

SEP 20 2007 08

The name and address of the owner of the Claims for which this is prepared is:
 Roadrunners Prospectors Club Inc.
 P. O. Box 56804
 Phoenix, AZ 85079

This instrument was acknowledged before me this 28 day of Aug, 2007, by Jack Ensbrecht in witness whereof I herewith set my hand and official seal.
Sharrell Price NOTARY PUBLIC.
 Expires 6-14-10

Signature: Jack Ensbrecht (agent) Date: 8/28/07

2 OF 4



When recorded mail to:
 Roadrunner Prospectors Club
 P. O. Box 56804
 Phoenix, AZ 85079

RECEIVED
 B.L.M. AZ STATE OFFICE
 2007 AUG 28 11:03
 PHOENIX, AZ

MAINTENANCE FEE PAYMENT IN LIEU OF ASSESSMENT WORK FOR THE UPCOMING
 ASSESSMENT YEAR BEGINNING SEPTEMBER 1, 2007.

AMC #	CLAIM NAME	COUNTY	CNTY RECORD DATA	TWNSHIP	RANGE	SECTION
258456	Turkey Buzzard #2	Yavapai	1838 872	11N	3E	30
258457	Turkey Buzzard #3	Yavapai	1838 874	11N	3E	30
258458	Turkey Buzzard #4	Yavapai	1838 876	11N	3E	30
300332	Wolf 5	Yavapai	2208 526-527	11.5N	1E	31
300333	Wolf 6	Yavapai	2208 524-525	11N	1E	6
313839	RR Humbug #1	Yavapai	2352 464	8N	1E	31
313840	RR Humbug #2	Yavapai	2352 401	8N	1E	31
314304	Oro De Valenzuela	Yavapai	3436 378-002	11N	1E	14
314631	RR Humbug #3	Yavapai	2360 845	8N	1E	29, 30, 31
316493	Aquarius Extension	Yavapai	2402 767	10N	2E	18
321061	Lefty #2	Yavapai	2479 560-561	8N	1E	30
328593	CeeDee #2	Yavapai	2742 961	8N	1W	5
328594	CeeDee #3	Yavapai	2742 963	8N	1W	5
328595	CeeDee #4	Yavapai	2742 965	8N	1W	5
328597	CeeDee #7	Yavapai	2742 969	8N	1W	4
328598	CeeDee #8	Yavapai	2742 971	8N	1W	4
328605	Burro #1	Yavapai	2742 988-989	12N	1W	33
328606	Burro #2	Yavapai	2742 986-978	11N	1W	4
328703	CeeDee #1	Yavapai	2746 703	8N	1W	5
328704	CeeDee #5	Yavapai	2746 705	8N	1W	5
328705	Genes Dream	Yavapai	2746 707-708	9.5N	2E	20, 21
329318	Mercer's Place	Yavapai	2777 216	11N	1W	4
329388	Bad Luck	Yavapai	2780 912-913	12N	1W	14, 23
329389	No Luck	Yavapai	2780 914-915	12N	1W	23
329390	Good Luck	Yavapai	2780 916-917	12N	1W	23, 24
329391	Great Luck	Yavapai	2780 918-919	12N	1W	24
329392	Clinton	Yavapai	2780 920-921	12N 12N	1W 2W	30, 25
329393	Clyde	Yavapai	2780 922-923	12N 12N	1W 2W	30, 25
329394	Bonny	Yavapai	2780 924-925	2N	1W	30
368415	Jack's Hideaway	Yavapai	4308 863	13N	3W	29
371350	Wilgers Wish	Yavapai	4372 442	13N	3W	32
371803	Saddle Tramps	Yavapai	4390 622	13N	3W	29

ENTERED INTO COMPUTER

SEP 20 2007
 PB

STATE OF ARIZONA } ss.
 COUNTY OF MARICOPA }

The name and address of the owner of the Claims for which this is prepared is:
 Roadrunners Prospectors Club Inc.
 P. O. Box 56804
 Phoenix, AZ 85079

This instrument was acknowledged before me this 28th day
 of August, 2007, by Jack Engler
 in witness whereof I herewith set my hand and official seal
 Sharrell Price, NOTARY PUBLIC
 Exp. 1-14-2010

Signature: [Handwritten Signature] (agent) Date: 8/28/07



When recorded mail to:
 Roadrunner Prospectors Club
 P. O. Box 56804
 Phoenix, AZ 85079

RECEIVED
 B.L.M. AZ STATE OFFICE
 2007 AUG 28 A 11:03
 PHOENIX, AZ

MAINTENANCE FEE PAYMENT IN LIEU OF ASSESSMENT WORK FOR THE UPCOMING
 ASSESSMENT YEAR BEGINNING SEPTEMBER 1, 2007.

AMC #	CLAIM NAME	COUNTY	CNTY RECORD DATA	TWNSHIP	RANGE	SECTION
344338	Ambush Canyon	Yavapai	3353 481-482	7N	2W	10
344340	Hold-up Creek	Yavapai	3353 485-486	7N	2W	10
344342	Kathi's Place	Yavapai	3353 489-490	7N	2W	11
344343	Tres Creeks	Yavapai	3353 491-492	7N	2W	10
355930	Leave No Holes #1	Yavapai	3892 472	9N	5W	12
355931	Leave No Holes #2	Yavapai	3892 471	9N	5W	12
355932	Leave No Holes #3	Yavapai	3892 470	9N	5W	13
355933	Leave No Holes #4	Yavapai	3892 469	9N	5W	13
356703	Bitter Creek Flats	Yavapai	3353 473-474	7N	2W	11
356382	Ducbill #1	Yavapai	27429 1402 63-64	12N	1W	17
356383	Ducbill #2	Yavapai	27430 1402 65	12N	1W	17
313473	Patriot #1	Yavapai	2347 704-705	11N	1W	4
313474	Patriot #2	Yavapai	2347 706-707	11N	1W	3, 4
313475	Patriot #3	Yavapai	2347 708-709	11N	1W	3
313476	Patriot #4	Yavapai	2347 710-711	11N	1W	3
313477	Patriot #5	Yavapai	2347 712-713	11N	1W	3
357837	Karen Lynn	Yavapai	4039 541-542	9N	4W	6
350905	King Duck II	Yavapai	3620 58-59	10N 9N	4W 4W	31, 6
350906	Little Terry	Yavapai	3620 63-64	9N	4W	6
350907	Devils Nest AU 9	Yavapai	3620 60-61	9N	4W	6
350910	Devils Nest AU 12	Yavapai	3620 62-63	9N	4W	6
371802	Happy Times	Yavapai	4390 621	13N	3W	29, 32
331455	Chris #1	Yavapai	2919 631	12N	2W	36
364340	Mary Francis	Yavapai	3824744 4236 718	13N	1E	29
364821	Ray's Right Place	Yavapai	3837647 4247 553	12N	1W	24
365711	Diggems Paradise	Yavapai	3864391 4269 775	12.5N	1W	26, 27
366267	Cobis Gold	Yavapai	4281 505	11.5N	1E	19
366271	Tegans Bank	Yavapai	4281 504	11.5N	1E	30
366269	Rough Road	Yavapai	4281 503	11.5N	1E	30
328705	Holly Marie	Yavapai	3769442 4190 312	9.5N	2E	20, 21
366268	Renees Best Chance	Yavapai	4281 507	13N	3W	32
366270	Stuck Duck	Yavapai	4281 506	13N	3W	32

Incorrect Number listed ->

STATE OF ARIZONA
 COUNTY OF MARICOPA

ENTERED INTO COMPUTER *Should be (Holly Marie) AMC 302558*

SEP 20 2007

The name and address of the owner of the Claims for which this is prepared is:
 Roadrunners Prospectors Club Inc.
 P. O. Box 56804
 Phoenix, AZ 85079

This instrument was acknowledged before me this 28 day of Aug, 2007, by Yvonne Chabreck
 in witness whereof I herewith set my hand and official seal:
Sharrell Price NOTARY PUBLIC.
 6-14-2010 Expires

Signature: [Handwritten Signature] (agent) Date: 8/28/07
 4 of 4



United States Department of the Interior
 Bureau of Land Management
 BUSINESS & SUPPORT SVCS DIV
 ONE N CENTRAL AVE SUITE 800
 PHOENIX, AZ 85004 -4427
 Phone: (602) 417-9200

Receipt

No: 1554880

Transaction #: 1606472		ENTERED INTO COMPUTER
Date of Transaction: 08/28/2007		
CUSTOMER:	ROADRUNNER PROSP BOX 56804 PHOENIX, AZ 85079	SEP 20 2007 <i>PB</i> 6 VERIFIED <i>2</i>

LINE #	QTY	DESCRIPTION	REMARKS	UNIT PRICE	TOTAL
1	1.00	LOCATABLE MINERALS / MINING CLAIMS-NOT NEW-UNADJUD, ONE AUTH NO. ONLY / MINING CLAIM MONEY RECEIVED (455) CASES: AMC36282/\$25250.00	MAINT 2008 (202)	- n/a -	25250.00
TOTAL:					\$25,250.00

PAYMENT INFORMATION			
1	AMOUNT:	\$25,250.00	POSTMARKED: N/A
	TYPE:	CHECK	RECEIVED: 08/28/2007
	CHECK NO:	6385	
	NAME:	ROADRUNNER PROSP BOX 56804 PHOENIX AZ 85079	

REMARKS

This receipt was generated by the automated BLM Collections and Billing System and is a paper representation of a portion of the official electronic record contained therein.

*claimant listed the Holly Marie claim wrong. They put AMC 328705 (Gene's Dream).
 It should actually be AMC 362558. I entered the 582 code for this claim
 SEP 26 2007 *PB**

Lead Case Files for:

Receipt No. - 1343013

Claimant: Roadrunner Prospectors Mining Club

AMC 11413
AMC 48976
AMC 74734
AMC 89414
AMC 96051
AMC 126534
AMC 142355
AMC 174224
AMC 126405
AMC 236096
AMC 254410
AMC 211542
AMC 292017
AMC 313836
AMC 316493
AMC 328689
AMC 368415
AMC 344338
AMC 356380
AMC 350903
AMC 364340
AMC 347608
AMC 350275
AMC 333426
AMC 329013
AMC 327930
AMC 308433

AMC 36282
AMC 62606
AMC 76950
AMC 92803
AMC 102389
AMC 129334
AMC 157621
AMC 191670
AMC 127666
AMC 244561
AMC 247112
AMC 259812
AMC 358377
AMC 314304
AMC 321061
AMC 329318
AMC 371350
AMC 355930
AMC 313473
AMC 371802
AMC 364820
AMC 326754
AMC 339964
AMC 331232
AMC 328689
AMC 326772
AMC 366267

AMC 38911
AMC 64830
AMC 82212
AMC 95198
AMC 112605
AMC 130488
AMC 170911
AMC 196365
AMC 235841
AMC 258455
AMC 291104
AMC 292924
AMC 300332
AMC 314626
AMC 328593
AMC 329388
AMC 371802
AMC 356703
AMC 357837
AMC 331455
AMC 362558
AMC 364688
AMC 338207
AMC 329800
AMC 328302
AMC 326311
AMC 365711

RE 8/28/06

ENTERED IN COMPUTER

United States Department of the Interior
Bureau of Land Management
 BUSINESS & SUPPORT SVCS DIV
 ONE N CENTRAL AVE
 PHOENIX, AZ 85004 -2203
 Phone: (602) 417-9200

Receipt

No: 1343013

Transaction #: 1388248	
Date of Transaction: 08/24/2006	
CUSTOMER:	ROADRUNNER PROSPECTORS CLUB INC BOX 56804 PHOENIX,AZ 85079

LINE #	QTY	DESCRIPTION	REMARKS	UNIT PRICE	TOTAL
1	1.00	LOCATABLE MINERALS / MINING CLAIMS-NOT NEW-UNADJUD.ONE AUTH NO. ONLY / MINING CLAIM MONEY RECEIVED (455) CASES: AMC11413/\$24500.00	MAINT 2007/196	- n/a -	24500.00
TOTAL:					\$24,500.00

PAYMENT INFORMATION					
1	AMOUNT:	\$24,500.00	POSTMARKED:	N/A	
	TYPE:	CHECK	RECEIVED:	08/24/2006	
	CHECK NO:	6060			
	NAME:	ROADRUNNER PROSPECTORS CLUB INC BOX 56804 PHOENIX AZ 85079			

REMARKS

This receipt was generated by the automated BLM Collections and Billing System and is a paper representation of a portion of the official electronic record contained therein.

RE 8/28/06
 ENTERED BY: [illegible]

When recorded mail to:
 Roadrunner Prospectors Club
 P. O. Box 56804
 Phoenix, AZ 85079

RECEIVED
 B.L.M. AZ STATE OFFICE
 2006 AUG 24 PM 1:13
 PHOENIX, ARIZONA

MAINTENANCE FEE PAYMENT IN LIEU OF ASSESSMENT WORK FOR THE UPCOMING
 ASSESSMENT YEAR BEGINNING SEPTEMBER 1, 2006.

AMC #	CLAIM NAME	COUNTY	CNTY RECORD DATA	TWNSHIP	RANGE	SECTION
11413	Wednesday Hope #4	Yavapai	1015 726	9.5N 10N	2E 2E	20, 32
48976	Aquarius #1	Yavapai	0801 192	10N	2E	7
48977	Aquarius #3	Yavapai	0801 194	10N	2E	7, 18
62606	Aquarius #2	Yavapai	1001 437	10N	2E	7
64830	Cat Claw	Yavapai	0912 239	9N	4W	6
74734	Sharon Lee #1	Yavapai	0912 397	11N	1E	35, 36
74735	Sharon Lee #2	Yavapai	0912 398	11N	1E	35
74736	Sharon Lee #3	Yavapai	0912 399	10N	1E	2
74737	Sharon Lee #4	Yavapai	0912 400	10N	1E	1, 2
76951	Merciful Heavens #2	Yavapai	0956 72	12N 11N	1W 1W	33, 4
82213	Bean Bag #1	Yavapai	0965 338	12N	1W	28
89414	Bean Bag #2	Yavapai	1249 413	12N	1W	28
89420	Wolf 1	Yavapai	0961 673	11.5N	1E	31
89421	Wolf 2	Yavapai	0961 674	11.5N	1E	31
89422	Wolf 3	Yavapai	0961 675	11.5N	1E	31
89423	Wolf 4	Yavapai	0961 676	11.5N	1E	31
92803	Goodwin #1	Yavapai	1058 779	12N	1W	28, 33
95198	Gold Palace I	Yavapai	1256 447-448	12N	1W	19
95199	Gold Palace II	Yavapai	1256 450-451	12N	1W	19
95200	Gold Palace III	Yavapai	1256 453-454	12N	1W	19
95201	Gold Palace IV	Yavapai	1256 456-457	12N	1W	19
95202	Gold Palace V	Yavapai	1256 459-460	12N	1W	19
95203	More Than Lot Of Rock	Yavapai	1256 462-463	12N	1W	19
95204	Lots Of Rock	Yavapai	1256 465-466	12N	1W	19
358378	Hidden Treasure	Yavapai	3633816 4076 796	12N	2W	25, 30, 36
358377	Lucky Strike #1	Yavapai	3633815 4076 795	9N	2E	4
358379	Aquarius Ext. West #1	Yavapai	3633817 4076 797	10N	2E	18
358380	Aquarius Ext. West #2	Yavapai	3633818 4076 798	10N	2E	18
358381	Aquarius Ext. West #3	Yavapai	3633819 4076 799	10N	2E	18
358382	Aquarius Ext. West #4	Yavapai	3633820 4076 800	10N	2E	18

STATE OF ARIZONA }
 COUNTY OF MARICOPA } 88.


This Instrument was acknowledged before me this 24th day of August, 2006, by Jack Carl Engbrecht in witness whereof I herewith set my hand and official seal.
Kimberly Goodnature NOTARY PUBLIC,
 April 9, 2008 Expires

The name and address of the owner of the Claims for which this is prepared is:
 Roadrunners Prospectors Club Inc.
 P. O. Box 56804
 Phoenix, AZ 85079

Signature: [Handwritten Signature] (agent)

Date: 8/24/06

#1343013



When recorded mail to:
 Roadrunner Prospectors Club
 P. O. Box 56804
 Phoenix, AZ 85079

RECEIVED
 B.L.M. AZ STATE OFFICE
 2006 AUG 24 1:13
 PHOENIX, ARIZONA

MAINTENANCE FEE PAYMENT IN LIEU OF ASSESSMENT WORK FOR THE UPCOMING
 ASSESSMENT YEAR BEGINNING SEPTEMBER 1, 2006.


AMC #	CLAIM NAME	COUNTY	CNTY RECORD DATA	TWNSHIP	RANGE	SECTION
95205	Gold Palace VIII	Yavapai	1256 468-469	12N	1W	30
96051	JDR 1	Yavapai	1267 825-826	12.5N	2W	21
96052	JDR 2	Yavapai	1267 827-828	12.5N	2W	21
96053	JDR 3	Yavapai	1267 829-830	12.5 13N	2W 2W	21, 33
102389	Mandella 2 & 3	Yavapai	1293 289-290	10N	2E	30
112605	Laura Kay #1	Yavapai	1331 563-565	10N	1E	12, 13
112606	Janet Lynn #2	Yavapai	1331 561	10N	1E	12, 13
126534	Mandella 6	Yavapai	1371 335-336	10N	2E	31
126535	Mandella 7	Yavapai	1437 985	10N	2E	30
126536	Mandella 8	Yavapai	1371 339-340	10N	2E	30
126537	Mandella 9	Yavapai	1371 341-342	10N	2E	30
126538	Mandella 10	Yavapai	1371 343-344	10N	2E	31
129334	Mandella 12	Yavapai	1376 706-708	10N	2E	30
130489	Protecto #2	Yavapai	1381 826-827	12N	1W	33
142356	Donkey Mine #4	Yavapai	1422 292-293	12N	1W	33
157621	Mandella 14	Yavapai	1436 981-982	10N	2E	30
170911	Wednesday Hope #1	Yavapai	1467 691	10N	2E	31
174224	Big Rock #1	Yavapai	1469 76-77	12N	1W	12, 11
174225	Big Rock #2	Yavapai	1469 78-79	12N	1W	10
191670	Roadrunner #1	Yavapai	1514 754-755	12.5N	1W	25
191671	Roadrunner #2	Yavapai	1514 756-757	12.5N	1W	25
196365	Turkey Buzzard #1	Yavapai	1529 712	11N	3E	30
235841	Betty 4	Yavapai	1713 778	12N	1W	14
235842	Betty 5	Yavapai	1713 780	12N	1W	14
236096	Gary's Place #1A	Yavapai	1714 194	12N	1W	14
244561	Gold Dust #2	Yavapai	1781 512	11N	3E	30
254410	JackAss	Yavapai	20570	11N	1E	34, 35
254411	Hinny	Yavapai	20571	11N	1E	34
254412	Jenny	Yavapai	20569	11N	1E	34
258455	Turkey Buzzard Ext.	Yavapai	1838 870	11N	3E	30

STATE OF ARIZONA }
 COUNTY OF MARICOPA } ss.

This Instrument was acknowledged before me this 24th day of August, 2006, by Jack Carl Eubank in witness whereof I here with set my hand and official seal.
Kimberly D. ... NOTARY PUBLIC, Expires April 9, 2008

The name and address of the owner of the Claims for which this is prepared is:
 Roadrunners Prospectors Club Inc.
 P. O. Box 56804
 Phoenix, AZ 85079

Signature: [Handwritten Signature] (agent) Date: 8/24/06



2004

When recorded mail to:
 Roadrunner Prospectors Club
 P. O. Box 56804
 Phoenix, AZ 85079

RECEIVED
 B.L.M. AZ STATE OFFICE
 2006 AUG 24 P 1:13
 PHOENIX, ARIZONA

MAINTENANCE FEE PAYMENT IN LIEU OF ASSESSMENT WORK FOR THE UPCOMING
 ASSESSMENT YEAR BEGINNING SEPTEMBER 1, 2006.

AMC #	CLAIM NAME	COUNTY	CNTY RECORD DATA	TWNSHIP	RANGE	SECTION
258456	Turkey Buzzard #2	Yavapai	1838 872	11N	3E	30
258457	Turkey Buzzard #3	Yavapai	1838 874	11N	3E	30
258458	Turkey Buzzard #4	Yavapai	1838 876	11N	3E	30
300332	Wolf 5	Yavapai	2208 526-527	11.5N	1E	31
300333	Wolf 6	Yavapai	2208 524-525	11N	1E	6
313839	RR Humbug #1	Yavapai	2352 464	8N	1E	31
313840	RR Humbug #2	Yavapai	2352 401	8N	1E	31
314304	Oro De Valenzuela	Yavapai	3436 378-002	11N	1E	14
314631	RR Humbug #3	Yavapai	2360 845	8N	1E	29, 30, 31
316493	Aquarius Extension	Yavapai	2402 767	10N	2E	18
321061	Lefty #2	Yavapai	2479 560-561	8N	1E	30
328593	CeeDee #2	Yavapai	2742 961	8N	1W	5
328594	CeeDee #3	Yavapai	2742 963	8N	1W	5
328595	CeeDee #4	Yavapai	2742 965	8N	1W	5
328597	CeeDee #7	Yavapai	2742 969	8N	1W	4
328598	CeeDee #8	Yavapai	2742 971	8N	1W	4
328605	Burro #1	Yavapai	2742 988-989	12N	1W	33
328606	Burro #2	Yavapai	2742 986-978	11N	1W	4
328703	CeeDee #1	Yavapai	2746 703	8N	1W	5
328704	CeeDee #5	Yavapai	2746 705	8N	1W	5
328705	Genes Dream	Yavapai	2746 707-708	9.5N	2E	20, 21
329318	Mercer's Place	Yavapai	2777 216	11N	1W	4
329388	Bad Luck	Yavapai	2780 912-913	12N	1W	14, 23
329389	No Luck	Yavapai	2780 914-915	12N	1W	23
329390	Good Luck	Yavapai	2780 916-917	12N	1W	23, 24
329391	Great Luck	Yavapai	2780 918-919	12N	1W	24
329392	Clinton	Yavapai	2780 920-921	12N 12N	1W 2W	30, 25
329393	Clyde	Yavapai	2780 922-923	12N 12N	1W 2W	30, 25
329394	Bonny	Yavapai	2780 924-925	2N	1W	30
368415	Jack's Hideaway	Yavapai	4308 863	13N	3W	29
371350	Wilgers Wish	Yavapai	4372 442	13N	3W	32
371803	Saddle Tramps	Yavapai	4390 622	13N	3W	29


STATE OF ARIZONA
 COUNTY OF MARICOPA

The name and address of the owner of the Claims for which this is prepared is:
 Roadrunners Prospectors Club Inc.
 P. O. Box 56804
 Phoenix, AZ 85079

This instrument was acknowledged before me this 24th day of August, 2006, by Jack and Engie
 in witness whereof, herewith set my hand and official seal.
Kimberly Goodnature, NOTARY PUBLIC.
 April 9, 2008 Expires

33
 MK

Signature: [Handwritten Signature] (Agent) Date: 8/24/06



.30FA

When recorded mail to:
 Roadrunner Prospectors Club
 P. O. Box 56804
 Phoenix, AZ 85079

RECEIVED
 B.L.M. AZ STATE OFFICE
 2006 AUG 24 9:13
 PHOENIX, ARIZONA

MAINTENANCE FEE PAYMENT IN LIEU OF ASSESSMENT WORK FOR THE UPCOMING
 ASSESSMENT YEAR BEGINNING SEPTEMBER 1, 2006.

AMC #	CLAIM NAME	COUNTY	CNTY RECORD DATA	TWNSHIP	RANGE	SECTION
344338	Ambush Canyon	Yavapai	3353 481-482	7N	2W	10
344340	Hold-up Creek	Yavapai	3353 485-486	7N	2W	10
344342	Kathi's Place	Yavapai	3353 489-490	7N	2W	11
344343	Tres Creeks	Yavapai	3353 491-492	7N	2W	10
355930	Leave No Holes #1	Yavapai	3892 472	9N	5W	12
355931	Leave No Holes #2	Yavapai	3892 471	9N	5W	12
355932	Leave No Holes #3	Yavapai	3892 470	9N	5W	13
355933	Leave No Holes #4	Yavapai	3892 469	9N	5W	13
356703	Bitter Creek Flats	Yavapai	3353 473-474	7N	2W	11
356382	Ducbill #1	Yavapai	27429 1402 63-64	12N	1W	17
356383	Ducbill#2	Yavapai	27430 1402 65	12N	1W	17
313473	Patriot #1	Yavapai	2347 704-705	11N	1W	4
313474	Patriot #2	Yavapai	2347 706-707	11N	1W	3, 4
313475	Patriot #3	Yavapai	2347 708-709	11N	1W	3
313476	Patriot #4	Yavapai	2347 710-711	11N	1W	3
313477	Patriot #5	Yavapai	2347 712-713	11N	1W	3
357837	Karen Lynn	Yavapai	4039 541-542	9N	4W	6
350905	King Duck II	Yavapai	3620 58-59	10N 9N	4W 4W	31, 6
350906	Little Terry	Yavapai	3620 63-64	9N	4W	6
350907	Devils Nest AU 9	Yavapai	3620 60-61	9N	4W	6
350910	Devils Nest AU 12	Yavapai	3620 62-63	9N	4W	6
371802	Happy Times	Yavapai	4390 621	13N	3W	29, 32
331455	Chris #1	Yavapai	2919 631	12N	2W	36
364340	Mary Francis	Yavapai	3824744 4236 718	13N	1E	29
364821	Ray's Right Place	Yavapai	3837647 4247 553	12N	1W	24
365711	Diggerns Paradise	Yavapai	3864391 4269 775	12.5N	1W	26, 27
366267	Cobis Gold	Yavapai	4281 505	11.5N	1E	19
366271	Tegans Bank	Yavapai	4281 504	11.5N	1E	30
366269	Rough Road	Yavapai	4281 503	11.5N	1E	30
320705	Holly Marie	Yavapai	3769442 4190 312	9.5N	2E	20, 21
366268	Renees Best Chance	Yavapai	4281 507	13N	3W	32
366270	Stuck Duck	Yavapai	4281 506	13N	3W	32

52

362558-



The name and address of the owner of the Claims for which this is prepared is:
 Roadrunners Prospectors Club Inc.
 P. O. Box 56804
 Phoenix, AZ 85079

STATE OF ARIZONA }
 COUNTY OF MARICOPA } ss.

This instrument was acknowledged before me this 24th day of August, 2006, by Jack Carl Enabrecht in witness whereof I herewith set my hand and official seal.
 Signature: Jack Carl Enabrecht NOTARY PUBLIC, Expires April 9, 2008

Signature: [Handwritten Signature] (agent) Date: 8/24/06

A n c a

When recorded mail to:
 Roadrunner Prospectors Club
 P. O. Box 56804
 Phoenix, AZ 85079

RECEIVED
 B.L.M. AZ STATE OFFICE
 2008 AUG 24 P.M.: 14
 PHOENIX, ARIZONA

MAINTENANCE FEE PAYMENT IN LIEU OF ASSESSMENT WORK FOR THE UPCOMING
 ASSESSMENT YEAR BEGINNING SEPTEMBER 1, 2006.


AMC #	Claim Name	County	Cty Record Data	Twنشp	Range	Section
126406	Randy B.	Maricopa	15049 221-222	7N	3W	30
247112	Sando	Maricopa	85 0559653	7N	3W	28
291104	Cass #2	Maricopa	92 0366284	7N	3W	29
308433	Ocotillo #1	Maricopa	90 0506459	7N	3W	17 & 20
308434	Ocotillo #2	Maricopa	90 0506460	7N	3W	17 & 18
326311	Carrie #1	Maricopa	93 0174157	7N	3W	31
326312	Carrie #2	Maricopa	93 0174158	7N	3W	31
326313	Carrie #3	Maricopa	93 0174160	7N	3W	30
326314	Carrie #4	Maricopa	93 0174159	7N	3W	30
326315	Pennyweight #1	Maricopa	93 0174148	7N	3W	29
326316	Pennyweight #2	Maricopa	93 0174156	7N	3W	29
326319	Pat	Maricopa	93 0174152	7N	3W	31
326322	Double R	Maricopa	93 0174149	6N	4W	12
326323	Jake #1	Maricopa	93 0174147	7N	3W	29
326324	Jake #2	Maricopa	93 0174146	7N	3W	29
326325	Jake #3	Maricopa	93 0174145	7N	3W	29
326326	Ocotillo #3	Maricopa	93 0174155	7N	3W	17
326327	Pilgram #1	Maricopa	93 0174153	7N	3W	31
326772	Range Bull # 1	Maricopa	93 0363063	7N	3W	21
327930	Red Bird # 7	Maricopa	93 0897433	7N	3W	17
327931	Red Bird # 8	Maricopa	93 0897432	7N	3W	20
328302	Red Bird # 9	Maricopa	93 0897431	7N	3W	17
328303	Red Bird # 10	Maricopa	93 0819961	7N	3W	17
328698	Cass #4	Maricopa	93 0885578	7N	3W	29
328699	Cass #5	Maricopa	93 0885577	7N	3W	29
328700	Cass #6	Maricopa	93 0885576	7N	3W	29
328701	Cass #7	Maricopa	93 0885575	7N	3W	29
328702	Cass #8	Maricopa	93 0885574	7N	3W	29
329013	Jake #4	Maricopa	94 0021775	7N	3W	29

STATE OF ARIZONA } ss.
 COUNTY OF MARICOPA }

This instrument was acknowledged before me this 24th day of August, 2006, by Jack Carl Engbrack in witness whereof I herewith set my hand and official seal.
Kimberly Goodnature - NOTARY PUBLIC.
April 9, 2008 Expires

The name and address of the owner of the Claims for which this is prepared is:
 Roadrunners Prospectors Club Inc.
 P. O. Box 56804
 Phoenix, AZ 85079

Signature: [Handwritten Signature] (agent) Date: 8/24/06



When recorded mail to:
 Roadrunner Prospectors Club
 P. O. Box 56804
 Phoenix, AZ 85079

RECEIVED
 B.L.M. AZ STATE OFFICE
 2006 AUG 24 PM 1:14
 PHOENIX, ARIZONA

MAINTENANCE FEE PAYMENT IN LIEU OF ASSESSMENT WORK FOR THE UPCOMING
 ASSESSMENT YEAR BEGINNING SEPTEMBER 1, 2006.

AMC #	Claim Name	County	Cty Record Data	Twnshp	Range	Section
329020	RR #1	Maricopa	94 0021782	6N	4W	1
329021	RR #2	Maricopa	94 0021783	6N	4W	1
329022	RR #3	Maricopa	94 0021784	6N	4W	1
329023	RR #4	Maricopa	94 0021785	6N	4W	1
329800	Gypsy Moth 1	Maricopa	94 0218517	7N	3W	21
329801	Gypsy Moth 2	Maricopa	94 0218518	7N	3W	21
331233	Red Basin #1	Maricopa	94 0383049	6N	6W	26
333426	La Siesta #1	Maricopa	94 0185054	7N	3W	30
333427	La Siesta #3	Maricopa	94 0185054	7N	3W	30
338207	Seven Grand	Maricopa	98 0139764	7N	4W	25
339964	RR #5	Maricopa	96 0488373	6N	4W	1
339965	RR #6	Maricopa	96 0488374	6N	4W	1
350275	Gold Bug	Maricopa	98 0535738	6N	6W	26
350276	Gold Master	Maricopa	98 0535739	6N	6W	26
350277	Lobo	Maricopa	98 0535741	6N	6W	26
350278	Mine Lab	Maricopa	98 0535740	6N	6W	26
350279	Webster Mine	Maricopa	98 0535742	6N	6W	26
350280	Whistler	Maricopa	98 0535743	6N	6W	26
350281	Wickenburg	Maricopa	98 0535744	6N	6W	26
364688	RR #7	Maricopa	2005 0477984	6N	4W	1
364689	RR #8	Maricopa	2005 0477985	6N	4W	1

STATE OF ARIZONA } ss.
 COUNTY OF MARICOPA }

This Instrument was acknowledged before me this 24th day of August, 2006, by Jack Carl Engbrecht
 in witness whereof, I herewith set my hand and official seal.
Kimberly Goodnature NOTARY PUBLIC.
April 9, 2008 Expires

The name and address of the owner of the Claims for which this is prepared is:
 Roadrunners Prospectors Club Inc.
 P. O. Box 56804
 Phoenix, AZ 85079



Signature: [Handwritten Signature] (agent) Date: 8/24/06

When recorded mail to:
 Roadrunner Prospectors Club
 P. O. Box 56804
 Phoenix, AZ 85079

MAINTENANCE FEE PAYMENT IN LIEU OF ASSESSMENT WORK FOR THE UPDATING
 ASSESSMENT YEAR BEGINNING SEPTEMBER 1, 2006.

RECEIVED
 B.L.M. AZ STATE OFFICE
 2006 AUG 24 P 1:14
 PHOENIX, ARIZONA

AMC #	Claim Name	County	Cnty Rec. Data	Twnshp	Range	Section
326754	Keystone #1	Pinal	1922 836	5S	15E	4
326757	Keystone #4	Pinal	1922 842	5S	15E	4
326758	Keystone #5	Pinal	1922 844	5S	15E	4
326760	Keystone #7	Pinal	1922 848	5S	15E	4
326761	Keystone #8	Pinal	1922 850	5S	15E	4
326762	Keystone #9	Pinal	1922 852	5S	15E	4
326764	Keystone #11	Pinal	1922 856	5S	15E	4
326765	Keystone #12	Pinal	1922 858	5S	15E	4



STATE OF ARIZONA }
 COUNTY OF MARICOPA } ss.

This instrument was acknowledged before me this 24th day of August, 2006, by Jack Carl Engbrecht in witness whereof I herewith set my hand and official seal.
Kimberly Goodnature NOTARY PUBLIC, Expires April 9, 2008

The name and address of the owner of the Claims for which this is prepared is:

Roadrunners Prospectors Club Inc.
 P. O. Box 56804
 Phoenix, AZ 85079


Signature: [Handwritten Signature] (agent) Date: 8/24/06

When recorded mail to:
 Roadrunner Prospectors Club
 P. O. Box 56804
 Phoenix, AZ 85079

MAINTENANCE FEE PAYMENT IN LIEU OF ASSESSMENT WORK FOR THE UPCOMING
 ASSESSMENT YEAR BEGINNING SEPTEMBER 1, 2006.

AMC #	Claim Name	County	Cty Recording Data	Twنشp	Range	Section
347608	Johnnie Lee	Pima	10610 574	19 S	16E	28
347609	Tom's Place	Pima	10610 578	19 S	16E	28

RECEIVED
 B.L.M. AZ STATE OFFICE
 2006 AUG 24 P 1: 14
 PHOENIX, ARIZONA



STATE OF ARIZONA } ss.
 COUNTY OF MARICOPA }

This instrument was acknowledged before me this 24th day of August, 2006, by Carl Jack Carl Embreck in witness whereof I herewith set my hand and official seal.
Kimberly Goodnature NOTARY PUBLIC.
April 9, 2008 Expires

The name and address of the owner of the Claims for which this is prepared is:
 Roadrunners Prospectors Club Inc.
 P. O. Box 56804
 Phoenix, AZ 85079

Signature: [Handwritten Signature] (agent) Date: 8/29/06

When recorded mail to:
 Roadrunner Prospectors Club
 P. O. Box 56804
 Phoenix, AZ 85079

MAINTENANCE FEE PAYMENT IN LIEU OF ASSESSMENT WORK FOR THE UPCOMING
 ASSESSMENT YEAR BEGINNING SEPTEMBER 1, 2006.

AMC #	Claim Name	County	City Record Data	Twncshp	Range	Section
36282	Bedrock #1	Gila	340 453-454	1N	13E	11
36283	Bedrock #2	Gila	598 690-691	1N	13E	11
127666	Diamond #1	Gila	598 692-693	1N	13E	14
127667	Diamond #2	Gila	598 690-691	1N	13E	14
127668	Diamond #3	Gila	598 694-695	1N	13E	11
127669	Diamond #4	Gila	529 222-223	1N	13E	2
211542	The Gamble	Gila	601 997-998	1N	13E	11

RECEIVED
 B.L.M. AZ STATE OFFICE
 2006 AUG 24 P 1:14
 PHOENIX, ARIZONA



STATE OF ARIZONA } ss.
 COUNTY OF MARICOPA }

This instrument was acknowledged before me this 24th day of August, 2006, by Jack Carl Engbrecht
 in witness whereof I herewith set my hand and official seal.
Kimberly Goodnature NOTARY PUBLIC.
April 9, 2008 Expires

The name and address of the owner of the Claims for which this is prepared is:

Roadrunners Prospectors Club Inc.
 P. O. Box 56804
 Phoenix, AZ 85079


Signature: [Handwritten Signature] (agent) Date: 8/24/06

When recorded mail to:
 Roadrunner Prospectors Club
 P. O. Box 56804
 Phoenix, AZ 85079

MAINTENANCE FEE PAYMENT IN LIEU OF ASSESSMENT WORK FOR THE UPCOMING
 ASSESSMENT YEAR BEGINNING SEPTEMBER 1, 2006.

AMC #	Claim Name	County	Cnty Record Data	Twtnshp	Range	Section
38911	Diablo Placer	LaPaz	1089 958-959	4N	20W	24 & 25
259813	D6 Placer	LaPaz	86 4195	4N	20W	26
259814	Eastside Placer	LaPaz	86 4196	4N	20W	23
292017	C-6 Placer	LaPaz	86 6719	4N	20W	23
292924	CD7 Placer	LaPaz	86 6943	4N	20W	14,15,23

RECEIVED
 B.L.M. AZ STATE OFFICE
 2006 AUG 24 P 1:14
 PHOENIX, ARIZONA



STATE OF ARIZONA } ss.
 COUNTY OF MARICOPA }

This Instrument was acknowledged before me this 24th day of August, 2006, by Jack Carl Engbrecht in witness whereof I herewith set my hand and official seal.
Kimberly Goodnature NOTARY PUBLIC.
April 9, 2008 Expires

The name and address of the owner of the Claims for which this is prepared is:
 Roadrunners Prospectors Club Inc.
 P. O. Box 56804
 Phoenix, AZ 85079

Signature: Jack Carl Engbrecht (agent) Date: 8/24/06

LEAD CASEFILE #s for RECEIPT NO. 1141340

11413	36282	38911
48976	62606	64830
74737	76950	82212
89414	92803	95198
96051	102389	112605
126405	126534	127666
129334	130488	142355
157621	170911	174224
191670	196365	211542
235841	236096	244561
247112	254410	258455
259812	291104	292017
292924	300332	308433
313473	313836	314304
314626	316493	321061
326311	326754	326772
327930	328302	328593
328689	329013	329318
329388	329800	331232
331455	333426	336291
338207	339964	344338
347608	350275	350903
355930	356380	356703
357837	358377	358378
358379	364340	364688
364820	365711	366267

ENTERED IN COMPUTER

RE 9/20/05

United States Department of the Interior
Bureau of Land Management
 BUSINESS & SUPPORT SVCS DIV
 222 N CENTRAL AVE
 PHOENIX, AZ 85004 -2203
 Phone: (602) 417-9200

Receipt	
No:	1141340

Transaction #: 1180571
Date of Transaction: 08/30/2005

CUSTOMER:	ROADRUNNER PROSPECTORS CLUB INC BOX 56804 PHOENIX,AZ 85079
------------------	--

LINE #	QTY	DESCRIPTION	REMARKS	UNIT PRICE	TOTAL
1	1.00	LOCATABLE MINERALS / MINING CLAIMS-NOT NEW-UNADJUD,ONE AUTH NO. ONLY / MINING CLAIM MONEY RECEIVED (455) CASES: AMC11413/\$24500.00	MAINT 2006/196	- n/a -	24500.00
TOTAL:					\$24,500.00

PAYMENT INFORMATION			
1	AMOUNT:	\$24,500.00	POSTMARKED: N/A
	TYPE:	CHECK	RECEIVED: 08/30/2005
	CHECK NO:	5736	
	NAME:	ROADRUNNER PROSPECTORS CLUB INC BOX 56804 PHOENIX AZ 85079	

REMARKS

This receipt was generated by the automated BLM Collections and Billing System and is a paper representation of a portion of the official electronic record contained therein.

When recorded mail to:

Roadrunner Prospectors Club

P. O. Box 56804

Phoenix, AZ 85079

RECEIVED
B.L.M. AZ STATE OFFICE

2005 AUG 30 P 12: 22

PHOENIX, ARIZONA

MAINTENANCE FEE PAYMENT IN LIEU OF ASSESSMENT WORK FOR THE UPCOMING
ASSESSMENT YEAR BEGINNING SEPTEMBER 1, 2005.

AMC #	CLAIM NAME	COUNTY	CNTY RECORD DATA	TWNSHIP	RANGE	SECTION
11413	Wednesday Hope #4	Yavapai	1015 726	9.5N 10N	2E 2E	20 & 32
48976	Aquarius #1	Yavapai	0801 192	10N	2E	7
48977	Aquarius #3	Yavapai	0801 194	10N	2E	7 & 18
62606	Aquarius #2	Yavapai	1001 437	10N	2E	7
64830	Cat Claw	Yavapai	0912 239	9N	4W	6
74734	Sharon Lee #1	Yavapai	0912 397	11N	1E	35 & 36
74735	Sharon Lee #2	Yavapai	0912 398	11N	1E	35
74736	Sharon Lee #3	Yavapai	0912 399	10N	1E	2
74737	Sharon Lee #4	Yavapai	0912 400	10N	1E	1 & 2
76951	Merciful Heavens #2	Yavapai	0956 72	12N 11N	1W 1W	33 & 4
82213	Bean Bag #1	Yavapai	0965 338	12N	1W	28
89414	Bean Bag #2	Yavapai	1249 413	12N	1W	28
89420	Wolf 1	Yavapai	0961 673	11.5N	1E	31
89421	Wolf 2	Yavapai	0961 674	11.5N	1E	31
89422	Wolf 3	Yavapai	0961 675	11.5N	1E	31
89423	Wolf 4	Yavapai	0961 676	11.5N	1E	31
92803	Goodwin #1	Yavapai	1058 779	12N	1W	28 & 33
95198	Gold Palace I	Yavapai	1256 447-448	12N	1W	19
95199	Gold Palace II	Yavapai	1256 450-451	12N	1W	19
95200	Gold Palace III	Yavapai	1256 453-454	12N	1W	19
95201	Gold Palace IV	Yavapai	1256 456-457	12N	1W	19
95202	Gold Palace V	Yavapai	1256 459-460	12N	1W	19
95203	More Than Lot Of Rock	Yavapai	1256 462-463	12N	1W	19
95204	Lots Of Rock	Yavapai	1256 465-466	12N	1W	19
358378	Hidden Treasure	Yavapai	3633816 4076 796	12N	2W	25, 30, 36
358377	Lucky Strike #1	Yavapai	3633815 4076 795	9N	2E	4
358379	Aquarius Ext. West #1	Yavapai	3633817 4076 797	10N	2E	18
358380	Aquarius Ext. West #2	Yavapai	3633818 4076 798	10N	2E	18
358381	Aquarius Ext. West #3	Yavapai	3633819 4076 799	10N	2E	18
358382	Aquarius Ext. West #4	Yavapai	3633820 4076 800	10N	2E	18

County of Maricopa State Arizona

Subscribed and sworn to before me th

30 day of August, 2005

Kayla Tassoul
Notary Public

The name and address of the owner of the Claims for which this is prepared is:


Roadrunners Prospectors Club Inc.

P. O. Box 56804

Phoenix, AZ 85079

Signature: [Handwritten Signature] (agent)

Date: 8/30/05



1 OF 4

#1141340

When recorded mail to:
 Roadrunner Prospectors Club B.L.M. AZ STATE OFFICE
 P. O. Box 56804
 Phoenix, AZ 85079

RECEIVED
 2005 AUG 30 P 12: 22

PHOENIX, ARIZONA

MAINTENANCE FEE PAYMENT IN LIEU OF ASSESSMENT WORK FOR THE UPCOMING
 ASSESSMENT YEAR BEGINNING SEPTEMBER 1, 2005.

AMC #	CLAIM NAME	COUNTY	CNTY RECORD DATA	TWNSHIP	RANGE	SECTION
95205	Gold Palace VIII	Yavapai	1256 468-469	12N	1W	30
96051	JDR 1	Yavapai	1267 825-826	12.5N	2W	21
96052	JDR 2	Yavapai	1267 827-828	12.5N	2W	21
96053	JDR 3	Yavapai	1267 829-830	12.5 13N	2W 2W	21 & 33
102389	Mandella 2 & 3	Yavapai	1293 289-290	10N	2E	30
112605	Laura Kay #1	Yavapai	1331 563-565	10N	1E	12 & 13
112606	Janet Lynn #2	Yavapai	1331 561	10N	1E	12 & 13
126534	Mandella 6	Yavapai	1371 335-336	10N	2E	31
126535	Mandella 7	Yavapai	1437 985	10N	2E	30
126536	Mandella 8	Yavapai	1371 339-340	10N	2E	30
126537	Mandella 9	Yavapai	1371 341-342	10N	2E	30
126538	Mandella 10	Yavapai	1371 343-344	10N	2E	31
129334	Mandella 12	Yavapai	1376 706-708	10N	2E	30
130489	Protecto #2	Yavapai	1381 826-827	12N	1W	33
142356	Donkey Mine #4	Yavapai	1422 292-293	10N	2E	30
157621	Mandella 14	Yavapai	1436 981-982	10N	2E	31
170911	Wednesday Hope #1	Yavapai	1467 691	10N	2E	31
174224	Big Rock #1	Yavapai	1469 76-77	12N	1W	12 & 11
174225	Big Rock #2	Yavapai	1469 78-79	12N	1W	10
191670	Roadrunner #1	Yavapai	1514 754-755	12.5N	1W	25
191671	Roadrunner #2	Yavapai	1514 756-757	12.5N	1W	25
196365	Turkey Buzzard #1	Yavapai	1529 712	11N	3E	30
235841	Betty 4	Yavapai	1713 778	12N	1W	14
235842	Betty 5	Yavapai	1713 780	12N	1W	14
236096	Gary's Place #1A	Yavapai	1714 194	12N	1W	14
244561	Gold Dust #2	Yavapai	1781 512	11N	3E	30
254410	JackAss	Yavapai	20570	11N	1E	34 & 35
254411	Hinny	Yavapai	20571	11N	1E	34
254412	Jenny	Yavapai	20569	11N	1E	34
258455	Turkey Buzzard Ext.	Yavapai	1838 870	11N	3E	30

FILED IN REGISTER

RE 9/20/05


County of Maricopa State Arizona
 Subscribed and sworn to before me this

30 day of August, 2005

Kayla Tassoul
 Notary Public

The name and address of the owner of the Claims for which this is prepared is:
 Roadrunners Prospectors Club Inc.
 P. O. Box 56804
 Phoenix, AZ 85079

Signature: [Handwritten Signature] (agent) Date: 8/30/05



When recorded mail to:

Roadrunner Prospectors Club
P. O. Box 56804
Phoenix, AZ 85079

RECEIVED
A.M. AZ STATE OFFICE
2005 AUG 30 P 12: 22

PHOENIX, ARIZONA

MAINTENANCE FEE PAYMENT IN LIEU OF ASSESSMENT WORK FOR THE UPCOMING
ASSESSMENT YEAR BEGINNING SEPTEMBER 1, 2005.

AMC #	CLAIM NAME	COUNTY	CNTY RECORD DATA	TWNSHIP	RANGE	SECTION
258456	Turkey Buzzard #2	Yavapai	1838 872	11N	3E	30
258457	Turkey Buzzard #3	Yavapai	1838 874	11N	3E	30
258458	Turkey Buzzard #4	Yavapai	1838 876	11N	3E	30
300332	Wolf 5	Yavapai	2208 526-527	11.5N	1E	31
300333	Wolf 6	Yavapai	2208 524-525	11N	1E	6
313839	RR Humbug #1	Yavapai	2352 464	8N	1E	31
313840	RR Humbug #2	Yavapai	2352 401	8N	1E	31
314304	Oro De Valenzuela	Yavapai	3436 378-002	11N	1E	14
314631	RR Humbug #3	Yavapai	2360 845	8N	1E	29, 30, 31
316493	Aquarius Extension	Yavapai	2402 767	10N	2E	18
321061	Lefty #2	Yavapai	2479 560-561	8N	1E	30
328593	CeeDee #2	Yavapai	2742 961	8N	1W	5
328594	CeeDee #3	Yavapai	2742 963	8N	1W	5
328595	CeeDee #4	Yavapai	2742 965	8N	1W	5
328597	CeeDee #7	Yavapai	2742 969	8N	1W	4
328598	CeeDee #8	Yavapai	2742 971	8N	1W	4
328605	Burro #1	Yavapai	2742 988-989	12N	1W	33
328606	Burro #2	Yavapai	2742 986-978	11N	1W	4
328703	CeeDee #1	Yavapai	2746 703	8N	1W	5
328704	CeeDee #5	Yavapai	2746 705	8N	1W	5
328705	Genes Dream	Yavapai	2746 707-708	9.5N	2E	20, 21
329318	Mercer's Place	Yavapai	2777 216	11N	1W	4
329388	Bad Luck	Yavapai	2780 912-913	12N	1W	14, 23
329389	No Luck	Yavapai	2780 914-915	12N	1W	23
329390	Good Luck	Yavapai	2780 916-917	12N	1W	23, 24
329391	Great Luck	Yavapai	2780 918-919	12N	1W	24
329392	Clinton	Yavapai	2780 920-921	12N 12N	1W 2W	30, 25
329393	Clyde	Yavapai	2780 922-923	12N 12N	1W 2W	30, 25
329394	Bonny	Yavapai	2780 924-925	2N	1W	30
336288	Brave #1	Yavapai	3124 365-366	10N	2W	6
366289	Brave #2	Yavapai	3124 367-368	10N	2W	6
336290	Brave #3	Yavapai	3124 371-370	10N	2W	6

County of Maricopa State Arizona

Subscribed and sworn to before me this

30 day of August, 2005

Kayla Tassoul
Notary Public


The name and address of the owner of the Claims for which this is prepared is:

Roadrunners Prospectors Club Inc.
P. O. Box 56804
Phoenix, AZ 85079

Signature: [Signature] (agent)

Date: 8/30/05

3 OF 4



When recorded mail to:
 Roadrunner Prospectors Club
 P. O. Box 56804
 Phoenix, AZ 85079

RECEIVED
 B.L.M. AZ STATE OFFICE
 2005 AUG 30 P 12: 22

PHOENIX, ARIZONA

MAINTENANCE FEE PAYMENT IN LIEU OF ASSESSMENT WORK FOR THE UPCOMING
 ASSESSMENT YEAR BEGINNING SEPTEMBER 1, 2005.

AMC #	CLAIM NAME	COUNTY	CNTY RECORD DATA	TWNSHIP	RANGE	SECTION
336291	Brave #4	Yavapai	3124 371-372	10N	2W	6
344338	Ambush Canyon	Yavapai	3353 481-482	7N	2W	10
344340	Hold-up Creek	Yavapai	3353 485-486	7N	2W	10
344342	Kathi's Place	Yavapai	3353 489-490	7N	2W	11
344343	Tres Creeks	Yavapai	3353 491-492	7N	2W	10
355930	Leave No Holes #1	Yavapai	3892 472	9N	5W	12
355931	Leave No Holes #2	Yavapai	3892 471	9N	5W	12
355932	Leave No Holes #3	Yavapai	3892 470	9N	5W	13
355933	Leave No Holes #4	Yavapai	3892 469	9N	5W	13
356703	Bitter Creek Flats	Yavapai	3353 473-474	7N	2W	11
356382	Ducbill #1	Yavapai	27429 1402 63-64	12N	1W	17
356383	Ducbill#2	Yavapai	27430 1402 65	12N	1W	17
313473	Patriot #1	Yavapai	2347 704-705	11N	1W	4
313474	Patriot #2	Yavapai	2347 706-707	11N	1W	3, 4
313475	Patriot #3	Yavapai	2347 708-709	11N	1W	3
313476	Patriot #4	Yavapai	2347 710-711	11N	1W	3
313477	Patriot #5	Yavapai	2347 712-713	11N	1W	3
357837	Karen Lynn	Yavapai	4039 541-542	9N	4W	6
350905	King Duck II	Yavapai	3620 58-59	10N 9N	4W 4W	31, 6
350906	Little Terry	Yavapai	3620 63-64	9N	4W	6
350907	Devils Nest AU 9	Yavapai	3620 60-61	9N	4W	6
350910	Devils Nest AU 12	Yavapai	3620 62-63	9N	4W	6
364820	Gypsy Gene	Yavapai	3837648 4247 554	9N	4W	4, 9
331455	Chris #1	Yavapai	In process	12N	2W	36
364340	Mary Francis	Yavapai	In process	13N	1E	29
364821	Ray's Right Place	Yavapai	3837647 4247 553	12N	1W	24
365711	Diggems Paradise	Yavapai	In process	12.5N	1W	26, 27
366267	Cobis Gold	Yavapai	In process	11.5N	1E	19
366271	Tegans Bank	Yavapai	In process	11.5N	1E	30
366269	Rough Road	Yavapai	In process	11.5N	1E	30
362558 328705	Holly Marie	Yavapai	3769442 4190 312	9.5N	2E	20, 21
366268	Renees Best Chance	Yavapai	In process	13N	3W	32
366270	Stuck Duck	Yavapai	In process	13N	3W	32

County of Maricopa State Arizona

Subscribed and sworn to before me this
30 day of August, 2005

Kayla Tassoul
 Notary Public

The name and address of the owner of the Claims for which this is prepared is:
 Roadrunners Prospectors Club Inc.
 P. O. Box 56804
 Phoenix, AZ 85079

Signature: Jake Enghardt (agent) Date: 8/30/05



When recorded mail to:
 Roadrunner Prospectors Club
 P. O. Box 56804
 Phoenix, AZ 85079

RECEIVED
 B.L.M. AZ STATE OFFICE
 2005 AUG 30 P 12: 22

PHOENIX, ARIZONA

MAINTENANCE FEE PAYMENT IN LIEU OF ASSESSMENT WORK FOR THE UPCOMING
 ASSESSMENT YEAR BEGINNING SEPTEMBER 1, 2005.


AMC #	Claim Name	County	Cnty Record Data	Twnshp	Range	Section
38911 ✓	Diablo Placer	LaPaz	1089 958-959	4N	20W	24 & 25
259813	D6 Placer	LaPaz	86 4195	4N	20W	26
259814 ✓	Eastside Placer	LaPaz	86 4196	4N	20W	23
292017 ✓	C-6 Placer	LaPaz	86 6719	4N	20W	23
292924 ✓	CD7 Placer	LaPaz	86 6943	4N	20W	14,15,23

(5)

County of Maricopa State Arizona
 Subscribed and sworn to before me this
30 day of August, 2005
Kayla Tassoul
 Notary Public

The name and address of the owner of the Claims for which this is prepared is:
 Roadrunners Prospectors Club Inc.
 P. O. Box 56804
 Phoenix, AZ 85079

Signature: [Handwritten Signature] (agent) Date: 8/30/05



1 OF 1

RE 912015

When recorded mail to:

Roadrunner Prospectors Club
P. O. Box 56804
Phoenix, AZ 85079

RECEIVED
B.L.M. AZ STATE OFFICE
2005 AUG 30 P 12: 22

PHOENIX, ARIZONA

MAINTENANCE FEE PAYMENT IN LIEU OF ASSESSMENT WORK FOR THE UPCOMING
ASSESSMENT YEAR BEGINNING SEPTEMBER 1, 2005.


AMC #	Claim Name	County	Cty Record Data	Twنشp	Range	Section
36282	Bedrock #1	Gila	340 453-454	1N	13E	11
36283	Bedrock #2	Gila	598 690-691	1N	13E	11
127666	Diamond #1	Gila	598 692-693	1N	13E	14
127667	Diamond #2	Gila	598 690-691	1N	13E	14
127668	Diamond #3	Gila	598 694-695	1N	13E	11
127669	Diamond #4	Gila	529 222-223	1N	13E	2
211542	The Gamble	Gila	601 997-998	1N	13E	11

①
TMC

County of Maricopa State Arizona
Subscribed and sworn to before me this
30 day of August, 2005
Kayla Tassoul
Notary Public

The name and address of the owner of the Claims for which this is prepared is:
Roadrunners Prospectors Club Inc.
P. O. Box 56804
Phoenix, AZ 85079

Signature: [Handwritten Signature] (agent) Date: 8/30/05



1 OF 1

ENTERED IN COMPUTER
RE 917010

When recorded mail to:

Roadrunner Prospectors Club B.L.M. AZ STATE OFFICE
P. O. Box 56804
Phoenix, AZ 85079

RECEIVED

2005 AUG 30 P 12: 22

PHOENIX, ARIZONA

MAINTENANCE FEE PAYMENT IN LIEU OF ASSESSMENT WORK FOR THE UPCOMING
ASSESSMENT YEAR BEGINNING SEPTEMBER 1, 2005.

AMC #	Claim Name	County	Cnty Rec. Data	Twنشp	Range	Section
326754	Keystone #1	Pinal	1922 836	5S	15E	4
326757	Keystone #4	Pinal	1922 842	5S	15E	4
326758	Keystone #5	Pinal	1922 844	5S	15E	4
326760	Keystone #7	Pinal	1922 848	5S	15E	4
326761	Keystone #8	Pinal	1922 850	5S	15E	4
326762	Keystone #9	Pinal	1922 852	5S	15E	4
326764	Keystone #11	Pinal	1922 856	5S	15E	4
326765	Keystone #12	Pinal	1922 858	5S	15E	4

8/mc


County of Maricopa State Arizona
Subscribed and sworn to before me this
30 day of August, 2005
Kayla Tassoul
Notary Public

The name and address of the owner of the Claims for which this is prepared is:
Roadrunners Prospectors Club Inc.
P. O. Box 56804
Phoenix, AZ 85079

Signature: [Handwritten Signature] (agent)

Date: 8/30/05

1 OF 1



RE 9/20/05

When recorded mail to:
 Roadrunner Prospectors Club
 P. O. Box 56804
 Phoenix, AZ 85079

RECEIVED
 B.L.M. AZ STATE OFFICE

2005 AUG 30 P 12: 22

PHOENIX, ARIZONA

MAINTENANCE FEE PAYMENT IN LIEU OF ASSESSMENT WORK FOR THE UPCOMING
 ASSESSMENT YEAR BEGINNING SEPTEMBER 1, 2005.

AMC #	Claim Name	County	Cty Record Data	Twنشp	Range	Section
126406	La Siesta #2	Maricopa	15049 221-222	7N	3W	30
247112	Sando	Maricopa	85 0559653	7N	3W	28
291104	Cass #2	Maricopa	92 0366284	7N	3W	29
308433	Ocotillo #1	Maricopa	90 0506459	7N	3W	17 & 20
308434	Ocotillo #2	Maricopa	90 0506460	7N	3W	17 & 18
326311	Carrie #1	Maricopa	93 0174157	7N	3W	31
326312	Carrie #2	Maricopa	93 0174158	7N	3W	31
326313	Carrie #3	Maricopa	93 0174160	7N	3W	30
326314	Carrie #4	Maricopa	93 0174159	7N	3W	30
326315	Pennyweight #1	Maricopa	93 0174148	7N	3W	29
326316	Pennyweight #2	Maricopa	93 0174156	7N	3W	29
326319	Pat	Maricopa	93 0174152	7N	3W	31
326322	Double R	Maricopa	93 0174149	6N	4W	12
326323	Jake #1	Maricopa	93 0174147	7N	3W	29
326324	Jake #2	Maricopa	93 0174146	7N	3W	29
326325	Jake #3	Maricopa	93 0174145	7N	3W	29
326326	Ocotillo #3	Maricopa	93 0174155	7N	3W	17
326327	Pilgram #1	Maricopa	93 0174153	7N	3W	31
326772	Range Bull # 1	Maricopa	93 0363063	7N	3W	21
327930	Red Bird # 7	Maricopa	93 0897433	7N	3W	17
327931	Red Bird # 8	Maricopa	93 0897432	7N	3W	20
328302	Red Bird # 9	Maricopa	93 0897431	7N	3W	17
328303	Red Bird # 10	Maricopa	93 0819961	7N	3W	17
328698	Cass #4	Maricopa	93 0885578	7N	3W	29
328699	Cass #5	Maricopa	93 0885577	7N	3W	29
328700	Cass #6	Maricopa	93 0885576	7N	3W	29
328701	Cass #7	Maricopa	93 0885575	7N	3W	29
328702	Cass #8	Maricopa	93 0885574	7N	3W	29
329013	Jake #4	Maricopa	94 0021775	7N	3W	29

County of Maricopa State Arizona


Subscribed and sworn to before me this

30 day of August, 2005

Kayla Tassoul
 Notary Public

The name and address of the owner of the Claims for which this is prepared is:
 Roadrunners Prospectors Club Inc.
 P. O. Box 56804
 Phoenix, AZ 85079

Signature: [Handwritten Signature] (agent) Date: 8/30/05



When recorded mail to:
 Roadrunner Prospectors Club
 P. O. Box 56804
 Phoenix, AZ 85079

RECEIVED
 B.L.M. AZ STATE OFFICE
 2005 AUG 30 P 12: 22

PHOENIX, ARIZONA


MAINTENANCE FEE PAYMENT IN LIEU OF ASSESSMENT WORK FOR THE UPCOMING
 ASSESSMENT YEAR BEGINNING SEPTEMBER 1, 2005.

AMC #	Claim Name	County	Cty Record Data	Twnshp	Range	Section
329020	RR #1	Maricopa	94 0021782	6N	4W	1
329021	RR #2	Maricopa	94 0021783	6N	4W	1
329022	RR #3	Maricopa	94 0021784	6N	4W	1
329023	RR #4	Maricopa	94 0021785	6N	4W	1
329800	Gypsy Moth 1	Maricopa	94 0218517	7N	3W	21
329801	Gypsy Moth 2	Maricopa	94 0218518	7N	3W	21
331233	Red Basin #1	Maricopa	94 0383049	6N	6W	26
333426	La Siesta #1	Maricopa	94 0185054	7N	3W	30
333427	La Siesta #3	Maricopa	94 0185054	7N	3W	30
338207	Seven Grand	Maricopa	98 0139764	7N	4W	25
339964	RR #5	Maricopa	96 0488373	6N	4W	1
339965	RR #6	Maricopa	96 0488374	6N	4W	1
350275	Gold Bug	Maricopa	98 0535738	6N	6W	26
350276	Gold Master	Maricopa	98 0535739	6N	6W	26
350277	Lobo	Maricopa	98 0535741	6N	6W	26
350278	Mine Lab	Maricopa	98 0535740	6N	6W	26
350279	Webster Mine	Maricopa	98 0535742	6N	6W	26
350280	Whistler	Maricopa	98 0535743	6N	6W	26
350281	Wickenburg	Maricopa	98 0535744	6N	6W	26
364688	RR #7	Maricopa	2005 0477984	6N	4W	1
364689	RR #8	Maricopa	2005 0477985	6N	4W	1

County of Maricopa State Arizona
 Subscribed and sworn to before me this
30 day of August, 2005
Rayla Tassoul
 Notary Public

The name and address of the owner of the Claims for which this is prepared is:
 Roadrunners Prospectors Club Inc.
 P. O. Box 56804
 Phoenix, AZ 85079

Signature: [Handwritten Signature] (agent) Date: 8/30/05



2 of 2

DC 92-100

When recorded mail to:

Roadrunner Prospectors Club, Inc. RECEIVED
P. O. Box 56804 M. AZ STATE OFFICE
Phoenix, AZ 85079 2005 AUG 30 P 12: 22

PHOENIX, ARIZONA

MAINTENANCE FEE PAYMENT IN LIEU OF ASSESSMENT WORK FOR THE UPCOMING
ASSESSMENT YEAR BEGINNING SEPTEMBER 1, 2005.

AMC #	Claim Name	County	Cty Recording Data	Twnshp	Range	Section
347608	Johnnie Lee	Pima	10610 574	19 S	16E	28
347609	Toni's Place	Pima	10010 570	19 S	16E	28

1 tmc


County of Maricopa State Arizona

Subscribed and sworn to before me this
30 day of August, 2005

Kayla Tassoul
Notary Public

The name and address of the owner of the Claims for which this is prepared is:
Roadrunners Prospectors Club Inc.
P. O. Box 56804
Phoenix, AZ 85079

Signature: *Johnnie Lee* (agent) Date: 8/30/05



1 OF 1

RE 9/20/05

LEAD

AMC NUMBER (S)

95198

96051

102389

112605

126534

129334

130488

142355

157621

170911

174224

191670

196365

285341

236096

244561

254410

258455

11413

48976

62606

64830

74734

76950

AD FILE NUMBER

82212

89414

92803

95198

858377

858378

126405

247112

291104

308433

326311

326772

327930

328308

328689

329013

329800

331232

333426

338207

339964

350275

300332

313836

314304

LEAD FILE NUMBER

314626

316493

321061

328593

329318

329388

336288

344338

355933

356703

356382

357886

313473

357837

350903

36282

127666

211542

347608

38911

232554

292017

248793

259812

292924

326754

When recorded mail to:
 Roadrunner Prospectors Club
 P. O. Box 56804
 Phoenix, AZ 85079

RECEIVED
 B.L.M. AZ STATE OFFICE
 2004 AUG 26 A 11:36
 PHOENIX, ARIZONA

MAINTENANCE FEE PAYMENT IN LIEU OF ASSESSMENT WORK FOR THE UPCOMING
 ASSESSMENT YEAR BEGINNING SEPTEMBER 1, 2004.

AMC #	CLAIM NAME	COUNTY	CNTY RECORD DATA	TWNSHIP	RANGE	SECTION
95205	Gold Palace VIII	Yavapai	1256 468-469	12N	1W	30
96051	JDR 1	Yavapai	1267 825-826	12.5N	2W	21
96052	JDR 2	Yavapai	1267 827-828	12.5N	2W	21
96053	JDR 3	Yavapai	1267 829-830	12.5 13N	2W 2W	21 & 33
102389	Mandella 2 & 3	Yavapai	1293 289-290	10N	2E	30
112605	Laura Kay #1	Yavapai	1331 563-565	10N	1E	12 & 13
112606	Janet Lynn #2	Yavapai	1331 561	10N	1E	12 & 13
126534	Mandella 6	Yavapai	1371 335-336	10N	2E	31
126535	Mandella 7	Yavapai	1437 985	10N	2E	30
126536	Mandella 8	Yavapai	1371 339-340	10N	2E	30
126537	Mandella 9	Yavapai	1371 341-342	10N	2E	30
126538	Mandella 10	Yavapai	1371 343-344	10N	2E	31
129334	Mandella 12	Yavapai	1376 706-708	10N	2E	30
130489	Protecto #2	Yavapai	1381 826-827	12N	1W	33
142356	Donkey Mine #4	Yavapai	1422 292-293	12N	1W	33
157621	Mandella 14	Yavapai	1436 981-982	10N	2E	30
170911	Wednesday Hope #1	Yavapai	1467 691	10N	2E	31
174224	Big Rock #1	Yavapai	1469 76-77	12N	1W	12 & 11
174225	Big Rock #2	Yavapai	1469 78-79	12N	1W	10
191670	Roadrunner #1	Yavapai	1514 754-755	12.5N	1W	25
191671	Roadrunner #2	Yavapai	1514 756-757	12.5N	1W	25
196365	Turkey Buzzard #1	Yavapai	1529 712	11N	3E	30
235841	Betty 4	Yavapai	1713 778	12N	1W	14
235842	Betty 5	Yavapai	1713 780	12N	1W	14
236096	Gary's Place #1A	Yavapai	1714 194	12N	1W	14
244561	Gold Dust #2	Yavapai	1781 512	11N	3E	30
254410	JackAss	Yavapai	20570	11N	1E	34 & 35
254411	Hinny	Yavapai	20571	11N	1E	34
254412	Jenny	Yavapai	20569	11N	1E	34
258455	Turkey Buzzard Ext.	Yavapai	1838 870	11N	3E	30

30-

The name and address of the owner of the Claims for which this is prepared
 Roadrunners Prospectors Club Inc.
 P. O. Box 56804
 Phoenix, AZ 85079

Signature: *John Engbrecht* (agent)

Date: *8/26/04*

State of Arizona
 County of ~~Maricopa~~
 On *8/26/04*, *LISA MELENDEZ-PFEIFER* personally appeared before me, whom I know personally to be the person who signed the above/attached document, and he/she proved he/she signed it.
Lisa Melendez Pfeifer
 Notary Public
 Residing at *PHX AZ*
 My commission expires *8/4/07*



ENTERED INTO COMPUTER

3 of 4

10/14/04

When recorded mail to:
 Roadrunner Prospectors Club
 P. O. Box 56804
 Phoenix, AZ 85079

RECEIVED
 B.L.M. AZ STATE OFFICE

2004 AUG 26 A 11:36

PHOENIX, ARIZONA

MAINTENANCE FEE PAYMENT IN LIEU OF ASSESSMENT WORK FOR THE UPCOMING
 ASSESSMENT YEAR BEGINNING SEPTEMBER 1, 2004.

AMC #	CLAIM NAME	COUNTY	CNTY RECORD DATA	TWNSHIP	RANGE	SECTION
11413	Wednesday Hope #4	Yavapai	1015 726	9.5N 10N	2E 2E	20 & 32
48976	Aquarius #1	Yavapai	0801 192	10N	2E	7
48977	Aquarius #3	Yavapai	0801 194	10N	2E	7 & 18
62606	Aquarius #2	Yavapai	1001 437	10N	2E	7
64830	Cat Claw	Yavapai	0912 239	9N	4W	6
74734	Sharon Lee #1	Yavapai	0912 397	11N	1E	35 & 36
74735	Sharon Lee #2	Yavapai	0912 398	11N	1E	35
74736	Sharon Lee #3	Yavapai	0912 399	10N	1E	2
74737	Sharon Lee #4	Yavapai	0912 400	10N	1E	1 & 2
76951	Merciful Heavens #2	Yavapai	0956 72	12N 11N	1W 1W	33 & 4
82213	Bean Bag #1	Yavapai	0965 338	12N	1W	28
89414	Bean Bag #2	Yavapai	1249 413	12N	1W	28
89420	Wolf 1	Yavapai	0961 673	11.5N	1E	31
89421	Wolf 2	Yavapai	0961 674	11.5N	1E	31
89422	Wolf 3	Yavapai	0961 675	11.5N	1E	31
89423	Wolf 4	Yavapai	0961 676	11.5N	1E	31
92803	Goodwin #1	Yavapai	1058 779	12N	1W	28 & 33
95198	Gold Palace I	Yavapai	1256 447-448	12N	1W	19
95199	Gold Palace II	Yavapai	1256 450-451	12N	1W	19
95200	Gold Palace III	Yavapai	1256 453-454	12N	1W	19
95201	Gold Palace IV	Yavapai	1256 456-457	12N	1W	19
95202	Gold Palace V	Yavapai	1256 459-460	12N	1W	19
95203	More Than Lot Of Rock	Yavapai	1256 462-463	12N	1W	19
95204	Lots Of Rock	Yavapai	1256 465-466	12N	1W	19
358378	Hidden Treasure	Yavapai	3633816 4076 796	12N	2W	25, 30, 36
358377	Lucky Strike #1	Yavapai	3633815 4076 795	9N	2E	4
358379	Aquarious Ext. West #1	Yavapai	3633817 4076 797	10N	2E	18
358380	Aquarious Ext. West #2	Yavapai	3633818 4076 798	10N	2E	18
358381	Aquarious Ext. West #3	Yavapai	3633819 4076 799	10N	2E	18
358382	Aquarious Ext. West #4	Yavapai	3633820 4076 800	10N	2E	18


State of Arizona
 County of MARICOPA
 On 8/26/04 JACK ENDRICH personally appeared before me, whom I know personally to be the person who signed the above/attach document, and he/she proved he/she signed it.

The name and address of the owner of the Claims for which this is prepared is:
 Roadrunners Prospectors Club Inc.
 P. O. Box 56804
 Phoenix, AZ 85079

Signature: [Handwritten Signature] (agent) Date: 8/26/04

[Handwritten Signature]
 Notary Public

Residing at [Handwritten Address]
 My commission expires 8/14/07



1 of 4

When recorded mail to:
 Roadrunner Prospectors Club
 P. O. Box 56804
 Phoenix, AZ 85079

RECEIVED
 B.L.M. AZ STATE OFFICE
 2004 AUG 26 A 11: 36
 PHOENIX, ARIZONA

MAINTENANCE FEE PAYMENT IN LIEU OF ASSESSMENT WORK FOR THE UPCOMING
 ASSESSMENT YEAR BEGINNING SEPTEMBER 1, 2004.

AMC #	Claim Name	County	Cty Record Data	Twnshp	Range	Section
126406	La Siesta #2	Maricopa	15049 221-222	7N	3W	30
247112	Sando	Maricopa	85 0559653	7N	3W	28
291104	Cass #2	Maricopa	92 0366284	7N	3W	29
308433	Ocotillo #1	Maricopa	90 0506459	7N	3W	17 & 20
308434	Ocotillo #2	Maricopa	90 0506460	7N	3W	17 & 18
326311	Carrie #1	Maricopa	93 0174157	7N	3W	31
326312	Carrie #2	Maricopa	93 0174158	7N	3W	31
326313	Carrie #3	Maricopa	93 0174160	7N	3W	30
326314	Carrie #4	Maricopa	93 0174159	7N	3W	30
326315	Pennyweight #1	Maricopa	93 0174148	7N	3W	29
326316	Pennyweight #2	Maricopa	93 0174156	7N	3W	29
326319	Pat	Maricopa	93 0174152	7N	3W	31
326322	Double R	Maricopa	93 0174149	6N	4W	12
326323	Jake #1	Maricopa	93 0174147	7N	3W	29
326324	Jake #2	Maricopa	93 0174146	7N	3W	29
326325	Jake #3	Maricopa	93 0174145	7N	3W	29
326326	Ocotillo #3	Maricopa	93 0174155	7N	3W	17
326327	Pilgram #1	Maricopa	93 0174153	7N	3W	31
326772	Range Bull # 1	Maricopa	93 0363063	7N	3W	21
327930	Red Bird # 7	Maricopa	93 0897433	7N	3W	17
327931	Red Bird # 8	Maricopa	93 0897432	7N	3W	20
328302	Red Bird # 9	Maricopa	93 0897431	7N	3W	17
328303	Red Bird # 10	Maricopa	93 0819961	7N	3W	17
328698	Cass #4	Maricopa	93 0885578	7N	3W	29
328699	Cass #5	Maricopa	93 0885577	7N	3W	29
328700	Cass #6	Maricopa	93 0885576	7N	3W	29
328701	Cass #7	Maricopa	93 0885575	7N	3W	29
328702	Cass #8	Maricopa	93 0885574	7N	3W	29
329013	Jake #4	Maricopa	94 0021775	7N	3W	29

29-

The name and address of the owner of the Claims for which this is prepared is:
 Roadrunners Prospectors Club Inc.
 P. O. Box 56804
 Phoenix, AZ 85079

Signature: [Handwritten Signature] (agent) Date: 8/26/04



2 of 2

State of Arizona
 County of Maricopa
 On 8/26/04 Lisa Melendez-Pfeifer personally appeared before me, whom I know personally to be the person who signed the above/attached document, and he/she proved he/she signed it.
 Notary Public
 Residing at Phoenix AZ
 My commission expires 8/4/07

When recorded mail to:
 Roadrunner Prospectors Club
 P. O. Box 56804
 Phoenix, AZ 85079

RECEIVED
 B.L.M. AZ STATE OFFICE
 2004 AUG 26 A 11: 36
 PHOENIX, ARIZONA

MAINTENANCE FEE PAYMENT IN LIEU OF ASSESSMENT WORK FOR THE UPCOMING
 ASSESSMENT YEAR BEGINNING SEPTEMBER 1, 2004.

AMC #	Claim Name	County	Cty Record Data	Twنشp	Range	Section
329020	RR #1	Maricopa	94 0021782	6N	4W	1
329021	RR #2	Maricopa	94 0021783	6N	4W	1
329022	RR #3	Maricopa	94 0021784	6N	4W	1
329023	RR #4	Maricopa	94 0021785	6N	4W	1
329800	Gypsy Moth 1	Maricopa	94 0218517	7N	3W	21
329801	Gypsy Moth 2	Maricopa	94 0218518	7N	3W	21
331233	Red Basin #1	Maricopa	94 0383049	6N	6W	26
333426	La Siesta #1	Maricopa	94 0185054	7N	3W	30
333427	La Siesta #3	Maricopa	94 0185054	7N	3W	30
338207	Seven Grand	Maricopa	98 0139764	7N	4W	25
339964	RR #5	Maricopa	96 0488373	6N	4W	1
339965	RR #6	Maricopa	96 0488374	6N	4W	1
350275	Gold Bug	Maricopa	98 0535738	6N	6W	26
350276	Gold Master	Maricopa	98 0535739	6N	6W	26
350277	Lobo	Maricopa	98 0535741	6N	6W	26
350278	Mine Lab	Maricopa	98 0535740	6N	6W	26
350279	Webster Mine	Maricopa	98 0535742	6N	6W	26
350280	Whistler	Maricopa	98 0535743	6N	6W	26
350281	Wickenburg	Maricopa	98 0535744	6N	6W	26

19



State of Arizona
 County of Maricopa
 On 8/26/04, JACK ENGLISH personally appeared before me, whom I know personally to be the person who signed the above/attached document, and he/she proved he/she signed it.

 Notary Public
 Residing at Phoenix
 My commission expires 8/4/07

The name and address of the owner of the Claims for which this is prepared is:
 Roadrunners Prospectors Club Inc.
 P. O. Box 56804
 Phoenix, AZ 85079

Signature: [Handwritten Signature] (agent) Date: 8/26/04

When recorded mail to:
 Roadrunner Prospectors Club
 P. O. Box 56804
 Phoenix, AZ 85079

RECEIVED
 B.L.M. AZ STATE OFFICE

2004 AUG 26 A 11: 36

PHOENIX, ARIZONA

MAINTENANCE FEE PAYMENT IN LIEU OF ASSESSMENT WORK FOR THE UPCOMING
 ASSESSMENT YEAR BEGINNING SEPTEMBER 1, 2004.

AMC #	CLAIM NAME	COUNTY	CNTY RECORD DATA	TWNSHIP	RANGE	SECTION
258456	Turkey Buzzard #2	Yavapai	1838 872	11N	3E	30
258457	Turkey Buzzard #3	Yavapai	1838 874	11N	3E	30
258458	Turkey Buzzard #4	Yavapai	1838 876	11N	3E	30
300332	Wolf 5	Yavapai	2208 526-527	11.5N	1E	31
300333	Wolf 6	Yavapai	2208 524-525	11N	1E	6
313839	RR Humbug #1	Yavapai	2352 464	8N	1E	31
313840	RR Humbug #2	Yavapai	2352 401	8N	1E	31
314304	Oro De Valenzuela	Yavapai	3436 378-002	11N	1E	14
314631	RR Humbug #3	Yavapai	2360 845	8N	1E	29 & 30 & 31
316493	Aquarius Extension	Yavapai	2402 767	10N	2E	18
321061	Lefty #2	Yavapai	2479 560-561	8N	1E	30
328593	CeeDee #2	Yavapai	2742 961	8N	1W	5
328594	CeeDee #3	Yavapai	2742 963	8N	1W	5
328595	CeeDee #4	Yavapai	2742 965	8N	1W	5
328597	CeeDee #7	Yavapai	2742 969	8N	1W	4
328598	CeeDee #8	Yavapai	2742 971	8N	1W	4
328605	Burro #1	Yavapai	2742 988-989	12N	1W	33
328606	Burro #2	Yavapai	2742 986-978	11N	1W	4
328703	CeeDee #1	Yavapai	2746 703	8N	1W	5
328704	CeeDee #5	Yavapai	2746 705	8N	1W	5
328705	Genes Dream	Yavapai	2746 707-708	9.5N	2E	20 & 21
329318	Mercer's Place	Yavapai	2777 216	11N	1W	4
329388	Bad Luck	Yavapai	2780 912-913	12N	1W	14 & 23
329389	No Luck	Yavapai	2780 914-915	12N	1W	23
329390	Good Luck	Yavapai	2780 916-917	12N	1W	23 & 24
329391	Great Luck	Yavapai	2780 918-919	12N	1W	24
329392	Clinton	Yavapai	2780 920-921	12N 12N	1W 2W	30 & 25
329393	Clyde	Yavapai	2780 922-923	12N 12N	1W 2W	30 & 25
329394	Bonny	Yavapai	2780 924-925	2N	1W	30

29-


State of Arizona
 County of MARICOPA
 On 8/26/04, ACKENBRIGHT personally appeared
 before me, whom I know personally to be the person who signed the above/attached
 document, and he/she proved he/she signed it.

[Signature]
 Notary Public
 Residing at Phoenix AZ
 My commission expires 8/4/07

The name and address of the owner of the Claims for which this is prepared is:
 Roadrunners Prospectors Club Inc.
 P. O. Box 56804
 Phoenix, AZ 85079

Signature: *[Signature]* (agent) Date: 8/26/04

2 OF 4



When recorded mail to:
 Roadrunner Prospectors Club
 P. O. Box 56804
 Phoenix, AZ 85079

RECEIVED
 B.L.M. AZ STATE OFFICE

2004 AUG 26 A 11:36

PHOENIX, ARIZONA

MAINTENANCE FEE PAYMENT IN LIEU OF ASSESSMENT WORK FOR THE UPCOMING
 ASSESSMENT YEAR BEGINNING SEPTEMBER 1, 2004.

AMC #	CLAIM NAME	COUNTY	CNTY RECORD DATA	TWNSHIP	RANGE	SECTION
336288	Brave #1	Yavapai	3124 365-366	10N	2W	6
336289	Brave #2	Yavapai	3124 367-368	10N	2W	6
336290	Brave #3	Yavapai	3124 369-370	10N	2W	6
336291	Brave #4	Yavapai	3124 371-372	10N	2W	6
344338	Ambush Canyon	Yavapai	3353 481-482	7N	2W	10
344340	Hold-up Creek	Yavapai	3353 485-486	7N	2W	10
344342	Kathi's Place	Yavapai	3353 489-490	7N	2W	11
344343	Tres Creeks	Yavapai	3353 491-492	7N	2W	10
355930	Leave No Holes #1	Yavapai	3892 472	9N	5W	12
355931	Leave No Holes #2	Yavapai	3892 471	9N	5W	12
355932	Leave No Holes #3	Yavapai	3892 470	9N	5W	13
355933	Leave No Holes #4	Yavapai	3892 469	9N	5W	13
356703	Bitter Creek Flats	Yavapai	3353 473-474	7N	2W	11
356382	Ducbill #1	Yavapai	27429 1402 63-64	12N	1W	17
356383	Ducbill#2	Yavapai	27430 1402 65	12N	1W	17
357886	Black	Yavapai	4039 543	9N	2E	21
357887	Canyon	Yavapai	4039 544	9N	2E	21
357888	Gold	Yavapai	4039 545	9N	2E	21
313473	Patriot #1	Yavapai	2347 704-705	11N	1W	4
313474	Patriot #2	Yavapai	2347 706-707	11N	1W	3 & 4
313475	Patriot #3	Yavapai	2347 708-709	11N	1W	3
313476	Patriot #4	Yavapai	2347 710-711	11N	1W	3
313477	Patriot #5	Yavapai	2347 712-713	11N	1W	3
357837	Karen Lynn	Yavapai	4039 541-542	9N	4W	6
350905	Devils Nest AU 3	Yavapai	3620 58-59	10N 9N	4W 4W	31 & 6
350906	Devils Nest AU 7	Yavapai	3620 63-64	9N	4W	6
350907	Devils Nest AU 9	Yavapai	3620 60-61	9N	4W	6
350910	Devils Nest AU 12	Yavapai	3620 62-63	9N	4W	6

28


The name and address of the owner of the Claims for which this is prepared is:
 Roadrunners Prospectors Club Inc.
 P. O. Box 56804
 Phoenix, AZ 85079

Signature: [Handwritten Signature] (agent) Date: 8/26/04

4 of 4

State of Arizona
 County of MARICOPA
 On 8/26/04, ACK ENGBRECHT personally appeared
 before me whom I know personally to be the person who signed the above/attached
 document, and he/she proved he/she signed it.

[Handwritten Signature]
 Notary Public
 Residing at [Handwritten Address]
 My commission expires 8/4/07



When recorded mail to:
 Roadrunner Prospectors Club
 P. O. Box 56804
 Phoenix, AZ 85079

RECEIVED
 B.L.M. AZ STATE OFFICE
 2004 AUG 25 A 11: 36
 PHOENIX, ARIZONA

MAINTENANCE FEE PAYMENT IN LIEU OF ASSESSMENT WORK FOR THE UPCOMING
 ASSESSMENT YEAR BEGINNING SEPTEMBER 1, 2004.

AMC #	Claim Name	County	Cty Record Data	Twnshp	Range	Section
36282	Bedrock #1	Gila	340 453-454	1N	13E	11
36283	Bedrock #2	Gila	598 690-691	1N	13E	11
127666	Diamond #1	Gila	598 692-693	1N	13E	14
127667	Diamond #2	Gila	598 690-691	1N	13E	14
127668	Diamond #3	Gila	598 694-695	1N	13E	11
127669	Diamond #4	Gila	529 222-223	1N	13E	2
211542	The Gamble	Gila	601 997-998	1N	13E	11



State of Arizona
 County of MARICOPA
 On 8/26/04 Jack Ewert personally appeared before me, whom I know personally to be the person who signed the above/attached document, and he/she proved he/she signed it.

Lisa Melendez-Pfeifer
 Notary Public
 Residing at Phoenix AZ
 My commission expires 8/4/07

The name and address of the owner of the Claims for which this is prepared is:
 Roadrunners Prospectors Club Inc.
 P. O. Box 56804
 Phoenix, AZ 85079


Signature: *Jack Ewert* (agent) Date: 8/26/04
 1 OF 1

When recorded mail to:
Roadrunner Prospectors Club
P. O. Box 56804
Phoenix, AZ 85079

RECEIVED
M. AZ STATE OFFICE
2004 AUG 26 A 11:36
PHOENIX, ARIZONA

MAINTENANCE FEE PAYMENT IN LIEU OF ASSESSMENT WORK FOR THE UPCOMING
ASSESSMENT YEAR BEGINNING SEPTEMBER 1, 2004.

AMC #	Claim Name	County	Cty Recording Data	Twncshp	Range	Section
347608	Johnnie Lee	Pima	10610 574	19 S	16E	28
347609	Tom's Place	Pima	10610 578	19 S	16E	28



State of Arizona
County of PIXA
On 8/26/04, Jack Engelhardt personally appeared before me, whom I know personally to be the person who signed the above/attached document, and he/she proved he/she signed it.
Lisa Melendez-Pfeifer
Notary Public
Residing at PIX-AZ
My commission expires 8/4/07

The name and address of the owner of the Claims for which this is prepared is:
Roadrunners Prospectors Club Inc.
P. O. Box 56804
Phoenix, AZ 85079

Signature: Jack Engelhardt (agent) Date: 8/26/04
1 OF 1

When recorded mail to:
 Roadrunner Prospectors Club
 P. O. Box 56804
 Phoenix, AZ 85079

RECEIVED
 B.L.M. AZ STATE OFFICE
 2004 AUG 26 A 11:37
 PHOENIX, ARIZONA

MAINTENANCE FEE PAYMENT IN LIEU OF ASSESSMENT WORK FOR THE UPCOMING
 ASSESSMENT YEAR BEGINNING SEPTEMBER 1, 2004.

AMC #	Claim Name	County	Cnty Record Data	Twnshp	Range	Section
38911	Diablo Placer	LaPaz	1089 958-959	4N	20W	24 & 25
232554	Megan Rose	LaPaz	85 16	4N	20W	26
248830	Sleeper	LaPaz	86 102	4N	20W	26
248832	Downstream	LaPaz	86 0567	4N	20W	26
259813	D6 Placer	LaPaz	86 4195	4N	20W	26
259814	Eastside Placed	LaPaz	86 4196	4N	20W	23
259815	Freeway Placer	LaPaz	86 4179	4N	20W	25
292017	C-6 Placer	LaPaz	86 6719	4N	20W	23
292924	CD7 Placer	LaPaz	86 6943	4N	20W	14,15,23

9



State of Arizona
 County of ~~Maricopa~~
 On 8/26/04 JACK ENGBRECHT personally appeared before me, whom I know personally to be the person who signed the above/attached document, and he/she proved he/she signed it.

 Notary Public
 Residing at Phoenix AZ
 MY COMMISSION EXPIRES 8/4/07

The name and address of the owner of the Claims for which this is prepared is:
 Roadrunners Prospectors Club Inc.
 P. O. Box 56804
 Phoenix, AZ 85079

Signature: [Handwritten Signature] (agent) Date: 8/26/04
 10F1

When recorded mail to:
 Roadrunner Prospectors Club
 P. O. Box 56804
 Phoenix, AZ 85079

RECEIVED
 B.L.M. AZ STATE OFFICE
 2004 AUG 26 A 11: 36
 PHOENIX, ARIZONA

MAINTENANCE FEE PAYMENT IN LIEU OF ASSESSMENT WORK FOR THE UPCOMING
 ASSESSMENT YEAR BEGINNING SEPTEMBER 1, 2004.

AMC #	Claim Name	County	Cnty Rec. Data	Twncshp	Range	Section
326754	Keystone #1	Pinal	1922 836	5S	15E	4
326757	Keystone #4	Pinal	1922 842	5S	15E	4
326758	Keystone #5	Pinal	1922 844	5S	15E	4
326760	Keystone #7	Pinal	1922 848	5S	15E	4
326761	Keystone #8	Pinal	1922 850	5S	15E	4
326762	Keystone #9	Pinal	1922 852	5S	15E	4
326764	Keystone #11	Pinal	1922 856	5S	15E	4
326765	Keystone #12	Pinal	1922 858	5S	15E	4



State of Arizona
 County of Maricopa
 On 8/26/04, LISA MELENDEZ-PFEIFER personally appeared before me, whom I know personally to be the person who signed the above/attached document, and he/she proved he/she signed it.

Lisa Melendez-Pfeifer
 Notary Public
 Residing at PHX AZ
 My commission expires 8/4/07

The name and address of the owner of the Claims for which this is prepared is:
 Roadrunners Prospectors Club Inc.
 P. O. Box 56804
 Phoenix, AZ 85079

Signature: *[Signature]* (agent) Date: 8/26/04

1 OF 1

United States Department of the Interior
Bureau of Land Management
 BUSINESS & SUPPORT SVCS DIV
 222 N CENTRAL AVE
 PHOENIX, AZ 85004 -2203
 Phone: (602) 417-9200

Receipt	
No:	938276

Transaction #: 972611	
Date of Transaction: 08/26/2004	
CUSTOMER:	ROADRUNNER PROSPTRS BOX 56804 PHOENIX, AZ 85079

LINE #	QTY	DESCRIPTION	REMARKS	UNIT PRICE	TOTAL
1	1.00	LOCATABLE MINERALS / MINING CLAIMS-NOT NEW-UNADJUD, ONE AUTH NO. ONLY / MINING CLAIM MONEY RECEIVED (455) CASES: AMC326754/\$23875.00	MAIN 2005 (191) ✓	- n/a -	23875.00
TOTAL:					\$23,875.00 ✓

PAYMENT INFORMATION			
1	AMOUNT	\$23,875.00	POSTMARKED: N/A
	TYPE	CHECK	RECEIVED: 08/26/2004
	CHECK NO	5409	
	NAME	ROADRUNNER PROSPTRS BOX 56804 PHOENIX AZ 85079	

REMARKS
PAID \$125 ON DDA FROM THIS CHECK.

This receipt was generated by the automated BLM Collections and Billing System and is a paper representation of a portion of the official electronic record contained therein.

LEAD FILE # (s): 11413; 36282; 38911; 48976; 62606; 64830; 74734; 76950; 82212; 89414; 92803; 95198; 96051; 102389; 112605; 126405; 126534; 127666; 129334; 130488; 142355; 157621; 170911; 174224; 191670; 196365; 211542; 232554; 235841; 236096; 244561; 247112; 248793; 254410; 258455; 259812; 291104; 292017; 292924; 300332; 308433; 313473; 313836; 314304; 314626; 316493; 321061; 326311; 326754; 327930; 328302; 328593; 328689; 329013; 329318; 329388; 329800; 331232; 333426; 336288; 338207; 339964; 344338; 347608; 350275; 350903; 355930; 356380; 356703; 357837; 357886

AMC NUMBER (S)	AMOUNT	LEAD FILE NUMBER
11413	100	11413
36282-36283	200	36282
38911	100	38911
48976-48977	200	48976
62606	100	62606
64830	100	64830
74734-74737	400	74734
76951	100	76950
82213	100	82212
89414	100	89414
89420-89423	400	89414
92803	100	92803
95198-95205	800	95198
96051-96053	300	96051
102389	100	102389
112605-112606	200	112605
126406	100	126405
126534-126538	500	126534
127666-127669	400	127666
129334	100	129334
130489	100	130488
142356	100	142355
157621	100	157621
170911	100	170911
174224-174225	200	174224
191670-191671	200	191670
196365	100	196365
SUB TOTAL:	5400.00	Continued on Page # 2

ENTERED INTO COMPUTER
9/24/03

TED ✓

AMC NUMBER (S)	AMOUNT	LEAD FILE NUMBER
211542	100	211542
232554	100	232554
235841-235842	200	235841
236096	100	236096
244561	100	244561
247112	100	247112
248830	100	248793
248832	100	248793
254410-254412	300	254410
258455-258458	400	258455
259813-259815	300	259812
291104	100	291104
292017	100	292017
292924	100	292924
300332-300333	200	300332
308433-308434	200	308433
313473-313477	500	313473
313839-313840	200	313836
314304	100	314304
314631	100	314626
316493	100	316493
321061	100	321061
326311-326316	600	326311
326319	100	326311
326322-326327	600	326311
326754-326772	1900	326754
327930-327931	200	327930
SUB TOTAL:	7100.00	Continued on Page # 3

ENTERED INTO COMPUTER
 9/24/03 PB

AMC NUMBER (S)	AMOUNT	LEAD FILE NUMBER
328302-328303	200	328302
328593-328595	300	328593
328597-328598	200	328593
328605-328606	200	328593
328698-328705	800	328689
329013	100	329013
329020-329023	400	329013
329318	100	329318
329388-329394	700	329388
329800-329801	200	329800
331233	100	331232
333426-333427	200	333426
336288-336291	400	336288
338207	100	338207
339964-339965	200	339964
344338	100	344338
344340	100	344338
344342-344343	200	344338
347608-347609	200	347608
350275-350281	700	350275
350905-350907	300	350903
350910	100	350903
355930-355933	400	355930
356382-356383	200	356380
356703	100	356703
357837	100	357837
357886-357888	300	357886
SUB TOTAL	7000.00	
GRAND TOTAL:	\$19,500.00	

ENTERED INTO COMPUTER
 9/24/2003


When recorded mail to:
 Roadrunner Prospector's Club
 P.O. Box 56804
 Phoenix, AZ 85072003
 RECEIVED
 MARICOPA COUNTY STATE OFFICE
 AUG 27 P 12:50

PHOENIX, ARIZONA

MAINTENANCE FEE PAYMENT IN LIEU OF ASSESSMENT WORK FOR THE UPCOMING
 ASSESSMENT YEAR BEGINNING SEPTEMBER 1, 2003.

AMC #	Claim Name	County	Cty Recording Data	Twncshp	Range	Section
126406	La Siesta #2	Maricopa	15049 221-222	7N	3W	30
247112	Sando	Maricopa	85 0559653	7N	3W	28
291104	Cass #2	Maricopa	92 0366284	7N	3W	29
308433	Ocotillo #1	Maricopa	90 0506459	7N	3W	17, 20
308434	Ocotillo #2	Maricopa	90 0506460	7N	3W	17, 18
326311	Carrie #1	Maricopa	93 0174157	7N	3W	31
326312	Carrie #2	Maricopa	93 0174158	7N	3W	31
326313	Carrie #3	Maricopa	93 0174160	7N	3W	30
326314	Carrie #4	Maricopa	93 0174159	7N	3W	30
326315	Pennyweight #1	Maricopa	93 0174148	7N	3W	29
326316	Pennyweight #2	Maricopa	93 0174156	7N	3W	29
326319	Pat	Maricopa	93 0174152	7N	3W	31
326322	Double R	Maricopa	93 0174149	6N	4W	12
326323	Jake #1	Maricopa	93 0174147	7N	3W	29
326324	Jake #2	Maricopa	93 0174146	7N	3W	29
326325	Jake #3	Maricopa	93 0174145	7N	3W	29
326326	Ocotillo #3	Maricopa	93 0174155	7N	3W	17
326327	Pilgram #1	Maricopa	93 0174153	7N	3W	31
326772	Range Bull # 1	Maricopa	93 0363063	7N	3W	21
327930	Red Bird # 7	Maricopa	93 0897433	7N	3W	17
327931	Red Bird # 8	Maricopa	93 0897432	7N	3W	20
328302	Red Bird # 9	Maricopa	93 0897431	7N	3W	17
328303	Red Bird # 10	Maricopa	93 0819961	7N	3W	17
328698	Cass #4	Maricopa	93 0885578	7N	3W	29
328699	Cass #5	Maricopa	93 0885577	7N	3W	29
328700	Cass #6	Maricopa	93 0885576	7N	3W	29
328701	Cass #7	Maricopa	93 0885575	7N	3W	29
328702	Cass #8	Maricopa	93 0885574	7N	3W	29
329013	Jake #4	Maricopa	94 0021775	7N	3W	29

29



The name and address of the owner of the claims for which this is prepared is:
 Roadrunner Prospector's Club Inc.
 P.O. Box 56804
 Phoenix, AZ 85079

Signature: *Jack Engbrecht* (agent) Date: *8/27/03*

1 of 2

ENTERED INTO COMPUTER

9/24/2003 PB

State of Arizona
 County of MARICOPA
 On AUGUST 27, 2003 JACK ENGBRECHT personally appeared before me, whom I know personally to be the person who signed the above/attached document, and he/she proved he/she signed it.
[Signature]
 Notary Public
 Residing at PHOENIX, AZ
 My commission expires JULY 29, 2006

When recorded mail to:
 Roadrunner Prospector's Club M. AZ STATE OFFICE
 P.O. Box 56804
 Phoenix, AZ 85079

RECEIVED
 2003 AUG 27 P 2:54

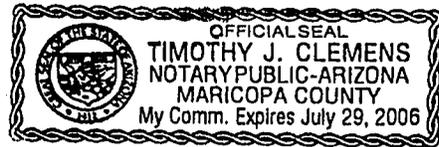
PHOENIX, ARIZONA

MAINTENANCE FEE PAYMENT IN LIEU OF ASSESSMENT WORK FOR THE UPCOMING
 ASSESSMENT YEAR BEGINNING SEPTEMBER 1, 2003.

AMC #	CLAIM NAME	COUNTY	CTY RECORD DATA	TWN	RNG	SEC
329020	RR #1	Maricopa	94 0021782	6N	4W	1
329021	RR #2	Maricopa	94 0021783	6N	4W	1
329022	RR #3	Maricopa	94 0021784	6N	4W	1
329023	RR #4	Maricopa	94 0021785	6N	4W	1
329800	Gypsy Moth 1	Maricopa	94 0218517	7N	3W	21
329801	Gypsy Moth 2	Maricopa	94 0218518	7N	3W	21
331233	Red Basin #1	Maricopa	94 0383049	6N	6W	26
333426	La Siesta #1	Maricopa	94 0185054	7N	3W	30
333427	La Siesta #3	Maricopa	94 0185054	7N	3W	30
338207	Seven Grand	Maricopa	98 0139764	7N	4W	25
339964	RR #5	Maricopa	96 0488373	6N	4W	1
339965	RR #6	Maricopa	96 0488374	6N	4W	1
350275	Gold Bug	Maricopa	98 0535738	6N	6W	26
350276	Gold Master	Maricopa	98 0535739	6N	6W	26
350277	Lobo	Maricopa	98 0535741	6N	6W	26
350278	Mine Lab	Maricopa	98 0535740	6N	6W	26
350279	Webster Mine	Maricopa	98 0535742	6N	6W	26
350280	Whistler	Maricopa	98 0535743	6N	6W	26
350281	Wickenburg	Maricopa	98 0535744	6N	6W	26

19

ENTERED INTO COMPUTER
 9/24/2003 PB



The name and address of the owner of the Claims for which this is prepared is :
 Roadrunner Prospector's Club Inc.
 P.O. Box 56804
 Phoenix, AZ 85079

State of Arizona
 County of MARICOPA
 On AUGUST 27, 2003 JACK ENGELHART personally appeared before me, whom I know personally to be the person who signed the above/attached document, and he/she proved he/she signed it.
 Notary Public
 Residing at PHOENIX, AZ
 My commission expires JULY 29, 2006

Signature: [Handwritten Signature] (agent) Date: 8/28/03

When recorded mail to:

Roadrunner Prospector's Club Inc.
P.O. Box 56804
Phoenix, AZ 85079

RECEIVED
MARICOPA STATE OFFICE
2003 AUG 27 P 12: 50

PHOENIX, ARIZONA


MAINTENANCE FEE PAYMENT IN LIEU OF ASSESSMENT WORK FOR THE UPCOMING
ASSESSMENT YEAR BEGINNING SEPTEMBER 1, 2003.

AMC #	CLAIM NAME	COUNTY	CTY RECORD DATA	TWNSHP	RANGE	SECTION
11413	Wednesday Hope #4	Yavapai	1015 726	9.5N 10N	2E 2E	20 & 32
48976	Aquarius #1	Yavapai	0801 192	10N	2E	7
48977	Aquarius #3	Yavapai	0801 194	10N	2E	7 & 18
62606	Aquarius #2	Yavapai	1001 437	10N	2E	7
64830	Cat Claw	Yavapai	0912 239	9N	4W	6
74734	Sharon Lee #1	Yavapai	0912 397	11N	1E	35 & 36
74735	Sharon Lee #2	Yavapai	0912 398	11N	1E	35
74736	Sharon Lee #3	Yavapai	0912 399	10N	1E	2
74737	Sharon Lee #4	Yavapai	0912 400	10N	1E	1 & 2
76951	Merciful Heavens #2	Yavapai	0956 72	12N 11N	1W 1W	33 & 4
82213	Bean Bag #1	Yavapai	0965 338	12N	1W	28
89414	Bean Bag #2	Yavapai	1249 413	12N	1W	28
89420	Wolf 1	Yavapai	0961 673	11.5N	1E	31
89421	Wolf 2	Yavapai	0961 674	11.5N	1E	31
89422	Wolf 3	Yavapai	0961 675	11.5N	1E	31
89423	Wolf 4	Yavapai	0961 676	11.5N	1E	31
92803	Goodwin #1	Yavapai	1058 779	12N	1W	28 & 33
95198	Gold Palace I	Yavapai	1256 447-448	12N	1W	19
95199	Gold Palace II	Yavapai	1256 450-451	12N	1W	19
95200	Gold Palace III	Yavapai	1256 453-454	12N	1W	19
95201	Gold Palace IV	Yavapai	1256 456-457	12N	1W	19
95202	Gold Palace V	Yavapai	1256 459-460	12N	1W	19
95203	More Than Lot Of Rock	Yavapai	1256 462-463	12N	1W	19
95204	Lots Of Rock	Yavapai	1256 465-466	12N	1W	19

24

ENTERED INTO COMPUTER

9/24/2003 PB



State of Arizona

County of MARICOPA

On AUGUST 27, 2003 JACIE ENGBRECHT personally appeared before me, whom I know personally to be the person who signed the above/attach document, and he/she proved he/she signed it.

[Signature]
Notary Public

Residing at PHOENIX, AZ

My commission expires JULY 29, 2006

The name and address of the owner of the Claims for which this is prepared is :

Roadrunner Prospector's Club Inc.
P.O. Box 56804
Phoenix, AZ 85079

Signature: *[Signature]* (agent) Date: 8/27/03
1 of 4

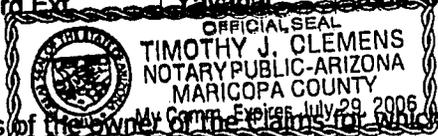
When recorded mail to: **RECEIVED**
BLM AZ STATE OFFICE
 Roadrunner Prospector's Club
 P.O. Box 56804
 Phoenix, AZ 85079 **AUG 27 P 12: 54**

PHOENIX, ARIZONA

MAINTENANCE FEE PAYMENT IN LIEU OF ASSESSMENT WORK FOR THE UPCOMING
 ASSESSMENT YEAR BEGINNING SEPTEMBER 1, 2003.

AMC #	CLAIM NAME	COUNTY	CTY RECORD DATA	TWNSHP	RANGE	SECTION
95205	Gold Palace VIII	Yavapai	1256 468-469	12N	1W	30
96051	JDR 1	Yavapai	1267 825-826	12.5N	2W	21
96052	JDR 2	Yavapai	1267 827-828	12.5N	2W	21
96053	JDR 3	Yavapai	1267 829-830	12.5 13N	2W 2W	21 & 33
102389	Mandella 2 & 3	Yavapai	1293 289-290	10N	2E	30
112605	Laura Kay #1	Yavapai	1331 563-565	10N	1E	12 & 13
112606	Janet Lynn #2	Yavapai	1331 561	10N	1E	12 & 13
126534	Mandella 6	Yavapai	1371 335-336	10N	2E	31
126535	Mandella 7	Yavapai	1437 985	10N	2E	30
126536	Mandella 8	Yavapai	1371 339-340	10N	2E	30
126537	Mandella 9	Yavapai	1371 341-342	10N	2E	30
126538	Mandella 10	Yavapai	1371 343-344	10N	2E	31
129334	Mandella 12	Yavapai	1376 706-708	10N	2E	30
130489	Protecto #2	Yavapai	1381 826-827	12N	1W	33
142356	Donkey Mine #4	Yavapai	1422 292-293	12N	1W	33
157621	Mandella 14	Yavapai	1436 981-982	10N	2E	30
170911	Wednesday Hope #1	Yavapai	1467 691	10N	2E	31
174224	Big Rock #1	Yavapai	1469 76-77	12N	1W	12 & 11
174225	Big Rock #2	Yavapai	1469 78-79	12N	1W	10
191670	Roadrunner #1	Yavapai	1514 754-755	12.5N	1W	25
191671	Roadrunner #2	Yavapai	1514 756-757	12.5N	1W	25
196365	Turkey Buzzard #1	Yavapai	1529 712	11N	3E	30
235841	Betty 4	Yavapai	1713 778	12N	1W	14
235842	Betty 5	Yavapai	1713 780	12N	1W	14
236096	Gary's Place #1A	Yavapai	1714 194	12N	1W	14
244561	Gold Dust #2	Yavapai	1781 512	11N	3E	30
254410	JackAss	Yavapai	20570	11N	1E	34 & 35
254411	Hinny	Yavapai	20571	11N	1E	34
254412	Jenny	Yavapai	20569	11N	1E	34
258455	Turkey Buzzard Ext	Yavapai	1838-870	11N	3E	30

30



The name and address of the owner of the claims for which this is prepared is:
 Roadrunner Prospector's Club Inc.
 P.O. Box 56804
 Phoenix, AZ 85079

Signature: *[Signature]* (agent) Date: *8/27/03*

ENTERED INTO COMPUTER 2 of 4
 9/24/2003 PB

State of Arizona
 County of MARICOPA
 On AUGUST 27, 2003 JACK ENG-BRECHT personally appeared
 I know personally to be the person who signed the above/atta
 document, and he/she proved he/she signed it.
[Signature]
 Residing at PHOENIX, AZ
 My commission expires JULY 29, 2006


When recorded mail to:
 Roadrunner Prospector's Club
 P.O. Box 56804
 Phoenix, AZ 85079

RECEIVED
 D.L.M. AZ STATE OFFICE
 2003 AUG 27 12:54
 PHOENIX, ARIZONA

MAINTENANCE FEE PAYMENT IN LIEU OF ASSESSMENT WORK FOR THE UPCOMING
 ASSESSMENT YEAR BEGINNING SEPTEMBER 1, 2003.

AMC #	CLAIM NAME	COUNTY	CTY RECORD DATA	TWNSHP	RANGE	SECTION
258456	Turkey Buzzard #2	Yavapai	1838 872	11N	3E	30
258457	Turkey Buzzard #3	Yavapai	1838 874	11N	3E	30
258458	Turkey Buzzard #4	Yavapai	1838 876	11N	3E	30
300332	Wolf 5	Yavapai	2208 526-527	11.5N	1E	31
300333	Wolf 6	Yavapai	2208 524-525	11N	1E	6
313839	RR Humbug #1	Yavapai	2352 464	8N	1E	31
313840	RR Humbug #2	Yavapai	2352 401	8N	1E	31
314304	Oro De Valenzuela	Yavapai	3436 378-002	11N	1E	14
314631	RR Humbug #3	Yavapai	2360 845	8N	1E	29 & 30 & 31
316493	Aquarius Extension	Yavapai	2402 767	10N	2E	18
321061	Lefty #2	Yavapai	2479 560-561	8N	1E	30
328593	CeeDee #2	Yavapai	2742 961	8N	1W	5
328594	CeeDee #3	Yavapai	2742 963	8N	1W	5
328595	CeeDee #4	Yavapai	2742 965	8N	1W	5
328597	CeeDee #7	Yavapai	2742 969	8N	1W	4
328598	CeeDee #8	Yavapai	2742 971	8N	1W	4
328605	Burro #1	Yavapai	2742 988-989	12N	1W	33
328606	Burro #2	Yavapai	2742 986-978	11N	1W	4
328703	CeeDee #1	Yavapai	2746 703	8N	1W	5
328704	CeeDee #5	Yavapai	2746 705	8N	1W	5
328705	Genes Dream	Yavapai	2746 707-708	9.5N	2E	20 & 21
329318	Mercer's Place	Yavapai	2777 216	11N	1W	4
329388	Bad Luck	Yavapai	2780 912-913	12N	1W	14 & 23
329389	No Luck	Yavapai	2780 914-915	12N	1W	23
329390	Good Luck	Yavapai	2780 916-917	12N	1W	23 & 24
329391	Great Luck	Yavapai	2780 918-919	12N	1W	24
329392	Clinton	Yavapai	2780 920-921	12N 12N	1W 2W	30 & 25
329393	Clyde	Yavapai	2780 922-923	12N 12N	1W 2W	30 & 25
329394	Bonny	Yavapai	2780 924-925	2N	1W	30

29



ENTERED INTO COMPUTER

9/24/2003 PB

The name and address of the owner of the Claims for which this is prepared is:
 Roadrunner Prospector's Club Inc.
 P.O. Box 56804
 Phoenix, AZ 85079

Signature: *Jack Engbrecht* (agent) Date: *8/27/03*

3 of 4

State of Arizona
 County of MARICOPA
 On AUGUST 27, 2003 JACK ENGBRECHT personally appeared before me, whom I know personally to be the person who signed the above/attached document, and he/she proved he/she signed it.
 Signature: *Jack Engbrecht*
 Notary Public
 Residing at PHOENIX, AZ
 My commission expires July 29, 2006

When recorded mail to:
 Roadrunner Prospector's Club
 P.O. Box 56804
 Phoenix, AZ 85079

RECEIVED
 D.L.M. AZ STATE OFFICE

2003 AUG 27 P 12: 54

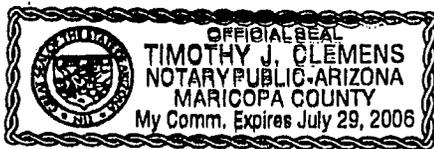
PHOENIX, ARIZONA

MAINTENANCE FEE PAYMENT IN LIEU OF ASSESSMENT WORK FOR THE UPCOMING
 ASSESSMENT YEAR BEGINNING SEPTEMBER 1, 2003.

AMC #	CLAIM NAME	COUNTY	CTY RECORD DATA	TWNSHP	RANGE	SECTION
336288	Brave #1	Yavapai	3124 365-366	10N	2W	6
336289	Brave #2	Yavapai	3124 367-368	10N	2W	6
336290	Brave #3	Yavapai	3124 369-370	10N	2W	6
336291	Brave #4	Yavapai	3124 371-372	10N	2W	6
344338	Ambush Canyon	Yavapai	3353 481-482	7N	2W	10
344340	Hold-up Creek	Yavapai	3353 485-486	7N	2W	10
344342	Kathi's Place	Yavapai	3353 489-490	7N	2W	11
344343	Tres Creeks	Yavapai	3353 491-492	7N	2W	10
355930	Leave No Holes #1	Yavapai	3892 472	9N	5W	12
355931	Leave No Holes #2	Yavapai	3892 471	9N	5W	12
355932	Leave No Holes #3	Yavapai	3892 470	9N	5W	13
355933	Leave No Holes #4	Yavapai	3892 469	9N	5W	13
356703	Bitter Creek Flats	Yavapai	3353 473-474	7N	2W	11
356382	Ducbill #1	Yavapai	27429 1402 63-64	12N	1W	17
356383	Ducbill#2	Yavapai	27430 1402 65	12N	1W	17
357886	Black	Yavapai	4039 543	9N	2E	21
357887	Canyon	Yavapai	4039 544	9N	2E	21
357888	Gold	Yavapai	4039 545	9N	2E	21
313473	Patriot #1	Yavapai	2347 704-705	11N	1W	4
313474	Patriot #2	Yavapai	2347 706-707	11N	1W	3 & 4
313475	Patriot #3	Yavapai	2347 708-709	11N	1W	3
313476	Patriot #4	Yavapai	2347 710-711	11N	1W	3
313477	Patriot #5	Yavapai	2347 712-713	11N	1W	3
357837	Karen Lynn	Yavapai	4039 541-542	9N	4W	6
350905	Devils Nest AU 3	Yavapai	3620 58-59	10N 9N	4W 4W	31 & 6
350906	Devils Nest AU 7	Yavapai	3620 63-64	9N	4W	6
350907	Devils Nest AU 9	Yavapai	3620 60-61	9N	4W	6
350910	Devils Nest AU 12	Yavapai	3620 62-63	9N	4W	6

28

ENTERED INTO COMPUTER
 9/24/2003 PB



The name and address of the owner of the Claims for which this is prepared is:
 Roadrunner Prospector's Club Inc.
 P.O. Box 56804
 Phoenix, AZ 85079

Signature: *[Handwritten Signature]* (agent) Date: *8/27/03*
 4 of 4

State of Arizona
 County of MARICOPA
 I, AUGUST 27, 2003 JACK ENGBRECHT
 before me, whom I know personally to be the person who signed the above/attached document, and he/she proved he/she signed it.
 Notary Public
 Residing at PHOENIX, AZ
 My commission expires JULY 29, 2006

When recorded mail to:
 Roadrunner Prospector's Club
 P.O. Box 56804
 Phoenix, AZ 85079

RECEIVED
 P.M. AZ STATE OFFICE

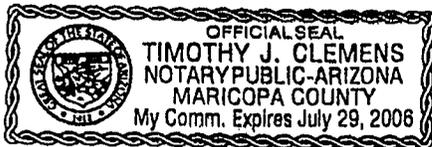
2003 AUG 27 P 12: 54

PHOENIX, ARIZONA

MAINTENANCE FEE PAYMENT IN LIEU OF ASSESSMENT WORK FOR THE UPCOMING
 ASSESSMENT YEAR BEGINNING SEPTEMBER 1, 2003.

AMC #	Claim Name	County	County Recording Data	Township	Range	Section
326754	Keystone #1	Pinal	1922 836	5S	15E	4
326755	Keystone #2	Pinal	1922 838	5S	15E	4
326756	Keystone #3	Pinal	1922 840	5S	15E	4
326757	Keystone #4	Pinal	1922 842	5S	15E	4
326758	Keystone #5	Pinal	1922 844	5S	15E	4
326759	Keystone #6	Pinal	1922 846	5S	15E	4
326760	Keystone #7	Pinal	1922 848	5S	15E	4
326761	Keystone #8	Pinal	1922 850	5S	15E	4
326762	Keystone #9	Pinal	1922 852	5S	15E	4
326763	Keystone #10	Pinal	1922 854	5S	15E	4
326764	Keystone #11	Pinal	1922 856	5S	15E	4
326765	Keystone #12	Pinal	1922 858	5S	15E	4
326766	Keystone #13	Pinal	1922 860	5S	15E	4
326767	Keystone #14	Pinal	1922 862	5S	15E	4
326768	Keystone #15	Pinal	1922 864	4S	15E	33
326769	Keystone #16	Pinal	1922 866	4S	15E	33
326770	Keystone #17	Pinal	1922 868	4S	15E	33
326771	Keystone #18	Pinal	1922 870	4S	15E	33

18



State of Arizona
 County of MARICOPA
 On AUGUST 27, 2003 JACK ENGBRECHT personally appeared before me, whom I know personally to be the person who signed the above/attached document, and he/she proved he/she signed it.

 Notary Public
 Residing at PHOENIX, AZ
 My commission expires JULY 29, 2006

The name and address of the owner of the Claims for which this is prepared is

Roadrunner Prospector's Club Inc.
 P.O. Box 56804
 Phoenix, AZ 85079

Signature: [Handwritten Signature] (agent) Date: 8/27/03

ENTERED INTO COMPUTER
 9/24/2003 PB

When recorded mail to:
 Roadrunner Prospector's Club
 P.O. Box 56804
 Phoenix, AZ 85079

RECEIVED
 B.L.M. AZ STATE OFFICE


2003 AUG 27 P 12: 54

PHOENIX, ARIZONA

MAINTENANCE FEE PAYMENT IN LIEU OF ASSESSMENT WORK FOR THE UPCOMING
 ASSESSMENT YEAR BEGINNING SEPTEMBER 1, 2003.

AMC #	Claim Name	County	County Recording Data	Township	Range	Section
38911	Diablo Placer	LaPaz	1089 958-959	4N	20W	24,25
232554	Megan Rose	LaPaz	85 16	4N	20W	26
248830	Sleeper	LaPaz	86 102	4N	20W	26
248832	Downstream	LaPaz	86 0567	4N	20W	26
259813	D6 Placer	LaPaz	86 4195	4N	20W	26
259814	Eastside Placed	LaPaz	86 4196	4N	20W	23
259815	Freeway Placer	LaPaz	86 4179	4N	20W	25
292017	C-6 Placer	LaPaz	86 6719	4N	20W	23
292924	CD7 Placer	LaPaz	86 6943	4N	20W	14,15,23

9



State of Arizona
 County of MARICOPA
 On AUGUST 27, 2003 JACK ENGRENCHY personally appeared before me, whom I know personally to be the person who signed the above/attached document, and he/she proved he/she signed it.
 Notary Public
 Residing at PHOENIX, AZ
 My commission expires JULY 29 2006

The name and address of the owner of the Claims for which this is prepared is:
 Roadrunner Prospector's Club Inc.
 P.O. Box 56804
 Phoenix, AZ 85079

ENTERED INTO COMPUTER

9/24/2003 PB

Signature: Jack Engrenchy (agent) Date: 8/27/03
 10/1

When recorded mail to:
 Roadrunner Prospector's Club
 P.O. Box 56804
 Phoenix, AZ 85079

RECEIVED
 M.L.M. AZ STATE OFFICE

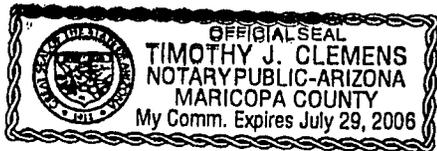
2003 AUG 27 P 12: 54

PHOENIX, ARIZONA

MAINTENANCE FEE PAYMENT IN LIEU OF ASSESSMENT WORK FOR THE UPCOMING
 ASSESSMENT YEAR BEGINNING SEPTEMBER 1, 2003.

AMC #	Claim Name	County	County Recording Data	Township	Range	Section
36282	Bedrock #1	Gila	340 453-454	1N	13E	11
36283	Bedrock #2	Gila	598 690-691	1N	13E	11
127666	Diamond #1	Gila	598 692-693	1N	13E	14
127667	Diamond #2	Gila	598 690-691	1N	13E	14
127668	Diamond #3	Gila	598 694-695	1N	13E	11
127669	Diamond #4	Gila	529 222-223	1N	13E	2
211542	The Gamble	Gila	601 997-998	1N	13E	11

7



State of Arizona
 County of MARICOPA
 On AUGUST 27, 2003 JACK ENGBRECHT personally appeared before me, whom I know personally to be the person who signed the above/attached document, and he/she proved he/she signed it.

 Notary Public
 Residing at PHOENIX, AZ
 My commission expires JULY 29, 2006

The name and address of the owner of the Claims for which this is prepared is :
 Roadrunner Prospector's Club Inc.
 P.O. Box 56804
 Phoenix, AZ 85079

ENTERED INTO COMPUTER

9/24/2003 PB

Signature: [Handwritten Signature] (agent) Date: 8/28/03

When recorded mail to:

Roadrunner Prospector's Club RECEIVED
P.O. Box 56804
Phoenix, AZ 85079

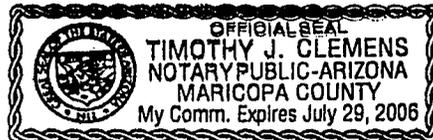
2003 AUG 27 P 12: 54

PHOENIX, ARIZONA

MAINTENANCE FEE PAYMENT IN LIEU OF ASSESSMENT WORK FOR THE UPCOMING
ASSESSMENT YEAR BEGINNING SEPTEMBER 1, 2003.

AMC #	Claim Name	County	County Recording Data	Township	Range	Section
347608	Johnnie Lee	Pima	10610 574	19 S	16E	28
347609	Tom's Place	Pima	10610 578	19 S	16E	28

2



State of Arizona
 County of MARICOPA
 On AUGUST 27, 2003 JACK ENGBRECHT personally appeared before me, whom I know personally to be the person who signed the above/attached document, and he/she proved he/she signed it.

 Notary Public
 Residing at PHOENIX, AZ
 My commission expires JULY 29, 2006

The name and address of the owner of the Claims for which this is prepared is :

Roadrunner Prospector's Club Inc.
P.O. Box 56804
Phoenix, AZ 85079

ENTERED INTO COMPUTER

9/24/2003 PB

Signature: Jack Engbrecht (agent) Date: 8/27/03

**United States Department of the Interior
Bureau of Land Management**

BUSINESS & SUPPORT SVCS DIV
222 N CENTRAL AVE
PHOENIX, AZ 85004 -2203
Phone: (602) 417-9200

Receipt

No: 739886

Transaction #: 769419
Date of Transaction: 08/27/2003

CUSTOMER: ROADRUNNER PROSPECTOR'S CLUB
BOX 56804
PHOENIX,AZ 85079

LINE #	QTY	DESCRIPTION	REMARKS	UNIT PRICE	TOTAL
1	1.00	LOCATABLE MINERALS / MINING CLAIMS-NOT NEW-UNADJUD,ONE AUTH NO. ONLY / MINING CLAIM MONEY RECEIVED (455) CASES: AMC126406/\$19500.00	MAINT 2004 (195)	- n/a -	19500.00
TOTAL: \$19,500.00					

PAYMENT INFORMATION

1	AMOUNT: \$19,500.00	POSTMARKED: N/A
	TYPE: CHECK	RECEIVED: 08/27/2003
	CHECK NO: 5126	
	NAME: ROADRUNNER PROSPECTOR'S CLUB BOX 56804 PHOENIX AZ 85079	

REMARKS

This receipt was generated by the automated BLM Collections and Billing System and is a paper representation of a portion of the official electronic record contained therein.

250 900 la = 2500 \$/V

file copy

Notice of Annual Maintenance Fee Payment
And Intent to Hold

AMC 105785
AMC 90045
AMC 339599

To: U.S. Department of the Interior
Bureau of Land Management
Arizona State Office
222 N. Central Avenue
Phoenix, Arizona 85004-2203
And
To Whom It May Concern:

STATE OF ARIZONA)
)ss
COUNTY OF MOHAVE)

Re: Copper Hill No. 2
Copper Hill Millsite #1, et al

Notice is hereby given that the undersigned has paid the Department of the Interior, Bureau of Land Management certain annual rental fees established by the act of October 5, 1992, as provided in 43 CFR Subpart 3833, on non-exempt mining and millsite claims. The amount of the payment is \$2,500.00, which shall apply to the assessment year beginning September 1, 2003, and ending September 1, 2004.

Said payment was made for a total of 25 claims or millsites. The claims or millsites are further described by name and BLM assigned serial number on Exhibit A. The owner of the claims is TSC Enterprises, Inc., a private Arizona corporation. The claims or sites are located in all or in part of Sections 22, 27, T.23 N., R. 18 W., G & SRM Mohave County, Arizona.

The claims named on said Exhibit do not locate or otherwise hold rights to mine oil shale and were, therefore paid at the rental rate of \$100 per claim per assessment year.

Notice is further given that the listed unpatented claims are held and claimed by the owner(s) thereof for the valuable minerals contained therein, that the millsites are held and claimed by the owner thereof for the mining and milling purposes and that the owner intends to hold and continue the development of the claims.

ARIZONA
STATE OFFICE
PHOENIX, ARIZONA

2003 SEP 22 A 11: 01

RECEIVED
BUREAU OF
LAND MANAGEMENT

TCS
9/29/03

ENTERED INTO COMPUTER

TCS

DATED this 27th day of August, 2003

Harold R. Shipes


Agent, Harold R. Shipes, President
TSC Enterprises, Inc.
8040 South Kolb Road
Tucson, AZ 85706

STATE OF ARIZONA)
)ss
COUNTY OF PIMA)

Subscribed and sworn before me this 27th day of August, 2003, by

[Signature]

Notary Public



ARIZONA
STATE OFFICE
PHOENIX, ARIZONA

2003 SEP 2 11:01

RECEIVED
BUREAU OF
LAND MANAGEMENT

EXHIBIT A
 Notice of Annual Maintenance fee Payment
 And Intent to Hold

The following claims or millsites are situated in the Wallapai Mining District, Mohave County, Arizona, the name(s), book(s) and page(s) of recording of the location notice(s) in the office of the recorder of said county and the BLM serial number of which are as follows:

<u>Claim Name</u>	<u>Book</u>	<u>Page</u>	<u>AMC NO.</u>
Copper Hill Mill Site #1	84	399-400	105792
Copper Hill Mill Site #2	84	401-402	105793
Copper Hill Mill Site #3	84	403-404	105794
Copper Hill Mill Site #4	84	405-406	105795
Copper Hill Mill Site #5	84	407-408	105796
Copper Hill Mill Site #6	84	409-410	105797
Copper Hill Mill Site #7	84	411-412	105798
Copper Hill Mill Site #8	84	413-414	105799
Copper Hill Mill Site #9	84	415-416	105800
Copper Hill Mill Site #10	84	417-418	105801
Copper Hill Mill Site #11	84	419-420	105802
Copper Hill Mill Site #12	84	421-422	105803
Copper Hill Mill Site #13	84	423-424	105804
Copper Hill Mill Site #14	84	425-426	105805
Copper Hill Mill Site #15	84	427-428	105806

ARIZONA
 STATE OFFICE
 PHOENIX, ARIZONA

2003 SEP 22 11:01

RECEIVED
 BUREAU OF
 LAND MANAGEMENT

Claim Name	Original		Amended	
	Book	Page	AMC No.	Book Page
Copper Hill No.2	WW	149-151	105785	6A55-56
Hermes	Y	463	105786	6A61-62
Hermes No. 2	AA	191-193	105787	6A63-64
Jimtown Copper No.1	6A	57-58	105788	
Valley Copper No. 1	6A	50	105789	
Valley Copper No. 2	5I	25	105790	
Valley Copper No. 3	6C	118-119	105791	
Franklin D. Roosevelt	3U	297	90056	
Emerald No. 1	2706	457-458	339597	
Emerald No. 2	2706	459-460	339598	

ARIZONA
STATE OFFICE
PHOENIX, ARIZONA

2003 SEP 22 11:01 AM

RECEIVED
BUREAU OF
LAND MANAGEMENT

RECEIVED
LAND MANAGEMENT
SEP 22 11:01 AM '03
ALIZONA
STATE OFFICE
PHOENIX, ARIZONA

453

500

FedEx. USA Airbill
Express
FedEx Tracking Number 8358 0570 4450

1 From This portion can be removed for Recipient's records.
Date 8-25-03 FedEx Tracking Number 835805704450

Sender's Name NAT LANG Phone 520 889-2040

Company WESTERN STATES ENGINEERING

Address 5040 S KOLE RD Dept./Floor/Suite/Room

City TUCSON State AZ ZIP 85706

2 Your Internal Billing Reference

3 To Recipient's Name Phone 602 417-100

Company U.S. BUREAU OF LAND MANAGEMENT

Address 200 NORTH CENTRAL AVE. We cannot deliver to P.O. boxes or P.O. ZIP codes.

Address

City PHOENIX State AZ ZIP 85004



0222070615

0215 Recipient's Copy

4a Express Package Service
 FedEx Priority Overnight
 FedEx Standard Overnight
 FedEx 2Day
 FedEx Express Saver

4b Express Freight Service
 FedEx 1Day Freight*
 FedEx 2Day Freight
 FedEx 3Day Freight

5 Packaging
 FedEx Envelope*
 FedEx Pak*
 Other

6 Special Handling
 SATURDAY Delivery
 HOLD Weekday at FedEx Location
 HOLD Saturday at FedEx Location
 No
 Yes
 Dry Ice

7 Payment Bill to:
 Sender
 Recipient
 Third Party
 Credit Card
 Cash/Check

Total Packages Total Weight Total Charges

8 Release Signature
By signing you authorize us to deliver this shipment without obtaining a signature and agree to indemnify and hold us harmless from any resulting claims.

The World On Time

FedEx. STANDARD OVERNIGHT FRI
emp# 319424 28AUG03 Deliver By: 29AUG03
TRKH 8358 0570 4450 FORM 0215 PHX RI

85004 -AZ -US WM DGLA



RECEIVED
U.S. BUREAU OF
LAND MANAGEMENT
SEP 22 11:01 AM '03
ALIZONA
STATE OFFICE
PHOENIX, ARIZONA

**United States Department of the Interior
Bureau of Land Management
BUSINESS & SUPPORT SVCS DIV
222 N CENTRAL AVE
PHOENIX, AZ 85004 -2203
Phone: (602) 417-9200**

Receipt	
No:	745106

Transaction #: 774728
Date of Transaction: 09/03/2003

CUSTOMER:	HAROLD SHIPES TSC ENTERPRISES INC 8040 S KOLB ROAD TUCSON, AZ 85706
------------------	--

LINE #	QTY	DESCRIPTION	REMARKS	UNIT PRICE	TOTAL
1	1.00	LOCATABLE MINERALS / MINING CLAIMS-NOT NEW-UNADJUD, ONE AUTH NO. ONLY / MINING CLAIM MONEY RECEIVED (455) CASES: AMC105792/\$2500.00	MAIN 2004 (25)	- n/a -	2500.00
TOTAL:					\$2,500.00

PAYMENT INFORMATION					
1	AMOUNT:	\$2,500.00	POSTMARKED:	08/28/2003	
	TYPE:	CHECK	RECEIVED:	09/02/2003	
	CHECK NO:	1663			
	NAME:	SHIPES, HAROLD R 8040 S KOLB ROAD TUCSON AZ 85706			

REMARKS

This receipt was generated by the automated BLM Collections and Billing System and is a paper representation of a portion of the official electronic record contained therein.

Receipt No. 353570

LEAD FILE #'S

Trans No. 371807

AMC 48976, 62600, 64830,

112605, 126405, 126534, 127666
129334, 130488, 142355, 247112,
157621, 170911, 174224, 191670,
196365, 211542, 232554, 235841

74734, 248793, 76950, 82212,
89414, 92803, 236096, 95198,
96051, 11413, 102389, 244561

AMC Number	Code	Amount
48976-48978	482	300.00
62600		100.00
64830		100.00
74734-74737		400.00
76951		100.00
82213		100.00
89414		100.00
89420-89423		400.00
92803		100.00
95198-95205		800.00
96051-96053		300.00
11413		100.00
102389		100.00
112605-112606		200.00
126406		100.00
126534-126538		500.00
TOTAL:	482	\$3800.00

AMC Number	Code	Amount
127666-127669	482	400.00
129334		100.00
130489		100.00
142356		100.00
157621		100.00
170911		100.00
174224-174225		200.00
191670-191671		200.00
196365		100.00
211542		100.00
232554		100.00
235841-235842		200.00
236096		100.00
244561		100.00
247117		100.00
248832		100.00
TOTAL:	482	\$2200.00

Date of Doc 8/9/01

Date Entered: 10/26/01 TK

Date of Rec't 8/9/01

Date Verified: " "

Amount Rec'd 21,000.00

Sent to Accts: _____

Amount Earned _____

Date Earned: _____

- 480 POL
- 481 NOI
- 482 MAINT
- 396 TRANS
- 635 AMEND

NOTES:
 AMC 292024 is closed.
 259816-259817 claims are closed.

Receipt No. 253570

LEAD FILE #'S

Trans No. 371807

AMC 259812, 281321, 291104

328593, 328689, 329013
329318, 329388, 254410,
258455

292017, 30282, 38911, 300332,
308433, 313820, 314304, 316493
321001, 326311, 326784, 328301

AMC Number	Code	Amount
254410-254412	482	300.00
258455-258458		400.00
259813-259815		300.00
281321-281322		200.00
291104		100.00
292017		100.00
30282-30283		200.00
38911		100.00
300332-300333		200.00
308433-308434		200.00
313839-313840		200.00
314304		100.00
316493		100.00
321001		100.00
326311-326319		900.00
326322-326327		600.00
TOTAL:	482	5400.00

AMC Number	Code	Amount
326784-326771	482	1800.00
326772		100.00
327930-327931		200.00
327992		100.00
328302-328303		200.00
328593-328595		300.00
328597-328598		200.00
328100-328100		700.00
328690-328696		700.00
328698-328702		500.00
328703-328705		300.00
329013		100.00
329318		100.00
329020-329023		400.00
329388-329392		500.00
TOTAL:	482	5400.00

Date of Doc 8/9/01
Date of Rec't 8/9/01
Amount Rec'd 21,000.00
Amount Earned _____

Date Entered: 10/26/01 TK
Date Verified: _____
Sent to Accts: _____
Date Earned: _____

- 480 POL
- 481 NOI
- 482 MAINT
- 396 TRANS
- 635 AMEND

NOTES:

Receipt No. 353570

Trans No. 371807

LEAD FILE #'S

ANMC 329800, 331232,
333426, 335315, 338207, 336288
339964, 344338, 347608, 345304
350275, 314626

AMC Number	Code	Amount
329800-329801	482	200.00
331233		100.00
329393-329394		200.00
333426-333427		200.00
335315		100.00
338207		100.00
336288-336291		400.00
339964-339965		200.00
344338-344353		1600.00
347608-347609		200.00
345304-345305		200.00
350275-350281		700.00
314631		100.00
328595		100.00
292924		100.00
280730-280731		200.00
TOTAL:	482	\$4700.00

AMC Number	Code	Amount
TOTAL:		\$

Date of Doc 8/9/01
Date of Rec't 8/9/01
Amount Rec'd 21,000.00
Amount Earned _____

Date Entered: 10/26/01TK
Date Verified: " "
Sent to Accts: _____
Date Earned: _____

- 480 POL
- 481 NOI
- 482 MAINT
- 396 TRANS
- 635 AMEND

NOTES:

When recorded mail to:

Name: Roadrunner Prospector's Club

Address: P.O. Box 56804

City/State/Zip: Phoenix, AZ. 85079

MAINTENANCE FEE PAYMENT IN LIEU OF ASSESSMENT WORK FOR THE UPCOMING ASSESSMENT YEAR BEGINNING SEPTEMBER 1, 2001.

AMC #	Claim Name	County	County Recording Data	Township	Range	Section
326754	Keystone #1	Pinal	1922 836	5S	15E	4
326755	Keystone #2	Pinal	1922 838	5S	15E	4
326756	Keystone #3	Pinal	1922 840	5S	15E	4
326757	Keystone #4	Pinal	1922 842	5S	15E	4
326758	Keystone #5	Pinal	1922 844	5S	15E	4
326759	Keystone #6	Pinal	1922 846	5S	15E	4
326760	Keystone #7	Pinal	1922 848	5S	15E	4
326761	Keystone #8	Pinal	1922 850	5S	15E	4
326762	Keystone #9	Pinal	1922 852	5S	15E	4
326763	Keystone #10	Pinal	1922 854	5S	15E	4
326764	Keystone #11	Pinal	1922 856	5S	15E	4
326765	Keystone #12	Pinal	1922 858	5S	15E	4
326766	Keystone #13	Pinal	1922 860	5S	15E	4
326767	Keystone #14	Pinal	1922 862	5S	15E	4
326768	Keystone #15	Pinal	1922 864	4S	15E	33
326769	Keystone #16	Pinal	1922 866	4S	15E	33
326770	Keystone #17	Pinal	1922 868	4S	15E	33
326771	Keystone #18	Pinal	1922 870	4S	15E	33

18
 RECEIVED
 B.L.H. ... OFFICE
 2001 AUG -9 P 2:51
 PHOENIX, ARIZONA

18
ka

The name and address of the owners of the Claim for which this is prepared is

Roadrunner Prospector's Club Inc.
P.O. Box 56804
Phoenix, AZ. 85079

ON 5/9/01, appeared LAUREN W. CARTER, before me, Douglas Meyers, a Notary in the State of Ariz. County of Maricopa Douglas Meyers

Signature: *Lauren W. Carter (Agent)*



DOUGLAS MEYERS
 Notary Public - Arizona
 Maricopa County
 My Commission Expires
 June 11, 2003

When recorded mail to:

Name: Roadrunner Prospector's Club

Address: P.O. Box 56804

City/State/Zip: Phoenix, AZ. 85079

MAINTENANCE FEE PAYMENT IN LIEU OF ASSESSMENT WORK FOR THE UPCOMING ASSESSMENT YEAR BEGINNING SEPTEMBER 1, 2001.

AMC #	Claim Name	County	County Recording Data	Township	Range	Section
347608	Johnnie Lee	Pima	10610 574	19 S	16E	28
347609	Tom's Place	Pima	10610 578	19 S	16E	28

2

RECEIVED
 B.L.M. AZ STATE OFFICE
 2001 AUG -9 P 2:51
 PHOENIX, ARIZONA

The name and address of the owners of the Claim for which this is prepared is

Roadrunner Prospector's Club Inc.

P.O. Box 56804

Phoenix, AZ. 85079

On 8/09/01, appeared Lauren W. Carter, before me Douglas Meyers, a Notary in The State of Arizona County of Maricopa
Douglas Meyers

Signature: *Lauren W. Carter (Agent)*



DOUGLAS MEYERS
 Notary Public - Arizona
 Maricopa County
 My Commission Expires
 June 11, 2003

2 40

When recorded mail to:

Name: Roadrunner Prospector's Club
Address: P.O. Box 56804
City/State/Zip: Phoenix, AZ. 85079

MAINTENANCE FEE PAYMENT IN LIEU OF ASSESSMENT WORK FOR THE UPCOMING ASSESSMENT YEAR BEGINNING SEPTEMBER 1, 2001.

AMC #	Claim Name	County	County Recording Data	Township	Range	Section
36282	Bedrock #1	Gila	340 453-454	1N	13E	11
36283	Bedrock #2	Gila	598 690-691	1N	13E	11
127666	Diamond #1	Gila	598 692-693	1N	13E	14
127667	Diamond #2	Gila	598 690-691	1N	13E	14
127668	Diamond #3	Gila	598 694-695	1N	13E	11
127669	Diamond #4	Gila	529 222-223	1N	13E	2
211542	The Gamble	Gila	601 997-998	1N	13E	11

7


RECEIVED
B.L.H. STATE OFFICE
2001 AUG -9 P 2:51
PHOENIX, ARIZONA

The name and address of the owners of the Claim for which this is prepared is

Roadrunner Prospector's Club Inc.
P.O. Box 56804
Phoenix, AZ. 85079

Signature: Lauren W. Carter (Agent)

*On 8/9/01 appeared, Lauren W. Carter, before me,
Douglas Meyers, a Notary
in the state of Arizona
County of MARICOPA
Douglas Meyers*



7/10

When recorded mail to:

Name: Roadrunner Prospector's Club
Address: P.O. Box 56804
City/State/Zip: Phoenix, AZ. 85079

MAINTENANCE FEE PAYMENT IN LIEU OF ASSESSMENT WORK FOR THE UPCOMING ASSESSMENT YEAR BEGINNING SEPTEMBER 1, 2001.

AMC #	Claim Name	County	County Recording Data	Township	Range	Section
38911	Diablo Placer	LaPaz	1089 958-959	4N	20W	24,25
232554	Megan Rose	LaPaz	85 16	4N	20W	26
248830	Sleeper	LaPaz	86 102	4N	20W	26
248832	Downstream	LaPaz	86 0567	4N	20W	26
259813	D6 Placer	LaPaz	86 4195	4N	20W	26
259814	Eastside Placed	LaPaz	86 4196	4N	20W	23
259815	Freeway Placer	LaPaz	86 4179	4N	20W	25
292017	C-6 Placer	LaPaz	86 6719	4N	20W	23
292924	CD7 Placer	LaPaz	86 6943	4N	20W	14,15,23

RECEIVED
B.L.H. STATE OFFICE
2001 AUG -9 P 2:51
PHOENIX, ARIZONA

The name and address of the owners of the Claim for which this is prepared is

Roadrunner Prospector's Club Inc.
P.O. Box 56804
Phoenix, AZ. 85079

*ON 8/9/01 appeared Lauren W. Carter, before me,
Douglas Meyers, A Notary in
the state of Arizona
county of Maricopa
Douglas Meyers*

Signature: Lauren W. Carter (Agent)



When recorded mail to:

Name: Roadrunner Prospector's Club
Address: P.O. Box 56804
City/State/Zip: Phoenix, AZ. 85079

RECEIVED
B.L.M. STATE OFFICE

2001 AUG -9 P 2: 51

PHOENIX, ARIZONA

MAINTENANCE FEE PAYMENT IN LIEU OF ASSESSMENT WORK FOR THE UPCOMING ASSESSMENT YEAR BEGINNING SEPTEMBER 1, 2001.

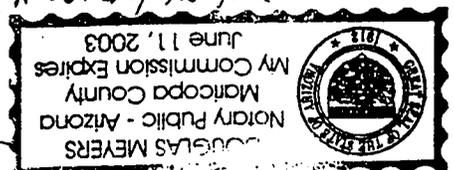
AMC #	Claim Name	County	County Recording Data	Town-Ship	Range	Section
126406	La Siesta #2	Maricopa	15049 221-222	7N	3W	30
247112	Sando	Maricopa	85 0559653	7N	3W	28
291104	Cass #2	Maricopa	92 0366284	7N	3W	29
308433	Ocotillo #1	Maricopa	90 0506459	7N	3W	17, 20
308434	Ocotillo #2	Maricopa	90 0506460	7N	3W	17, 18
326311	Carrie #1	Maricopa	93 0174157	7N	3W	31
326312	Carrie #2	Maricopa	93 0174158	7N	3W	31
326313	Carrie #3	Maricopa	93 0174160	7N	3W	30
326314	Carrie #4	Maricopa	93 0174159	7N	3W	30
326315	Pennyweight #1	Maricopa	93 0174148	7N	3W	29
326316	Pennyweight #2	Maricopa	93 0174156	7N	3W	29
326317	Gold Club #1	Maricopa	93 0174154	7N	4W	13
326318	Gold Club #2	Maricopa	93 0174151	7N	4W	13
326319	Pat	Maricopa	93 0174152	7N	3W	31
326322	Double R	Maricopa	93 0174149	6N	4W	12
326323	Jake #1	Maricopa	93 0174147	7N	3W	29
326324	Jake #2	Maricopa	93 0174146	7N	3W	29
326325	Jake #3	Maricopa	93 0174145	7N	3W	29
326326	Ocotillo #3	Maricopa	93 0174155	7N	3W	17
326327	Pilgram #1	Maricopa	93 0174153	7N	3W	31
326772	Range Bull # 1	Maricopa	93 0363063	7N	3W	21
327930	Red Bird # 7	Maricopa	93 0897433	7N	3W	17
327931	Red Bird # 8	Maricopa	93 0897432	7N	3W	20
328302	Red Bird # 9	Maricopa	93 0897431	7N	3W	17
328303	Red Bird # 10	Maricopa	93 0819961	7N	3W	17
328698	Cass #4	Maricopa	93 0885578	7N	3W	29
328699	Cass #5	Maricopa	93 0885577	7N	3W	29
328700	Cass #6	Maricopa	93 0885576	7N	3W	29

The name and address of the owners of the Claim for which this is prepared is

Roadrunner Prospector's Club Inc.
P.O. Box 56804
Phoenix, AZ. 85079

On 8/9/01, appeared Lauren W. Carter, before me, Douglas Meyers, a Notary in the State of Arizona County of Maricopa Douglas Meyers

Signature: *Lauren W. Carter (Agent)*



28 KC

When recorded mail to:

Name: Roadrunner Prospector's Club

Address: P.O. Box 56804

City/State/Zip: Phoenix, AZ. 85079

RECEIVED
B.L.M. STATE OFFICE

2001 AUG -9 P 2: 51

PHOENIX, ARIZONA

MAINTENANCE FEE PAYMENT IN LIEU OF ASSESSMENT WORK FOR THE UPCOMING ASSESSMENT YEAR BEGINNING SEPTEMBER 1, 2001.

AMC #	Claim Name	County	County Recording Data	Town-Ship	Range	Section
328701	Cass #7	Maricopa	93 0885575	7N	3W	29
328702	Cass #8	Maricopa	93 0885574	7N	3W	29
329013	Jake #4	Maricopa	94 0021775	7N	3W	29
329020	RR #1	Maricopa	94 0021782	6N	4W	1
329021	RR #2	Maricopa	94 0021783	6N	4W	1
329022	RR #3	Maricopa	94 0021784	6N	4W	1
329023	RR #4	Maricopa	94 0021785	6N	4W	1
329800	Gypsy Moth 1	Maricopa	94 0218517	7N	3W	21
329801	Gypsy Moth 2	Maricopa	94 0218518	7N	3W	21
331233	Red Basin #1	Maricopa	94 0383049	6N	6W	26
333426	La Siesta #1	Maricopa	94 0185054	7N	3W	30
333427	La Siesta #3	Maricopa	94 0185054	7N	3W	30
338207	Seven Grand	Maricopa	98 0139764	7N	4W	25
339964	RR #5	Maricopa	96 0488373	6N	4W	1
339965	RR #6	Maricopa	96 0488374	6N	4W	1
350275	Gold Bug	Maricopa	98 0535738	6N	6W	26
350276	Gold Master	Maricopa	98 0535739	6N	6W	26
350277	Lobo	Maricopa	98 0535741	6N	6W	26
350278	Mine Lab	Maricopa	98 0535740	6N	6W	26
350279	Webster Mine	Maricopa	98 0535742	6N	6W	26
350280	Whistler	Maricopa	98 0535743	6N	6W	26
350281	Wickenburg	Maricopa	98 0535744	6N	6W	26


22

The name and address of the owners of the Claim for which this is prepared is

Roadrunner Prospector's Club Inc.
P.O. Box 56804
Phoenix, AZ. 85079

Signature: Lauren W. Carter (Agent)

*ON 8/9/01, appeared Lauren W. Carter, before me,
Douglas Meyers, a Notary in
The State of Arizona
County of Maricopa*
Douglas Meyers



22
KC

When recorded mail to:

Name: Roadrunner Prospector's Club

Address: P.O. Box 56804

City/State/Zip: Phoenix, AZ. 85079

RECEIVED
B.L.M. STATE OFFICE

2001 AUG -9 P 2: 51

SUPERVISOR ARIZONA

MAINTENANCE FEE PAYMENT IN LIEU OF ASSESSMENT WORK FOR THE UPCOMING ASSESSMENT YEAR BEGINNING SEPTEMBER 1, 2001.

AMC #	Claim Name	County	County Recording Data	Township	Range	Section
11413	Wednesday Hope #4	Yavapai	1015 726	9.5N 10N	2E	20 32
48976	Aquarius #1	Yavapai	0801 192	10N	2E	7
48977	Aquarius #3	Yavapai	0801 194	10N	2E	7, 18
48978	Aquarius #4	Yavapai	0801 195	10N	2E	18
62606	Aquarius #2	Yavapai	1001 437	10N	2E	7
64830	Cat Claw	Yavapai	0912 239	9N	4W	6
74734	Sharon Lee #1	Yavapai	0912 397	11N	1E	35, 36
74735	Sharon Lee #2	Yavapai	0912 398	11N	1E	35
74736	Sharon Lee #3	Yavapai	0912 399	10N	1E	2
74737	Sharon Lee #4	Yavapai	0912 400	10N	1E	1, 2
76951	Merciful Heavens #2	Yavapai	0956 72	12N 11N	1W	33 4
82213	Bean Bag #1	Yavapai	0965 338	12N	1W	28
89414	Bean Bag #2	Yavapai	1249 413	12N	1W	28
89420	Wolf 1	Yavapai	0961 673	11.5N	1E	31
89421	Wolf 2	Yavapai	0961 674	11.5N	1E	31
89422	Wolf 3	Yavapai	0961 675	11.5N	1E	31
89423	Wolf 4	Yavapai	0961 676	11.5N	1E	31
92803	Goodwin #1	Yavapai	1058 779	12N	1W	28, 33
95198	Gold Palace I	Yavapai	1256 447-448	12N	1W	19
95199	Gold Palace II	Yavapai	1256 450-451	12N	1W	19
95200	Gold Palace III	Yavapai	1256 453-454	12N	1W	19
95201	Gold Palace IV	Yavapai	1256 456-457	12N	1W	19
95202	Gold Palace V	Yavapai	1256 459-460	12N	1W	19
95203	More Than Lot Of Rock	Yavapai	1256 462-463	12N	1W	19
95204	Lots Of Rock	Yavapai	1256 465-466	12N	1W	19
95205	Gold Palace VIII	Yavapai	1256 468-469	12N	1W	30

The name and address of the owners of the Claim for which this is prepared is

Roadrunner Prospector's Club Inc.

P.O. Box 56804

Phoenix, AZ. 85079

Signature: Lauren M. Carter (Agent)

ON 8/9/01, Lauren M. Carter appeared before me, Douglas E. ERSKINS, Notary Public, State of Arizona, Maricopa County, My Commission Expires June 11, 2003

Douglas E. ERSKINS
Notary Public - Arizona
Maricopa County
My Commission Expires June 11, 2003

Page 1 of 5
Douglas E. ERSKINS
Notary

26 KC

When recorded mail to:

Name: Roadrunner Prospector's Club
Address: P.O. Box 56804
City/State/Zip: Phoenix, AZ. 85079

RECEIVED
B.L.M. COUNTY OFFICE

2001 AUG -9 P 2: 52

PHOENIX, ARIZONA

MAINTENANCE FEE PAYMENT IN LIEU OF ASSESSMENT WORK FOR THE UPCOMING ASSESSMENT YEAR BEGINNING SEPTEMBER 1, 2001.

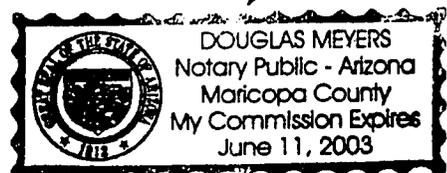
AMC #	Claim Name	County	County Recording Data	Township	Range	Section
96051	JDR 1	Yavapai	1267 825-826	12.5N	2W	21
96052	JDR 2	Yavapai	1267 827-828	12.5N	2W	21
96053	JDR 3	Yavapai	1267 829-830	12.5N 13N	2W 2W	21 33
102389	Mandella 2 & 3	Yavapai	1293 289-290	10N	2E	30
112605	Laura Kay #1	Yavapai	1331 563-565	10N	1E	12,13
112606	Janet Lynn #2	Yavapai	1331 561	10N	1E	12,13
126534	Mandella 6	Yavapai	1371 335-336	10N	2E	31
126535	Mandella 7	Yavapai	1437 985	10N	2E	30
126536	Mandella 8	Yavapai	1371 339-340	10N	2E	30
126537	Mandella 9	Yavapai	1371 341-342	10N	2E	30
126538	Mandella 10	Yavapai	1371 343-344	10N	2E	31
129334	Mandella 12	Yavapai	1376 706-708	10N	2E	30
130489	Protecto #2	Yavapai	1381 826-827	12N	1W	33
142356	Donkey Mine #4	Yavapai	1422 292-293	12N	1W	33
157621	Mandella 14	Yavapai	1436 981-982	10N	2E	30
170911	Wednesday Hope #1	Yavapai	1467 691	10N	2E	31
174224	Big Rock #1	Yavapai	1469 76-77	12N	1W	12,11
174225	Big Rock #2	Yavapai	1469 78-79	12N	1W	10
191670	Roadrunner #1	Yavapai	1514 754-755	12.5N	1W	25
191671	Roadrunner #2	Yavapai	1514 756-757	12.5N	1W	25
196365	Turkey Buzzard #1	Yavapai	1529 712	11N	3E	30
235841	Betty 4	Yavapai	1713 778	12N	1W	14
235842	Betty 5	Yavapai	1713 780	12N	1W	14
236096	Gary's Place #1A	Yavapai	1714 194	12N	1W	14
244561	Gold Dust #2	Yavapai	1781 512	11N	3E	30
254410	JackAss	Yavapai	20570	11N	1E	Unsurveyed
254411	Hinny	Yavapai	20571	11N	1E	Unsurveyed
254412	Jenny	Yavapai	20569	11N	1E	Unsurveyed

The name and address of the owners of the Claim for which this is prepared is

Roadrunner Prospector's Club Inc.
P.O. Box 56804
Phoenix, AZ. 85079

*On 8/9/01, appeared LAUREN W. CARTER, before me
Douglas Meyers, a Notary in
the State of Arizona
County of Maricopa
Douglas Meyers*

Signature: *Lauren W. Carter (Agent)*



28 KC

When recorded mail to:

Name: Roadrunner Prospector's Club
Address: P.O. Box 56804
City/State/Zip: Phoenix, AZ. 85079

RECEIVED
BLISS STATE OFFICE

2001 AUG -9 P 2: 52

MAINTENANCE FEE PAYMENT IN LIEU OF ASSESSMENT WORK FOR THE UPCOMING ASSESSMENT YEAR BEGINNING SEPTEMBER 1, 2001.


AMC #	Claim Name	County	County Recording Data	Township	Range	Section
258455	Turkey Buzzard Ext.	Yavapai	1838 870	11N	3E	30
258456	Turkey Buzzard #2	Yavapai	1838 872	11N	3E	30
258457	Turkey Buzzard #3	Yavapai	1838 874	11N	3E	30
258458	Turkey Buzzard #4	Yavapai	1838 876	11N	3E	30
280730	Camp #1	Yavapai	2016 295	12N	1W	28,33
280731	Camp #2	Yavapai	2017 343-344	12N	1W	33
281321	Camp #3	Yavapai	2017 952	12N	1W	28
281322	Camp #4	Yavapai	2017 954	12N	1W	28
300332	Wolf 5	Yavapai	2208 526-527	11.5N	1E	31
300333	Wolf 6	Yavapai	2208 524-525	11N	1E	6
313839	RR Humbug #1	Yavapai	2352 464	8N	1E	31
313840	RR Humbug #2	Yavapai	2352 401	8N	1E	31
314304	Oro De Valenzuela	Yavapai	3436 378-002	11N	1E	14
314631	RR Humbug #3	Yavapai	2360 845	8N	1E	29,30,31
316493	Aquarius Extension	Yavapai	2402 767	10N	2E	18
321061	Lefty #2	Yavapai	2479 560-561	8N	1E	30
327992	Hidden Treasure	Yavapai	2702 537-538	12N	2W	25,30,36
328593	CeeDee #2	Yavapai	2742 961	8N	1W	5
328594	CeeDee #3	Yavapai	2742 963	8N	1W	5
328595	CeeDee #4	Yavapai	2742 965	8N	1W	5
328597	CeeDee #7	Yavapai	2742 969	8N	1W	4
328598	CeeDee #8	Yavapai	2742 971	8N	1W	4
328600	D. Udder 2	Yavapai	2742 975	8N	1W	14
328601	D. Udder 3	Yavapai	2742 977	8N	1W	14
328602	D. Udder 4	Yavapai	2742 979	8N	1W	14
328603	D. Udder 5	Yavapai	2742 981	8N	1W	23
328604	D. Udder 6	Yavapai	2742 983	8N	1W	23
328605	Burro #1	Yavapai	2742 988-989	12N	1W	33
328606	Burro #2	Yavapai	2742 986-978	11N	1W	4

The name and address of the owners of the Claim for which this is prepared is

Roadrunner Prospector's Club Inc.
P.O. Box 56804
Phoenix, AZ. 85079

*On 8/5/01, appeared LAUREN W. CARTER, before me
Douglas Meyers, a Notary
in the State of Arizona
County of Maricopa
Douglas Meyers*

Signature: *Lauren W. Carter (Agent)*



29 KC

When recorded mail to:

Name: Roadrunner Prospector's Club
Address: P.O. Box 56804
City/State/Zip: Phoenix, AZ. 85079

RECEIVED
BLANKET OFFICE

2001 AUG -9 P 2:52

PHOENIX, ARIZONA

MAINTENANCE FEE PAYMENT IN LIEU OF ASSESSMENT WORK FOR THE UPCOMING ASSESSMENT YEAR BEGINNING SEPTEMBER 1, 2001.

AMC #	Claim Name	County	County Recording Data	Township	Range	Section
328690	Calf #2	Yavapai	2746 689	8N	1W	10
328691	Calf #3	Yavapai	2746 691	8N	1W	10
328692	Calf #4	Yavapai	2746 693	8N	1W	10
328693	Calf #5	Yavapai	2746 695	8N	1W	10
328694	D. Udder 7	Yavapai	2746 697	8N	1W	23
328695	D. Udder 8	Yavapai	2746 699	8N	1W	23
328696	D. Udder 9	Yavapai	2746 701	8N	1W	14
328703	CeeDee #1	Yavapai	2746 703	8N	1W	5
328704	CeeDee #5	Yavapai	2746 705	8N	1W	5
328705	Genes Dream	Yavapai	2746 707-708	9.5N	2E	20,21
329318	Blasted Flats	Yavapai	2777 216	11N	1W	4
329388	Bad Luck	Yavapai	2780 912-913	12N	1W	14 23
329389	No Luck	Yavapai	2780 914-915	12N	1W	23
329390	Good Luck	Yavapai	2780 916-917	12N	1W	23 24
329391	Great Luck	Yavapai	2780 918-919	12N	1W	24
329392	Clinton	Yavapai	2780 920-921	12N 12N	1W 2W	30 25
329393	Clyde	Yavapai	2780 922-923	12N 12N	1W 2W	30 25
329394	Bonny	Yavapai	2780 924-925	2N	1W	30
335315	Lady Bug	Yavapai	3072 835-003	13N	2W	33
336288	Brave #1	Yavapai	3124 365-366	10N	2W	6
336289	Brave #2	Yavapai	3124 367-368	10N	2W	6
336290	Brave #3	Yavapai	3124 369-370	10N	2W	6
336291	Brave #4	Yavapai	3124 371-372	10N	2W	6
344338	Ambush Canyon	Yavapai	3353 481-482	7N	2W	10
344339	Hideout	Yavapai	3353 483-484	7N	2W	10
344340	Hold-up Creek	Yavapai	3353 485-486	7N	2W	10

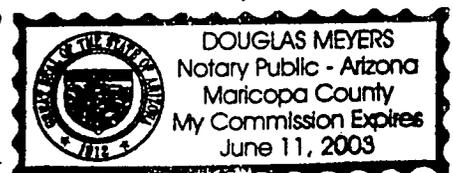
26

The name and address of the owners of the Claim for which this is prepared is

Roadrunner Prospector's Club Inc.
P.O. Box 56804
Phoenix, AZ. 85079

*On 8/9/01, appeared LAUREN W. CARTER, before me
Douglas Meyers, a Notary in
the State of Arizona
County of County
Douglas Meyers*

Signature: Lauren W. Carter (Agent)



26
KC

When recorded mail to:

Name: Roadrunner Prospector's Club
Address: P.O. Box 56804
City/State/Zip: Phoenix, AZ. 85079

RECEIVED
B.L.M. STATE OFFICE

2001 AUG -9 P 2:52

PHOENIX, ARIZONA

MAINTENANCE FEE PAYMENT IN LIEU OF ASSESSMENT WORK FOR THE UPCOMING ASSESSMENT YEAR BEGINNING SEPTEMBER 1, 2001.

AMC #	Claim Name	County	County Recording Data	Township	Range	Section
344341	Picnic Placer	Yavapai	3353 487-488	7N	2W	10
344342	Kathi's Place	Yavapai	3353 489-490	7N	2W	11
344343	Tres Creeks	Yavapai	3353 491-492	7N	2W	10
344344	Bitter Creek Stage Stop	Yavapai	3353 461-462	7N	2W	9
344345	Dos Creeks	Yavapai	3353 463-464	7N	2W	9
344346	Grand View	Yavapai	3353 465-466	7N	2W	9
344347	Patty Lou	Yavapai	3353 467-468	7N	2W	9
344348	Up There	Yavapai	3353 469-470	7N	2W	9
344349	Wild Burro	Yavapai	3353 471-472	7N	2W	9
344350	Bitter Creek Flats	Yavapai	3353 473-474	7N	2W	11
344351	Champie	Yavapai	3353 475-476	8N	1W	28
344352	Horseshoe Bend	Yavapai	3353 477-478	8N	1W	28
344353	Red Creek	Yavapai	3353 479-480	8N	1W	28
345304	Resort # 1	Yavapai	3426 885-002	8N	1W	23
345305	Resort # 2	Yavapai	3426 885-002	8N	1W	23

15

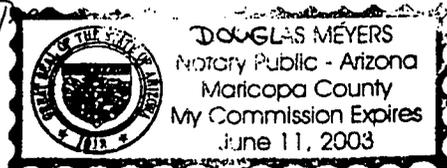
The name and address of the owners of the Claim for which this is prepared is

Roadrunner Prospector's Club Inc.
P.O. Box 56804
Phoenix, AZ. 85079

*On 8/3/01, appeared LAUREN W. CARTER, before me,
Douglas Meyers, a Notary in
State of ARIZ*

Signature: *Lauren W. Carter (Agent)*

*County of MARICOPA
Douglas Meyers
Page 3 of 5*



15
KL

United States Department of the Interior
Bureau of Land Management
 BUSINESS & SUPPORT SVCS DIV
 222 N CENTRAL AVE
 PHOENIX, AZ 85004 -2203
 Phone: (602) 417-9200

Receipt	
No:	353570

Transaction #: 371807
 Date of Transaction: 08/09/2001

CUSTOMER: ROADRUNNER PROSPECTOR'S CLUB
 P.O. BOX 56804
 PHOENIX, AZ 85079

LINE #	QTY	COMMODITY / SUBJECT / ACTION / PRODUCT	REMARKS	UNIT PRICE	TOTAL
1	1.00	LOCATABLE MINERALS / MINING CLAIMS-NOT NEW-UNADJUD, ONE AUTH NO. ONLY / MINING CLAIM MONEY RECEIVED (455)	MAINT FEES 2002 (210)	- n/a -	\$21,000.00
TOTAL:					\$21,000.00

PAYMENT INFORMATION			
1	AMOUNT:	\$21,000.00	POSTMARKED: N/A
	TYPE:	CHECK	RECEIVED: 08/09/2001
	CHECK NO:	4508	
	NAME:	ROADRUNNER PROSPECTOR'S CLUB P.O. BOX 56804 PHOENIX AZ 85079	

REMARKS

CASE SERIAL NUMBER INFORMATION		
TRNS #	LINE #	CASES
371807	1	AMC326754/\$21000.00

This receipt was generated by the automated BLM Collections and Billings System and is a paper representation of a portion of the official electronic record contained therein.

350275-329388 → 316493 - 258455 - 259812; 280730 - 281321 -
 329800 - 321061 - 2911 292017 - 292924 - 300332 -
 331232 - 326311 - 308433 - 313836 - 314304 - 314626
 333426 - 326772 - 326096; 244561; 247112; 248793; 254410
 335315 - 326754 - 336288 - Lead #: 36282; 38911; 48976; 62606; 64830 -
 338207 - 327992 - 74734; 76950; 82212; 89414; 92803 -
 339964 - 327930 -
 344350 328302 - 95198; 96051; 102389; 112605; 11413 -
 344344 328593 - 126534; 126405; 127666; 129334; 130488
 344338 328689 -
 345304 329013 - 142355; 157621; 170911; 174224; 191670 -
 347608 329318 - 196365; 211542; 232554; 235841 -

Receipt #: 174834

Amount Received: 21,000⁰⁰

Date: 8/23/00

Transaction #: 188046

AMC #	Code	\$\$\$\$
36282 - 36283	482	200
38911		100
48976 - 48978		300
62606		100
64830		100
74734 - 74737		400
76951		100
82213		100
89414		100
89420 - 89423		400
92803		100
95198 - 95205		800
96051 - 96053		300
102389		100
112605 - 112606		200

AMC #	Code	\$\$\$\$
11413		100
126534 - 126538		500
126406		400
127666 - 127669		400
129334		100
130489		100
142356		100
157621		100
170911		100
174224 - 174225		200
191670 - 191671		200
196365		100
211542		100
232554		100
235841 - 235842		200

Total: 5900

- 480----POL-----\$5
- 481----NOI-----\$5
- 482----Maint.---\$100
- 396----Trf.-----\$5
- 635----Amd.-----\$5
- 379----Refund

Entered: AS 8/25/00
Date

Verified: AS 10-1-00
Date

Sent to Accounts: 10-1-00
Date

Earned by Accounts: _____
Date

2,112

Receipt #: 174834

Lead #: _____

Amount Received: 8/23/00

Date: _____

Transaction #: _____

AMC #	Code	\$\$\$\$\$
236096	482	100
244561		100
247112		100
248830		100
248832		100
254410 - 254412		300
258455 - 258458		400
259813 - 259815		300
280730 - 280731		200
281321 - 281322		200
291104		100
292017		100
292924		100
300332 - 300333		200
308433 - 308434		200

AMC #	Code	\$\$\$\$\$
313839 - 313840	482	200
314304		100
314631		100
316493		100
321061		100
326311 - 326319		900
326322 - 326327		600
326754 - 326772		1900
327992		100
327930 - 327931		200
328302 - 328303		200
328593 - 328595		300
328597 - 328598		200
328600 - 328606		700
328690 - 328696		700

Total: 9000

- 480---POL-----\$5
- 481---NOI-----\$5
- 482---Maint.---\$100
- 396---Trf.-----\$5
- 635---Amd.-----\$5
- 379---Refund

Entered: AS 8/25/00
Date

Verified: AS 10-1-00
Date

Sent to Accounts: 10-1-00
Date

Earned by Accounts: _____
Date

90

When recorded mail to:

Name: Roadrunner Prospector's Club
Address: P.O. Box 56804
City/State/Zip: Phoenix, AZ. 85079

MAINTENANCE FEE PAYMENT IN LIEU OF ASSESSMENT WORK FOR THE UPCOMING ASSESSMENT YEAR BEGINNING SEPTEMBER 1, 2000.

AMC #	Claim Name	County	County Recording Data	Township	Range	Section
36282 ✓	Bedrock #1	Gila	340 453-454	1N	13E	11
36283 ✓	Bedrock #2	Gila	598 690-691	1N	13E	11
127666 ✓	Diamond #1	Gila	598 692-693	1N	13E	14
127667 ✓	Diamond #2	Gila	598 690-691	1N	13E	14
127668 ✓	Diamond #3	Gila	598 694-695	1N	13E	11
127669 ✓	Diamond #4	Gila	529 222-223	1N	13E	2
211542 -	The Gamble	Gila	601 997-998	1N	13E	11

RECEIVED
B.L.M. STATE OFFICE
2000 AUG 23 P 1:00
PHOENIX, ARIZONA

9.0 +
10.0 +
11.0 +
12.0 +
13.0 +
14.0 +
15.0 +
16.0 +
17.0 +
18.0 +
19.0 +
20.0 +
21.0 +
22.0 +
23.0 +
24.0 +
25.0 +
26.0 +
27.0 +
28.0 +
29.0 +
30.0 +
31.0 +
32.0 +
33.0 +
34.0 +
35.0 +
36.0 +
37.0 +
38.0 +
39.0 +
40.0 +
41.0 +
42.0 +
43.0 +
44.0 +
45.0 +
46.0 +
47.0 +
48.0 +
49.0 +
50.0 +
51.0 +
52.0 +
53.0 +
54.0 +
55.0 +
56.0 +
57.0 +
58.0 +
59.0 +
60.0 +
61.0 +
62.0 +
63.0 +
64.0 +
65.0 +
66.0 +
67.0 +
68.0 +
69.0 +
70.0 +
71.0 +
72.0 +
73.0 +
74.0 +
75.0 +
76.0 +
77.0 +
78.0 +
79.0 +
80.0 +
81.0 +
82.0 +
83.0 +
84.0 +
85.0 +
86.0 +
87.0 +
88.0 +
89.0 +
90.0 +
91.0 +
92.0 +
93.0 +
94.0 +
95.0 +
96.0 +
97.0 +
98.0 +
99.0 +
100.0 +

MJ
8/23/00

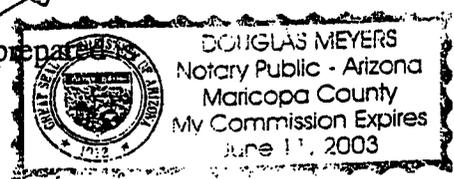
ENTERED INTO COMPUTER

815 SEP 25 2000
Aug

VERIFIED
for 10-1-00

The name and address of the owners of the Claim for which this is prepared

Roadrunner Prospector's Club Inc.
P.O. Box 56804
Phoenix, AZ. 85079



Signature: Lauren W. Carter (Agent) Signed this 27th day of July, 2000
Douglas Meyers

7

When recorded mail to:

Name: Roadrunner Prospector's Club FICE
Address: P.O. Box 56804
City/State/Zip: Phoenix, AZ 85079 12: 58


PHOENIX, ARIZONA

MAINTENANCE FEE PAYMENT IN LIEU OF ASSESSMENT WORK FOR THE UPCOMING ASSESSMENT YEAR BEGINNING SEPTEMBER 1, 2000.

AMC #	Claim Name	County	County Recording Data	Township	Range	Section
11413	Wednesday Hope #4	Yavapai	1015 726	9.5N 10N	2E 2E	20 32
48976	Aquarius #1	Yavapai	0801 192	10N	2E	7
48977	Aquarius #3	Yavapai	0801 194	10N	2E	7, 18
48978	Aquarius #4	Yavapai	0801 195	10N	2E	18
62606	Aquarius #2	Yavapai	1001 437	10N	2E	7
64830	Cat Claw	Yavapai	0912 239	9N	4W	6
74734	Sharon Lee #1	Yavapai	0912 397	11N	1E	35, 36
74735	Sharon Lee #2	Yavapai	0912 398	11N	1E	35
74736	Sharon Lee #3	Yavapai	0912 399	10N	1E	2
74737	Sharon Lee #4	Yavapai	0912 400	10N	1E	1, 2
76951	Merciful Heavens #2	Yavapai	0956 72	12N 11N	1W 1W	33 4
82213	Bean Bag #1	Yavapai	0965 338	12N	1W	28
89414	Bean Bag #2	Yavapai	1249 413	12N	1W	28
89420	Wolf 1	Yavapai	0961 673	11.5N	1E	31
89421	Wolf 2	Yavapai	0961 674	11.5N	1E	31
89422	Wolf 3	Yavapai	0961 675	11.5N	1E	31
89423	Wolf 4	Yavapai	0961 676	11.5N	1E	31
92803	Goodwin #1	Yavapai	1058 779	12N	1W	28, 33
95198	Gold Palace I	Yavapai	1256 447-448	12N	1W	19
95199	Gold Palace II	Yavapai	1256 450-451	12N	1W	19
95200	Gold Palace III	Yavapai	1256 453-454	12N	1W	19
95201	Gold Palace IV	Yavapai	1256 456-457	12N	1W	19
95202	Gold Palace V	Yavapai	1256 459-460	12N	1W	19
95203	More Than Lot Of Rock	Yavapai	1256 462-463	12N	1W	19
95204	Lots Of Rock	Yavapai	1256 465-466	12N	1W	19
95205	Gold Palace VIII	Yavapai	1256 468-469	12N	1W	30
96051	JDR 1	Yavapai	1267 825-826	12.5N	2W	21

The name and address of the owners of the Claim for which this is prepared is

Roadrunner Prospector's Club Inc.
P.O. Box 56804
Phoenix, AZ. 85079



Signature: Lauren W. Carter (Agent) *Agreed this 27th day of July, 2000*
Douglas Meyers

(27)

When recorded mail to:

Name: Roadrunner Prospector's Club

Address: P.O. Box 56804

City/State/Zip: Phoenix, AZ. 85079

RECEIVED
OFFICE
AUG 23 12:59
PHOENIX, ARIZONA

MAINTENANCE FEE PAYMENT IN LIEU OF ASSESSMENT WORK FOR THE UPCOMING ASSESSMENT YEAR BEGINNING SEPTEMBER 1, 2000.


AMC #	Claim Name	County	County Recording Data	Township	Range	Section
96052	JDR 2	Yavapai	1267 827-828	12.5N	2W	21
96053	JDR 3	Yavapai	1267 829-830	12.5N 13N	2W 2W	21 33
102389	Mandella 2 & 3	Yavapai	1293 289-290	10N	2E	30
112605	Laura Kay #1	Yavapai	1331 563-565	10N	1E	12,13
112606	Janet Lynn #2	Yavapai	1331 561	10N	1E	12,13
126534	Mandella 6	Yavapai	1371 335-336	10N	2E	31
126535	Mandella 7	Yavapai	1437 985	10N	2E	30
126536	Mandella 8	Yavapai	1371 339-340	10N	2E	30
126537	Mandella 9	Yavapai	1371 341-342	10N	2E	30
126538	Mandella 10	Yavapai	1371 343-344	10N	2E	31
129334	Mandella 12	Yavapai	1376 706-708	10N	2E	30
130489	Protecto #2	Yavapai	1381 826-827	12N	1W	33
142356	Donkey Mine #4	Yavapai	1422 292-293	12N	1W	33
157621	Mandella 14	Yavapai	1436 981-982	10N	2E	30
170911	Wednesday Hope #1	Yavapai	1467 691	10N	2E	31
174224	Big Rock #1	Yavapai	1469 76-77	12N	1W	12,11
174225	Big Rock #2	Yavapai	1469 78-79	12N	1W	10
191670	Roadrunner #1	Yavapai	1514 754-755	12.5N	1W	25
191671	Roadrunner #2	Yavapai	1514 756-757	12.5N	1W	25
196365	Turkey Buzzard #1	Yavapai	1529 712	11N	3E	30
235841	Betty 4	Yavapai	1713 778	12N	1W	14
235842	Betty 5	Yavapai	1713 780	12N	1W	14
236096	Gary's Place #1A	Yavapai	1714 194	12N	1W	14
244561	Gold Dust #2	Yavapai	1781 512	11N	3E	30
254410	JackAss	Yavapai	20570	11N	1E	Unsurveyed
254411	Hinny	Yavapai	20571	11N	1E	Unsurveyed
254412	Jenny	Yavapai	20569	11N	1E	Unsurveyed
258455	Turkey Buzzard Ext.	Yavapai	1838 870	11N	3E	30

The name and address of the owners of the Claim for which this is

Roadrunner Prospector's Club Inc.

P.O. Box 56804

Phoenix, AZ. 85079



10-1-00

Signature: Lauren W. Carter (Agent) Signed this 27th day of July, 2000
Douglas Meyers

28

ENTERED INTO COMPUTER

AUG 25 2000

When recorded mail to:

Name: Roadrunner Prospector's Club

Address: P.O. Box 56804


City/State/Zip: Phoenix, AZ. 85079

MAINTENANCE FEE PAYMENT IN LIEU OF ASSESSMENT WORK FOR THE UPCOMING ASSESSMENT YEAR BEGINNING SEPTEMBER 1, 2000.

AMC #	Claim Name	County	County Recording Data	Township	Range	Section
38911 ✓	Diablo Placer	LaPaz	1089 958-959	4N	20W	24,25
232554 ✓	Megan Rose	LaPaz	85 16	4N	20W	26
248830 ✓	Sleeper	LaPaz	86 102	4N	20W	26
248832 ✓	Downstream	LaPaz	86 0567	4N	20W	26
259813 ✓	D6 Placer	LaPaz	86 4195	4N	20W	26
259814 ✓	Eastside Placer	LaPaz	86 4196	4N	20W	23
259815 ✓	Freeway Placer	LaPaz	86 4179	4N	20W	25
292017 ✓	C-6 Placer	LaPaz	86 6719	4N	20W	23
292924 ✓	CD7 Placer	LaPaz	86 6943	4N	20W	14,15,23

9

RECEIVED
CLERK'S OFFICE
2000 AUG 23 12:56
PHOENIX, ARIZONA



The name and address of the owners of the Claim for which this is prepared is

Roadrunner Prospector's Club Inc.
P.O. Box 56804
Phoenix, AZ. 85079

Signature: Lauren W. Carter (Agent)

State of Ariz
County of Maricopa
Signed this 27th day of July, 2000
Douglas Meyers

ENTERED INTO COMPUTER
83 AUG 25 2000

When recorded mail to:

Name: Roadrunner Prospector's Club

Address: P.O. Box 56804

City/State/Zip: Phoenix, AZ. 85079

MAINTENANCE FEE PAYMENT IN LIEU OF ASSESSMENT WORK FOR THE UPCOMING ASSESSMENT YEAR BEGINNING SEPTEMBER 1, 2000.

AMC #	Claim Name	County	County Recording Data	Township	Range	Section
326754	Keystone #1	Pinal	1922 836	5S	15E	4
326755	Keystone #2	Pinal	1922 838	5S	15E	4
326756	Keystone #3	Pinal	1922 840	5S	15E	4
326757	Keystone #4	Pinal	1922 842	5S	15E	4
326758	Keystone #5	Pinal	1922 844	5S	15E	4
326759	Keystone #6	Pinal	1922 846	5S	15E	4
326760	Keystone #7	Pinal	1922 848	5S	15E	4
326761	Keystone #8	Pinal	1922 850	5S	15E	4
326762	Keystone #9	Pinal	1922 852	5S	15E	4
326763	Keystone #10	Pinal	1922 854	5S	15E	4
326764	Keystone #11	Pinal	1922 856	5S	15E	4
326765	Keystone #12	Pinal	1922 858	5S	15E	4
326766	Keystone #13	Pinal	1922 860	5S	15E	4
326767	Keystone #14	Pinal	1922 862	5S	15E	4
326768	Keystone #15	Pinal	1922 864	4S	15E	33
326769	Keystone #16	Pinal	1922 866	4S	15E	33
326770	Keystone #17	Pinal	1922 868	4S	15E	33
326771	Keystone #18	Pinal	1922 870	4S	15E	33

RECEIVED
 BLM / RANGE OFFICE
 2000 AUG 23 P 12:58
 PHOENIX, ARIZONA

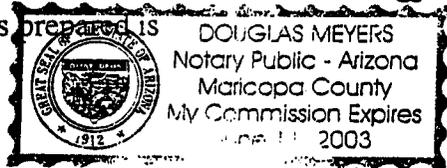
VERIFIED
Sp 10.1.00

The name and address of the owners of the Claim for which this is prepared is

Roadrunner Prospector's Club Inc.

P.O. Box 56804

Phoenix, AZ. 85079



Signature: Lauren W. Carter (Agent) *Agreed this 27th day of July, 2000*
Douglas Meyers

ENTERED INTO COMPUTER

JB AUG 25 2000

18

When recorded mail to:

Name: Roadrunner Prospector's Club

Address: P.O. Box 56804

City/State/Zip: Phoenix, AZ 85079

PHOENIX, ARIZONA

MAINTENANCE FEE PAYMENT IN LIEU OF ASSESSMENT WORK FOR THE UPCOMING ASSESSMENT YEAR BEGINNING SEPTEMBER 1, 2000.


AMC #	Claim Name	County	County Recording Data	Town-Ship	Range	Section
126406 -	La Siesta #2	Maricopa	15049 221-222	7N	3W	30
247112 -	Sando	Maricopa	85 0559653	7N	3W	28
291104 -	Cass #2	Maricopa	92 0366284	7N	3W	29
308433 -	Ocotillo #1	Maricopa	90 0506459	7N	3W	17, 20
308434 -	Ocotillo #2	Maricopa	90 0506460	7N	3W	17, 18
326311 -	Carrie #1	Maricopa	93 0174157	7N	3W	31
326312 -	Carrie #2	Maricopa	93 0174158	7N	3W	31
326313 -	Carrie #3	Maricopa	93 0174160	7N	3W	30
326314 -	Carrie #4	Maricopa	93 0174159	7N	3W	30
326315 -	Pennyweight #1	Maricopa	93 0174148	7N	3W	29
326316 -	Pennyweight #2	Maricopa	93 0174156	7N	3W	29
326317 -	Gold Club #1	Maricopa	93 0174154	7N	4W	13
326318 -	Gold Club #2	Maricopa	93 0174151	7N	4W	13
326319 -	Pat	Maricopa	93 0174152	7N	3W	31
326322 -	Double R	Maricopa	93 0174149	6N	4W	12
326323 -	Jake #1	Maricopa	93 0174147	7N	3W	29
326324 -	Jake #2	Maricopa	93 0174146	7N	3W	29
326325 -	Jake #3	Maricopa	93 0174145	7N	3W	29
326326 -	Ocotillo #3	Maricopa	93 0174155	7N	3W	17
326327 -	Pilgram #1	Maricopa	93 0174153	7N	3W	31
326772 -	Range Bull # 1	Maricopa	93 0363063	7N	3W	21
327930 -	Red Bird # 7	Maricopa	93 0897433	7N	3W	17
327931 -	Red Bird # 8	Maricopa	93 0897432	7N	3W	20
328302 -	Red Bird # 9	Maricopa	93 0897431	7N	3W	17
328303 -	Red Bird # 10	Maricopa	93 0819961	7N	3W	17
328698 -	Cass #4	Maricopa	93 0885578	7N	3W	29
328699 -	Cass #5	Maricopa	93 0885577	7N	3W	29
328700 -	Cass #6	Maricopa	93 0885576	7N	3W	29

The name and address of the owners of the Claim for which this is prepared is

Roadrunner Prospector's Club Inc.

P.O. Box 56804

Phoenix, AZ. 85079



Signature:

Lauren W. Carter (Agent)

*Signed this 27th of July, 2000
Douglas Meyers*

(28)

ENTERED INTO COMPUTER

83 AUG 25 2000

When recorded mail to:

Name: Roadrunner Prospector's Club

Address: P.O. Box 56804

City/State/Zip: Phoenix, AZ. 85079

RECORDED
COUNTY CLERK'S OFFICE
7000 AUG 23 P 12: 59
PHOENIX, ARIZONA

MAINTENANCE FEE PAYMENT IN LIEU OF ASSESSMENT WORK FOR THE UPCOMING ASSESSMENT YEAR BEGINNING SEPTEMBER 1, 2000.


AMC #	Claim Name	County	County Recording Data	Township	Range	Section
258456	Turkey Buzzard #2	Yavapai	1838 872	11N	3E	30
258457	Turkey Buzzard #3	Yavapai	1838 874	11N	3E	30
258458	Turkey Buzzard #4	Yavapai	1838 876	11N	3E	30
280730	Camp #1	Yavapai	2016 295	12N	1W	28,33
280731	Camp #2	Yavapai	2017 343-344	12N	1W	33
281321	Camp #3	Yavapai	2017 952	12N	1W	28
281322	Camp #4	Yavapai	2017 954	12N	1W	28
300332	Wolf 5	Yavapai	2208 526-527	11.5N	1E	31
300333	Wolf 6	Yavapai	2208 524-525	11N	1E	6
313839	RR Humbug #1	Yavapai	2352 464	8N	1E	31
313840	RR Humbug #2	Yavapai	2352 401	8N	1E	31
314304	Oro De Valenzuela	Yavapai	3436 378-002	11N	1E	14
314631	RR Humbug #3	Yavapai	2360 845	8N	1E	29,30,31
316493	Aquarius Extension	Yavapai	2402 767	10N	2E	18
321061	Lefty #2	Yavapai	2479 560-561	8N	1E	30
327992	Hidden Treasure	Yavapai	2702 537-538	12N	2W	25,30,36
328593	CeeDee #2	Yavapai	2742 961	8N	1W	5
328594	CeeDee #3	Yavapai	2742 963	8N	1W	5
328595	CeeDee #4	Yavapai	2742 965	8N	1W	5
328597	CeeDee #7	Yavapai	2742 969	8N	1W	4
328598	CeeDee #8	Yavapai	2742 971	8N	1W	4
328600	D. Udder 2	Yavapai	2742 975	8N	1W	14
328601	D. Udder 3	Yavapai	2742 977	8N	1W	14
328602	D. Udder 4	Yavapai	2742 979	8N	1W	14
328603	D. Udder 5	Yavapai	2742 981	8N	1W	23
328604	D. Udder 6	Yavapai	2742 983	8N	1W	23
328605	Burro #1	Yavapai	2742 988-989	12N	1W	33
328606	Burro #2	Yavapai	2742 986-978	11N	1W	4
328690	Calf #2	Yavapai	2746 689	8N	1W	10

The name and address of the owners of the Claim for which this is prepared is

Roadrunner Prospector's Club Inc.

P.O. Box 56804

Phoenix, AZ. 85079



Signature: Lauren W. Carter (Agent)

Signed This 27th day of July, 2000
Douglas Meyers

ENTERED INTO COMPUTER

AUG 25 2000 Page 3 of 5

29

When recorded mail to:

Name: Roadrunner Prospector's Club OFFICE

Address: P.O. Box 56804

City/State/Zip: Phoenix, AZ 85079 P 12: 59

PHOENIX, ARIZONA

MAINTENANCE FEE PAYMENT IN LIEU OF ASSESSMENT WORK FOR THE UPCOMING ASSESSMENT YEAR BEGINNING SEPTEMBER 1, 2000.


AMC #	Claim Name	County	County Recording Data	Township	Range	Section
328691	Calf #3	Yavapai	2746 691	8N	1W	10
328692	Calf #4	Yavapai	2746 693	8N	1W	10
328693	Calf #5	Yavapai	2746 695	8N	1W	10
328694	D. Udder 7	Yavapai	2746 697	8N	1W	23
328695	D. Udder 8	Yavapai	2746 699	8N	1W	23
328696	D. Udder 9	Yavapai	2746 701	8N	1W	14
328703	CeeDee #1	Yavapai	2746 703	8N	1W	5
328704	CeeDee #5	Yavapai	2746 705	8N	1W	5
328705	Genes Dream	Yavapai	2746 707-708	9.5N	2E	20,21
329318	Blasted Flats	Yavapai	2777 216	11N	1W	4
329388	Bad Luck	Yavapai	2780 912-913	12N	1W	14 23
329389	No Luck	Yavapai	2780 914-915	12N	1W	23
329390	Good Luck	Yavapai	2780 916-917	12N	1W	23 24
329391	Great Luck	Yavapai	2780 918-919	12N	1W	24
329392	Clinton	Yavapai	2780 920-921	12N	1W	30
				12N	2W	25
329393	Clyde	Yavapai	2780 922-923	12N	1W	30
				12N	2W	25
329394	Bonny	Yavapai	2780 924-925	2N	1W	30
335315	Lady Bug	Yavapai	3072 835-003	13N	2W	33
336288	Brave #1	Yavapai	3124 365-366	10N	2W	6
336289	Brave #2	Yavapai	3124 367-368	10N	2W	6
336290	Brave #3	Yavapai	3124 369-370	10N	2W	6
336291	Brave #4	Yavapai	3124 371-372	10N	2W	6
344338	Ambush Canyon	Yavapai	3353 481-482	7N	2W	10
344339	Hideout	Yavapai	3353 483-484	7N	2W	10
344340	Hold-up Creek	Yavapai	3353 485-486	7N	2W	10
344341	Picnic Placer	Yavapai	3353 487-488	7N	2W	10
344342	Kathi's Place	Yavapai	3353 489-490	7N	2W	11

The name and address of the owners of the Claim for which this is prepared is

Roadrunner Prospector's Club Inc.

P.O. Box 56804

Phoenix, AZ. 85079



Signature:

Lauren W. Porter (Agent)

*Agreed to the 27th day of July, 2000
Douglas Meyers*

ENTERED INTO COMPUTER Page 4 of 5
AUG 25 2000

27

When recorded mail to:

Name: Roadrunner Prospector's Club

Address: P.O. Box 56804

City/State/Zip: Phoenix, AZ. 85079

MAINTENANCE FEE PAYMENT IN LIEU OF ASSESSMENT WORK FOR THE UPCOMING ASSESSMENT YEAR BEGINNING SEPTEMBER 1, 2000.

AMC #	Claim Name	County	County Recording Data	Township	Range	Section
344343	Tres Creeks	Yavapai	3353 491-492	7N	2W	10
344344	Bitter Creek Stage Stop	Yavapai	3353 461-462	7N	2W	9
344345	Dos Creeks	Yavapai	3353 463-464	7N	2W	9
344346	Grand View	Yavapai	3353 465-466	7N	2W	9
344347	Patty Lou	Yavapai	3353 467-468	7N	2W	9
344348	Up There	Yavapai	3353 469-470	7N	2W	9
344349	Wild Burro	Yavapai	3353 471-472	7N	2W	9
344350	Bitter Creek Flats	Yavapai	3353 473-474	7N	2W	11
344351	Champie	Yavapai	3353 475-476	8N	1W	28
344352	Horseshoe Bend	Yavapai	3353 477-478	8N	1W	28
344353	Red Creek	Yavapai	3353 479-480	8N	1W	28
345304	Resort # 1	Yavapai	3426 885-002	8N	1W	23
345305	Resort # 2	Yavapai	3426 885-002	8N	1W	23

PHOENIX, ARIZONA

2000 AUG 23 P 12: 59


RECEIVED
BLM STATE OFFICE

The name and address of the owners of the Claim for which this is prepared

Roadrunner Prospector's Club Inc.

P.O. Box 56804

Phoenix, AZ. 85079



Signature: Lauren W. Carter (Agent) Signed This 27th day of July, 2000
Douglas Meyers

ENTERED INTO COMPUTER Page 5 of 5
AUG 25 2000

(13)

When recorded mail to:

Name: Roadrunner Prospector's Club

Address: P.O. Box 56804

City/State/Zip: Phoenix, AZ. 85079

MAINTENANCE FEE PAYMENT IN LIEU OF ASSESSMENT WORK FOR THE UPCOMING ASSESSMENT YEAR BEGINNING SEPTEMBER 1, 2000.

AMC #	Claim Name	County	County Recording Data	Town-Ship	Range	Section
328701	Cass #7	Maricopa	93 0885575	7N	3W	29
328702	Cass #8	Maricopa	93 0885574	7N	3W	29
329013	Jake #4	Maricopa	94 0021775	7N	3W	29
329020	RR #1	Maricopa	94 0021782	6N	4W	1
329021	RR #2	Maricopa	94 0021783	6N	4W	1
329022	RR #3	Maricopa	94 0021784	6N	4W	1
329023	RR #4	Maricopa	94 0021785	6N	4W	1
329800	Gypsy Moth 1	Maricopa	94 0218517	7N	3W	21
329801	Gypsy Moth 2	Maricopa	94 0218518	7N	3W	21
331233	Red Basin #1	Maricopa	94 0383049	6N	6W	26
333426	La Siesta #1	Maricopa	94 0185054	7N	3W	30
333427	La Siesta #3	Maricopa	94 0185054	7N	3W	30
338207	Seven Grand	Maricopa	98 0139764	7N	4W	25
339964	RR #5	Maricopa	96 0488373	6N	4W	1
339965	RR #6	Maricopa	96 0488374	6N	4W	1
350275	Gold Bug	Maricopa	98 0535738	6N	6W	26
350276	Gold Master	Maricopa	98 0535739	6N	6W	26
350277	Mine Lab	Maricopa	98 0535740	6N	6W	26
350278	Lobo	Maricopa	98 0535741	6N	6W	26
350279	Webster Mine	Maricopa	98 0535742	6N	6W	26
350280	Whistler	Maricopa	98 0535743	6N	6W	26
350281	Wickenburg	Maricopa	98 0535744	6N	6W	26

The name and address of the owners of the Claim for which this is prepared is

Roadrunner Prospector's Club Inc.
P.O. Box 56804
Phoenix, AZ. 85079



RECEIVED
BLM STATE OFFICE
2000 AUG 23 P 12:48
PHOENIX, ARIZONA

Signature: Laura W. Carter (agent) Signed this 27th day of July, 2000
Douglas Meyers

ENTERED INTO COMPUTER
AUG 25 2000

22

When recorded mail to:

Name: Roadrunner Prospector's Club


Address: P.O. Box 56804

City/State/Zip: Phoenix, AZ. 85079

**MAINTENANCE FEE PAYMENT IN LIEU OF ASSESSMENT WORK FOR THE UPCOMING
ASSESSMENT YEAR BEGINNING SEPTEMBER 1, 2000.**

AMC #	Claim Name	County	County Recording Data	Township	Range	Section
347608	Johnnie Lee	Pima	10610 574	19 S	16E	28
347609	Tom's Place	Pima	10610 578	19 S	16E	28

RECEIVED
BLM AZ STATE OFFICE
2000 AUG 23 P 12: 58
PHOENIX, ARIZONA



The name and address of the owners of the Claim for which this is prepared is

Roadrunner Prospector's Club Inc.

P.O. Box 56804

Phoenix, AZ. 85079

Signature: Laurin W. Carter (Agent)

Signed This 27th day of July, 2000
Douglas Meyers

②

ENTERED INTO COMPUTER Page 1 of 1

83 AUG 25 2000

United States Department of the Interior
Bureau of Land Management
 BUSINESS & SUPPORT SVCS DIV
 222 N CENTRAL AVE
 PHOENIX, AZ 85004 -2203
 Phone: (602) 417-9200

Receipt	
No.	174834

Transaction #: 188046
 Date of Transaction: 08/23/2000

CUSTOMER: ROADRUNNER PROSPECTO
 BOX 56804
 PHOENIX, AZ 85079

LINE #	QTY	COMMODITY / SUBJECT / ACTION / PRODUCT	REMARKS	UNIT PRICE	TOTAL
1	1	LOCATABLE MINERALS / MINING CLAIMS-ACCOUNTS/UNADJUDICATED / MINING CLAIM MONEY RECEIVED (455)	MAINT 2001 (210)	- n/a -	\$21,000.00
TOTAL:					\$21,000.00

PAYMENT INFORMATION			
1	AMOUNT:	\$21,000.00	POSTMARKED: N/A
	TYPE:	CHECK	RECEIVED: 08/23/2000
	CHECK NO.:	4237	
	NAME:	ROADRUNNER PROSPECTO BOX 56804 PHOENIX AZ 85079	

REMARKS

CASE SERIAL NUMBER INFORMATION		
TRNS #	LINE #	CASES
188046	1	AMC38911

This receipt was generated by the automated BLM Collections and Billings System and is a paper representation of a portion of the official electronic record contained therein.

When recorded mail to:

829800

6311
528689

Name: Roadrunner Prospector's Club

Address: P.O. Box 56804 328593

City/State/Zip: Phoenix, AZ. 85079

329388

328302

329318

329013

126405 2-554

36282
127466

247112 248793

291104

259812

308433

326772 292924

326754 292017

RECEIVED
B.L.M. STATE OFFICE

1999 AUG 19 A 10:32

PHOENIX, ARIZONA

MAINTENANCE FEE PAYMENT IN LIEU OF ASSESSMENT WORK FOR THE UPCOMING ASSESSMENT YEAR BEGINNING SEPTEMBER 1, 1999.

11413

347608

350275

339964

338207

AMC #	Claim Name	County	County Recording Data	Township	Range	Section
36282	Bedrock #1	Gila	340 453-454	1N	13E	11
36283	Bedrock #2	Gila	598 690-691	1N	13E	11
127666	Diamond #1	Gila	598 692-693	1N	13E	14
127668	Diamond #3	Gila	598 694-695	1N	13E	11
127669	Diamond #4	Gila	529 222-223	1N	13E	2
127667	Diamond #2	Gila	598 690-691	1N	13E	14
211542	The Gamble	Gila	601 997-998	1N	13E	11

74734

76950

82212

89414

92803

344338

344344

344350

95198

96051

345304

300332

335315

196365

258455

334288

280730

281321

313836

174224

235841

286096

191670

170911

157621

142355

130488

129334

124534

244561

112605

102389

314304

314624

316493

321061

327992

8/2/00

327930

ENTERED IN COMPUTER

11/1/99

The name and address of the owners of the Claim for which this is prepared is

Roadrunner Prospector's Club Inc.

P.O. Box 56804

Phoenix, AZ, 85079

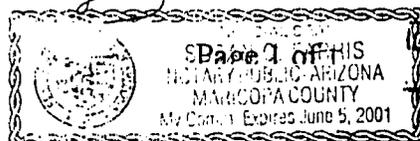
THIS IS NOT A CHANGE OF ADDRESS

Signature: [Handwritten Signature]

STATE OF ARIZONA
COUNTY OF MARICOPA

This instrument was acknowledged before me this 19 day of Aug. 1999 by James King

witness whereof I herewith set my hand and official seal.



7 KC

When recorded mail to:

Name: Roadrunner Prospector's Club
Address: P.O. Box 56804
City/State/Zip: Phoenix, AZ. 85079

RECEIVED
B.L.M. AZ STATE OFFICE

1999 AUG 19 A 10: 32

PHOENIX, ARIZONA

MAINTENANCE FEE PAYMENT IN LIEU OF ASSESSMENT WORK FOR THE UPCOMING ASSESSMENT YEAR BEGINNING SEPTEMBER 1, 1999.

AMC #	Claim Name	County	County Recording Data	Township	Range	Section
38911	Diablo Placer	LaPaz	1089 958-959	4N	20W	24,25
232554	Megan Rose	LaPaz	85 16	4N	20W	26
248830	Sleeper	LaPaz	86 102	4N	20W	26
248832	Downstream	LaPaz	86 0567	4N	20W	26
259813	D6 Placer	LaPaz	86 4195	4N	20W	26
259814	Eastside Placer	LaPaz	86 4196	4N	20W	23
259815	Freeway Placer	LaPaz	86 4179	4N	20W	25
292017	C-6 Placer	LaPaz	86 6719	4N	20W	23
292924	CD7 Placer	LaPaz	86 6943	4N	20W	14,15,23

8/2/00
ENTERED IN COMPUTER
11/1/99

The name and address of the owners of the Claim for which this is prepared is


Roadrunner Prospector's Club Inc.
P.O. Box 56804
Phoenix, AZ. 85079

THIS IS NOT A CHANGE OF ADDRESS

Signature: [Handwritten Signature]

STATE OF ARIZONA
COUNTY OF MARICOPA

This instrument was acknowledged before me this 19 day of July, 1999, by [Handwritten Name] in witness whereof I herewith set my hand and official seal.
[Handwritten Name], NOTARY PUBLIC



9 KC

When recorded mail to:

Name: Roadrunner Prospector's Club

Address: P.O. Box 56804

City/State/Zip: Phoenix, AZ. 85079

RECEIVED
B.L.M. STATE OFFICE

1999 AUG 19 A 10: 32

PHOENIX, ARIZONA

MAINTENANCE FEE PAYMENT IN LIEU OF ASSESSMENT WORK FOR THE UPCOMING ASSESSMENT YEAR BEGINNING SEPTEMBER 1, 1999.

AMC #	Claim Name	County	County Recording Data	Town-Ship	Range	Section
126406 ✓	La Siesta #2	Maricopa	15049 221-222	7N	3W	30
247112 ✓	Sando	Maricopa	85 0559653	7N	3W	28
291104 ✓	Cass #2	Maricopa	92 0366284	7N	3W	29
308433 ✓	Ocotillo #1	Maricopa	90 0506459	7N	3W	17 20
308434 ✓	Ocotillo #2	Maricopa	90 0506460	7N	3W	17,18
326311 ✓	Carrie #1	Maricopa	93 0174157	7N	3W	31
326312 ✓	Carrie #2	Maricopa	93 0174158	7N	3W	31
326313 ✓	Carrie #3	Maricopa	93 0174160	7N	3W	30
326314 ✓	Carrie #4	Maricopa	93 0174159	7N	3W	30
326315 ✓	Pennyweight #1	Maricopa	93 0174148	7N	3W	29
326316 ✓	Pennyweight #2	Maricopa	93 0174156	7N	3W	29
326317 ✓	Gold Club #1	Maricopa	93 0174154	7N	4W	13
326318 ✓	Gold Club #2	Maricopa	93 0174151	7N	4W	13
326319 ✓	Pat	Maricopa	93 0174152	7N	3W	31
326322 ✓	Double R	Maricopa	93 0174149	6N	4W	12
326323 ✓	Jake #1	Maricopa	93 0174147	7N	3W	29
326324 ✓	Jake #2	Maricopa	93 0174146	7N	3W	29
326325 ✓	Jake #3	Maricopa	93 0174145	7N	3W	29
326326 ✓	Ocotillo #3	Maricopa	93 0174155	7N	3W	17
326327 ✓	Pilgram #1	Maricopa	93 0174153	7N	3W	31
326772 ✓	Range Bull # 1	Maricopa	93 0363063	7N	3W	21
327930 ✓	Red Bird # 7	Maricopa	93 0897433	7N	3W	17
327931 ✓	Red Bird # 8	Maricopa	93 0897432	7N	3W	20
328302 ✓	Red Bird # 9	Maricopa	93 0897431	7N	3W	17
328303 ✓	Red Bird # 10	Maricopa	93 0819961	7N	3W	17
328698 ✓	Cass #4	Maricopa	93 0885578	7N	3W	29
328699 ✓	Cass #5	Maricopa	93 0885577	7N	3W	29
328700 ✓	Cass #6	Maricopa	93 0885576	7N	3W	29

The name and address of the owners of the Claim for which this is prepared is

Roadrunner Prospector's Club Inc.


P.O. Box 56804

Phoenix, AZ. 85079

THIS IS NOT A CHANGE OF ADDRESS

8/2/00
ENTERED IN COMPUTER
11/1/99 SC KC

Signature: David King (Agent)



STATE OF ARIZONA
NOTARY PUBLIC
AUG 19 1999
David King
S-C Farris

When recorded mail to:

Name: Roadrunner Prospector's Club

Address: P.O. Box 56804

City/State/Zip: Phoenix, AZ, 85079

RECEIVED
B.L.M. STATE OFFICE

1999 AUG 19 A 10: 34

PHOENIX, ARIZONA

MAINTENANCE FEE PAYMENT IN LIEU OF ASSESSMENT WORK FOR THE UPCOMING ASSESSMENT YEAR BEGINNING SEPTEMBER 1, 1999.

AMC #	Claim Name	County	County Recording Data	Town-Ship	Range	Section
328701	Cass #7	Maricopa	93 0885575	7N	3W	29
328702	Cass #8	Maricopa	93 0885574	7N	3W	29
329013	Jake #4	Maricopa	94 0021775	7N	3W	29
329020	RR #1	Maricopa	94 0021782	6N	4W	1
329021	RR #2	Maricopa	94 0021783	6N	4W	1
329022	RR #3	Maricopa	94 0021784	6N	4W	1
329023	RR #4	Maricopa	94 0021785	6N	4W	1
329800	Gypsy Moth 1	Maricopa	94 0218517	7N	3W	21
329801	Gypsy Moth 2	Maricopa	94 0218518	7N	3W	21
331233	Red Basin #1	Maricopa	94 0383049	6N	6W	26
333426	La Siesta #1	Maricopa	94 0185054	7N	3W	30
333427	La Siesta #3	Maricopa	94 0185054	7N	3W	30
338207	Seven Grand	Maricopa		7N	4W	25
339964	RR #5	Maricopa	96 0488373	6N	4W	1
339965	RR #6	Maricopa	96 0488374	6N	4W	1
350275	Gold Bug	Maricopa	98 0535738	6N	6W	26
350276	Gold Master	Maricopa	98 0535739	6N	6W	26
350277	Mine Lab	Maricopa	98 0535740	6N	6W	26
350278	Lobo	Maricopa	98 0535741	6N	6W	26
350279	Webster Mine	Maricopa	98 0535742	6N	6W	26
350280	Whistler	Maricopa	98 0535743	6N	6W	26
350281	Wickenburg	Maricopa	98 0535744	6N	6W	26

8/2/00
ENTERED IN COMPUTER
11/98

The name and address of the owners of the Claim for which this is prepared is

Roadrunner Prospector's Club Inc.
P.O. Box 56804
Phoenix, AZ, 85079

THIS IS NOT A CHANGE OF ADDRESS

Signature: [Handwritten Signature]



STATE OF ARIZONA
COUNTY OF MARICOPA

This instrument was acknowledged before me this 19 day of August 1999, by [Handwritten Name]
In witness whereof I herewith set my hand and official seal.
[Handwritten Signature], NOTARY PUBLIC

22 KC

When recorded mail to:

Name: Roadrunner Prospector's Club

Address: P.O. Box 56804

City/State/Zip: Phoenix, AZ. 85079

RECEIVED
B.L.M. AZ STATE OFFICE

1999 AUG 19 A 10: 34

PHOENIX, ARIZONA

MAINTENANCE FEE PAYMENT IN LIEU OF ASSESSMENT WORK FOR THE UPCOMING ASSESSMENT YEAR BEGINNING SEPTEMBER 1, 1999.

AMC #	Claim Name	County	County Recording Data	Township	Range	Section
347608	Johnnie Lee	Pima	10610 574	19 S	16E	28
347609	Tom's Place	Pima	10610 578	19 S	16E	28

L 8/2/00
ENTERED IN COMPUTER
11/1/99
[Signature]

The name and address of the owners of the Claim for which this is prepared is

Roadrunner Prospector's Club Inc.

P.O. Box 56804

Phoenix, AZ. 85079


THIS IS NOT A CHANGE OF ADDRESS

2 KC

Signature: *[Handwritten Signature]*

STATE OF ARIZONA
COUNTY OF MARICOPA } ss.

This instrument was acknowledged before me this 19 day of Aug, 1999, by [Handwritten Name]
In witness whereof, I have set my hand and official seal
[Handwritten Signature], NOTARY PUBLIC



When recorded mail to:

Name: Roadrunner Prospector's Club

Address: P.O. Box 56804

City/State/Zip: Phoenix, AZ. 85079

RECEIVED
B.L.M. STATE OFFICE

1999 AUG 19 A 10: 34

PHOENIX, ARIZONA

MAINTENANCE FEE PAYMENT IN LIEU OF ASSESSMENT WORK FOR THE UPCOMING ASSESSMENT YEAR BEGINNING SEPTEMBER 1, 1999.

AMC #	Claim Name	County	County Recording Data	Township	Range	Section
326754	Keystone #1	Pinal	1922 836	5S	15E	4
326755	Keystone #2	Pinal	1922 838	5S	15E	4
326756	Keystone #3	Pinal	1922 840	5S	15E	4
326757	Keystone #4	Pinal	1922 842	5S	15E	4
326758	Keystone #5	Pinal	1922 844	5S	15E	4
326759	Keystone #6	Pinal	1922 846	5S	15E	4
326760	Keystone #7	Pinal	1922 848	5S	15E	4
326761	Keystone #8	Pinal	1922 850	5S	15E	4
326762	Keystone #9	Pinal	1922 852	5S	15E	4
326763	Keystone #10	Pinal	1922 854	5S	15E	4
326764	Keystone #11	Pinal	1922 856	5S	15E	4
326765	Keystone #12	Pinal	1922 858	5S	15E	4
326766	Keystone #13	Pinal	1922 860	5S	15E	4
326767	Keystone #14	Pinal	1922 862	5S	15E	4
326768	Keystone #15	Pinal	1922 864	4S	15E	33
326769	Keystone #16	Pinal	1922 866	4S	15E	33
326770	Keystone #17	Pinal	1922 868	4S	15E	33
326771	Keystone #18	Pinal	1922 870	4S	15E	33

8/2/00
ENTERED IN COMPUTER
11/1/99

18 KC

The name and address of the owners of the Claim for which this is prepared is


Roadrunner Prospector's Club Inc.
P.O. Box 56804
Phoenix, AZ. 85079

THIS IS NOT A CHANGE OF ADDRESS

Signature: [Handwritten Signature]

STATE OF ARIZONA
COUNTY OF MARICOPA

This instrument was acknowledged before me this 19 day of July, 1999, at Phoenix, AZ
In witness whereof I hereunto set my hand and official seal
[Handwritten Signature], NOTARY PUBLIC



When recorded mail to:

Name: Roadrunner Prospector's Club

Address: P.O. Box 56804

City/State/Zip: Phoenix, AZ, 85079

RECEIVED
B.L.M. STATE OFFICE

1999 AUG 19 A 10: 34

PHOENIX, ARIZONA

MAINTENANCE FEE PAYMENT IN LIEU OF ASSESSMENT WORK FOR THE UPCOMING ASSESSMENT YEAR BEGINNING SEPTEMBER 1, 1999.


AMC #	Claim Name	County	County Recording Data	Town-ship	Range	Section
11413	Wednesday Hope #4	Yavapai	1015 726	9.5N 10N	2E 2E	20 32
48976	Aquarius #1	Yavapai	0801 192	10N	2E	7
48977	Aquarius #3	Yavapai	0801 194	10N	2E	7, 18
48978	Aquarius #4	Yavapai	0801 195	10N	2E	18
62606	Aquarius #2	Yavapai	1001 437	10N	2E	7
64830	Cat Claw	Yavapai	0912 239	9N	4W	6
74734	Sharon Lee #1	Yavapai	0912 397	11N	1E	35, 36
74735	Sharon Lee #2	Yavapai	0912 398	11N	1E	35
74736	Sharon Lee #3	Yavapai	0912 399	10N	1E	2
74737	Sharon Lee #4	Yavapai	0912 400	10N	1E	1, 2
76951	Merciful Heavens #2	Yavapai	0956 72	12N 11N	1W 1W	33 4
82213	Bean Bag #1	Yavapai	0965 338	12N	1W	28
89414	Bean Bag #2	Yavapai	1249 413	12N	1W	28
89420	Wolf 1	Yavapai	0961 673	11.5N	1E	31
89421	Wolf 2	Yavapai	0961 674	11.5N	1E	31
89422	Wolf 3	Yavapai	0961 675	11.5N	1E	31
89423	Wolf 4	Yavapai	0961 676	11.5N	1E	31
92803	Goodwin #1	Yavapai	1058 779	12N	1W	28, 33
95198	Gold Palace I	Yavapai	1256 447-448	12N	1W	19
95199	Gold Palace II	Yavapai	1256 450-451	12N	1W	19
95200	Gold Palace III	Yavapai	1256 453-454	12N	1W	19
95201	Gold Palace IV	Yavapai	1256 456-457	12N	1W	19
95202	Gold Palace V	Yavapai	1256 459-460	12N	1W	19
95203	More Than Lot Of Rock	Yavapai	1256 462-463	12N	1W	19
95204	Lots Of Rock	Yavapai	1256 465-466	12N	1W	19
95205	Gold Palace VIII	Yavapai	1256 468-469	12N	1W	30

The name and address of the owners of the Claim for which this is prepared is Roadrunner Prospector's Club Inc.
P.O. Box 56804
Phoenix, AZ, 85079

8/2/00 - all except AMC 89414
ENTERED IN COMPUTER
 not entered on 11/199
 25 KC

THIS IS NOT A CHANGE OF ADDRESS

Signature: [Handwritten Signature]



STATE OF ARIZONA
 COUNTY OF MARICOPA

This instrument was acknowledged before me this 19 day of August 1999 by [Handwritten Name] in witness whereof I hereunto set my hand and official seal [Handwritten Signature], NOTARY PUBLIC

When recorded mail to:

Name: Roadrunner Prospector's Club

Address: P.O. Box 56804

City/State/Zip: Phoenix, AZ. 85079

RECEIVED
B.L.M. STATE OFFICE

1999 AUG 19 A 10: 34

PHOENIX, ARIZONA

MAINTENANCE FEE PAYMENT IN LIEU OF ASSESSMENT WORK FOR THE UPCOMING ASSESSMENT YEAR BEGINNING SEPTEMBER 1, 1999.

AMC #	Claim Name	County	County Recording Data	Town-ship	Range	Section
344343	Tres Creeks	Yavapai	3353 491-492	7N	2W	10
344344	Bitter Creek Stage Stop	Yavapai	3353 461-462	7N	2W	9
344345	Dos Creeks	Yavapai	3353 463-464	7N	2W	9
344346	Grand View	Yavapai	3353 465-466	7N	2W	9
344347	Patty Lou	Yavapai	3353 467-468	7N	2W	9
344348	Up There	Yavapai	3353 469-470	7N	2W	9
344349	Wild Burro	Yavapai	3353 471-472	7N	2W	9
344350	Bitter Creek Flats	Yavapai	3353 473-474	7N	2W	11
344351	Champie	Yavapai	3353 475-476	8N	1W	28
344352	Horseshoe Bend	Yavapai	3353 477-478	8N	1W	28
344353	Red Creek	Yavapai	3353 479-480	8N	1W	28
345304	Resort # 1	Yavapai	3426 885-002	8N	1W	23
345305	Resort # 2	Yavapai	3426 885-002	8N	1W	23

8/2/00
ENTERED IN COMPUTER
11/1/99

The name and address of the owners of the Claim for which this is prepared is

Roadrunner Prospector's Club Inc.
P.O. Box 56804
Phoenix, AZ. 85079


THIS IS NOT A CHANGE OF ADDRESS

13 KC

Signature: [Handwritten Signature]

STATE OF ARIZONA
COUNTY OF MARICOPA

This instrument was acknowledged before me this 19 day of August, 1999 by [Handwritten Name]



witness whereof I hereunto set my hand and official seal
[Handwritten Signature], NOTARY PUBLIC

When recorded mail to:

Name: Roadrunner Prospector's Club

Address: P.O. Box 56804

City/State/Zip: Phoenix, AZ, 85079

RECEIVED
S.L.M. STATE OFFICE

1999 AUG 19 A 10:34

PHOENIX, ARIZONA

MAINTENANCE FEE PAYMENT IN LIEU OF ASSESSMENT WORK FOR THE UPCOMING ASSESSMENT YEAR BEGINNING SEPTEMBER 1, 1999.

AMC #	Claim Name	County	County Recording Data	Township	Range	Section
328691	Calf #3	Yavapai	2746 691	8N	1W	10
328692	Calf #4	Yavapai	2746 693	8N	1W	10
328693	Calf #5	Yavapai	2746 695	8N	1W	10
328694	D. Udder 7	Yavapai	2746 697	8N	1W	23
328695	D. Udder 8	Yavapai	2746 699	8N	1W	23
328696	D. Udder 9	Yavapai	2746 701	8N	1W	14
328703	CeeDee #1	Yavapai	2746 703	8N	1W	5
328704	CeeDee #5	Yavapai	2746 705	8N	1W	5
328705	Genes Dream	Yavapai	2746 707-708	9.5N	2E	20,21
329318	Blasted Flats	Yavapai	2777 216	11N	1W	4
329388	Bad Luck	Yavapai	2780 912-913	12N	1W	14 23
329389	No Luck	Yavapai	2780 914-915	12N	1W	23
329390	Good Luck	Yavapai	2780 916-917	12N	1W	23 24
329391	Great Luck	Yavapai	2780 918-919	12N	1W	24
329392	Clinton	Yavapai	2780 920-921	12N	1W	30
				12N	2W	25
329393	Clyde	Yavapai	2780 922-923	12N	1W	30
				12N	2W	25
329394	Bonny	Yavapai	2780 924-925	2N	1W	30
335315	Lady Bug	Yavapai	3072 835-003	13N	2W	33
336288	Brave #1	Yavapai	3124 365-366	10N	2W	6
336289	Brave #2	Yavapai	3124 367-368	10N	2W	6
336290	Brave #3	Yavapai	3124 369-370	10N	2W	6
336291	Brave #4	Yavapai	3124 371-372	10N	2W	6
344338	Ambush Canyon	Yavapai	3353 481-482	7N	2W	10
344339	Hideout	Yavapai	3353 483-484	7N	2W	10
344340	Hold-up Creek	Yavapai	3353 485-486	7N	2W	10
344341	Picnic Placer	Yavapai	3353 487-488	7N	2W	10
344342	Katti's Place	Yavapai	3353 489-490	7N	2W	11

The name and address of the owners of the Claim for which this is prepared is

Roadrunner Prospector's Club Inc.

P.O. Box 56804

Phoenix, AZ, 85079

THIS IS NOT A CHANGE OF ADDRESS

8/2/00 all except AMC 329318
ENTERED IN COMPUTER
11/1/99 not entered on 11/1/99
27KC


STATE OF ARIZONA
COUNTY OF MARICOPA

This instrument was acknowledged before me this 19 day of

in witness whereof I have hereunto set my hand and official seal

Signature:

David King (Agent)



NOTARY PUBLIC

When recorded mail to:

Name: Roadrunner Prospector's Club
Address: P.O. Box 56804
City/State/Zip: Phoenix, AZ. 85079

RECEIVED
B.L.M. STATE OFFICE

1999 AUG 19 A 10: 34

PHOENIX, ARIZONA

MAINTENANCE FEE PAYMENT IN LIEU OF ASSESSMENT WORK FOR THE UPCOMING ASSESSMENT YEAR BEGINNING SEPTEMBER 1, 1999.

AMC #	Claim Name	County	County Recording Data	Township	Range	Section
258457	Turkey Buzzard #3	Yavapai	1838 874	11N	3E	30
258458	Turkey Buzzard #4	Yavapai	1838 876	11N	3E	30
280730	Camp #1	Yavapai	2016 295	12N	1W	28,33
280731	Camp #2	Yavapai	2017 343-344	12N	1W	33
281321	Camp #3	Yavapai	2017 952	12N	1W	28
281322	Camp #4	Yavapai	2017 954	12N	1W	28
300332	Wolf 5	Yavapai	2208 526-527	11.5N	1E	31
300333	Wolf 6	Yavapai	2208 524-525	11N	1E	6
313839	RR Humbug #1	Yavapai	2352 464	8N	1E	31
313840	RR Humbug #2	Yavapai	2352 401	8N	1E	31
314304	Oro De Valenzuela	Yavapai	3436 378-002	11N	1E	14
314631	RR Humbug #3	Yavapai	2360 845	8N	1E	29,30,31
316493	Aquarius Extension	Yavapai	2402 767	10N	2E	18
321061	Lefty #2	Yavapai	2479 560-561	8N	1E	30
327992	Hidden Treasure	Yavapai	2702 537-538	12N	2W	25,30,36
328593	CeeDee #2	Yavapai	2742 961	8N	1W	5
328594	CeeDee #3	Yavapai	2742 963	8N	1W	5
328595	CeeDee #4	Yavapai	2742 965	8N	1W	5
328597	CeeDee #7	Yavapai	2742 969	8N	1W	4
328598	CeeDee #8	Yavapai	2742 971	8N	1W	4
328600	D. Udder 2	Yavapai	2742 975	8N	1W	14
328601	D. Udder 3	Yavapai	2742 977	8N	1W	14
328602	D. Udder 4	Yavapai	2742 979	8N	1W	14
328603	D. Udder 5	Yavapai	2742 981	8N	1W	23
328604	D. Udder 6	Yavapai	2742 983	8N	1W	23
328605	Burro #1	Yavapai	2742 988-989	12N	1W	33
328606	Burro #2	Yavapai	2742 986-978	11N	1W	4
328690	Calf #2	Yavapai	2746 689	8N	1W	10

The name and address of the owners of the Claim for which this is prepared is

Roadrunner Prospector's Club Inc.
P.O. Box 56804
Phoenix, AZ. 85079

8/2/00
ENTERED IN COMPUTER
11/1/99

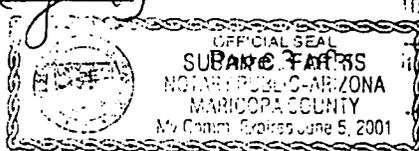
THIS IS NOT A CHANGE OF ADDRESS

Signature:

David King

STATE OF ARIZONA
COUNTY OF MARICOPA

19
David King
NOTARY PUBLIC



28 KC

When recorded mail to:

Name: Roadrunner Prospector's Club
Address: P.O. Box 56804
City/State/Zip: Phoenix, AZ. 85079

RECEIVED
B.L.M. STATE OFFICE

1999 AUG 19 A 10: 34

PHOENIX, ARIZONA

MAINTENANCE FEE PAYMENT IN LIEU OF ASSESSMENT WORK FOR THE UPCOMING ASSESSMENT YEAR BEGINNING SEPTEMBER 1, 1999.

AMC #	Claim Name	County	County Recording Data	Township	Range	Section
96051	JDR 1	Yavapai	1267 825-826	12.5N	2W	21
96052	JDR 2	Yavapai	1267 827-828	12.5N	2W	21
96053	JDR 3	Yavapai	1267 829-830	12.5N 13N	2W 2W	21 33
102389	Mandella 2 & 3	Yavapai	1293 289-290	10N	2E	30
112605	Laura Kay #1	Yavapai	1331 563-565	10N	1E	12,13
112606	Janet Lynn #2	Yavapai	1331 561	10N	1E	12,13
126534	Mandella 6	Yavapai	1371 335-336	10N	2E	31
126535	Mandella 7	Yavapai	1437 985	10N	2E	30
126536	Mandella 8	Yavapai	1371 339-340	10N	2E	30
126537	Mandella 9	Yavapai	1371 341-342	10N	2E	30
126538	Mandella 10	Yavapai	1371 343-344	10N	2E	31
129334	Mandella 12	Yavapai	1376 706-708	10N	2E	30
130489	Protecto #2	Yavapai	1381 826-827	12N	1W	33
142356	Donkey Mine #4	Yavapai	1422 292-293	12N	1W	33
157621	Mandella 14	Yavapai	1436 981-982	10N	2E	30
170911	Wednesday Hope #1	Yavapai	1467 691	10N	2E	31
174224	Big Rock #1	Yavapai	1469 76-77	12N	1W	12,11
174225	Big Rock #2	Yavapai	1469 78-79	12N	1W	10
191670	Roadrunner #1	Yavapai	1514 754-755	12.5N	1W	25
191671	Roadrunner #2	Yavapai	1514 756-757	12.5N	1W	25
196365	Turkey Buzzard #1	Yavapai	1529 712	11N	3E	30
235841	Betty 4	Yavapai	1713 778	12N	1W	14
235842	Betty 5	Yavapai	1713 780	12N	1W	14
236096	Gary's Place #1A	Yavapai	1714 194	12N	1W	14
244561	Gold Dust #2	Yavapai	1781 512	11N	3E	30
258455	Turkey Buzzard Ext.	Yavapai	1838 870	11N	3E	30
258456	Turkey Buzzard #2	Yavapai	1838 872	11N	3E	30

The name and address of the owners of the Claim for which this is prepared is:


Roadrunner Prospector's Club Inc.

P.O. Box 56804

Phoenix, AZ. 85079

THIS IS NOT A CHANGE OF ADDRESS

Signature: [Handwritten Signature]



8/21/00
ENTERED IN COMPUTER

11/1/99
JC

29 KC

9/9
[Handwritten signatures and initials]

UNITED STATES
DEPARTMENT OF THE INTERIOR
BUREAU OF LAND MANAGEMENT

RECEIPT AND ACCOUNTING ADVICE

NO. 2296672
03/13/99

Subject: CLAIM MAINTENANCE FEE 2000 2 10 13 20,700.00

Applicant: ROADRUNNER PROSPECTORS CLUB
3035 N 31ST AVE
PHX AZ 85017

EN 3935
274-2521

Remitter:

Assignor:

LEASE MANAGEMENT DATA										
<input type="checkbox"/> NEW <input type="checkbox"/> UPDATE <input type="checkbox"/> PAYMENT										
ORIGINAL SERIAL NO.	ASG.	TYPE	ST.	CTY.	FUND SYMBOL			ACRES/UNITS	RATE	
AMOUNT	ANV. DATE	EXP. DATE	BILL CYC.	S/C	DISTRICT	NEXT BILL	MISC. DATA	U of M	ACTUAL UNITS	
ASSIGNMENT SERIAL NO.	ASG.	TYPE	ST.	CTY.	FUND SYMBOL			ACRES/UNITS	RATE	
AMOUNT	ANV. DATE	EXP. DATE	BILL CYC.	S/C	DISTRICT	NEXT BILL	MISC. DATA	U of M	ACTUAL UNITS	

APPLY REMITTANCE

ACTION	FUND SYMBOL	CTY.	AMOUNT
FILING FEE			
RENTAL			
UNEARNED			
REFUND			
TOTAL			
AMOUNT DUE			

Remarks:

BY:

DATE:

Lease in Escrow?
 KGS?
 Auto Escalates?
 Auto Renew?

Of Interest?
 Operating Rights?
 Operator
 Bond Filed?

FOR MMS USE ONLY

BILLEE NUMBER		FOREST REFUGE
OCS SECTION CODE		

09414
 292924 92803 248193 324754 329385 -126405
 96051 23 554 347608 329C3 247112
 129333 292017 38911 331232 291104
 When recorded mail to: 95148 ~~XXXXXXXXXX~~ 36282 329800 308433
 Name: Roadrunner Prospector's Club 4830 127666 339964 326311
 Address: P.O. Box 56804 74734 11413 326772
 City/State/Zip: Phoenix, AZ. 85079 76950 48974 335426 328689
 122389 112605 82212 62404 350275
 126534 -130483 142355 157421 170911 174224

**MAINTENANCE FEE PAYMENT IN LIEU OF ASSESSMENT WORK FOR THE
UPCOMING ASSESSMENT YEAR BEGINNING SEPTEMBER 1, 1998.**

191670
196305

AMC #	Claim Name	County	County Data	Town-ship	Range	Section
126406	La Siesta #2	Maricopa	15049 221-222	7N	3W	30
247112	Sando	Maricopa	85 0559653	7N	3W	28
291104	Cass #2	Maricopa	92 0366284	7N	3W	29
308433	Ocotillo #1	Maricopa	90 0506459	7N	3W	17 20
308434	Ocotillo #2	Maricopa	90 0506460	7N	3W	17,18
326311	Carrie #1	Maricopa	93 0174157	7N	3W	31
326312	Carrie #2	Maricopa	93 0174158	7N	3W	31
326313	Carrie #3	Maricopa	93 0174160	7N	3W	30
326314	Carrie #4	Maricopa	93 0174159	7N	3W	30
326315	Pennyweight #1	Maricopa	93 0174148	7N	3W	29
326316	Pennyweight #2	Maricopa	93 0174156	7N	3W	29
326317	Gold Club #1	Maricopa	93 0174154	7N	4W	13
326318	Gold Club #2	Maricopa	93 0174151	7N	4W	13
326319	Pat	Maricopa	93 0174152	7N	3W	31
326322	Double R	Maricopa	93 0174149	6N	4W	12
326323	Jake #1	Maricopa	93 0174147	7N	3W	29
326324	Jake #2	Maricopa	93 0174146	7N	3W	29
326325	Jake #3	Maricopa	93 0174145	7N	3W	29
326326	Ocotillo #3	Maricopa	93 0174155	7N	3W	17
326327	Pilgram #1	Maricopa	93 0174153	7N	3W	31
326772	Range Bull # 1	Maricopa	93 0363063	7N	3W	21
328698	Cass #4	Maricopa	93 0885578	7N	3W	29
328699	Cass #5	Maricopa	93 0885577	7N	3W	29
328700	Cass #6	Maricopa	93 0885576	7N	3W	29
328701	Cass #7	Maricopa	93 0885575	7N	3W	29
328702	Cass #8	Maricopa	93 0885574	7N	3W	29

235841
 236096
 244561
 258455
 280730
 281321
 300322
 313834
 328593
 327992
 336288
 335315
 314026
 314301
 321061
 344350
 344344
 344338
 345304
 328302
 327930
 316493
 329318

VERIFIED

12/15/98

ENTERED IN COMPUTER

The name and address of the owners of the Claim for which this is prepared is

Roadrunner Prospector's Club Inc.


P.O. Box 56804

Phoenix, AZ. 85079

THIS IS NOT A CHANGE OF ADDRESS

Signature:

Paul King Agent
Chae Walker st 25/98



PHOENIX, ARIZONA
 1998 AUG 21 P 2: 38
 RECEIVED
 B. M. AZ STATE OFFICE

TSB
26

When recorded mail to:

Name: Roadrunner Prospector's Club

Address: P.O. Box 56804

City/State/Zip: Phoenix, AZ. 85079

**MAINTENANCE FEE PAYMENT IN LIEU OF ASSESSMENT WORK FOR THE
UPCOMING ASSESSMENT YEAR BEGINNING SEPTEMBER 1, 1998.**

AMC #	Claim Name	County	County Data	Town- ship	Range	Section
326754	Keystone #1	Pinal	1922 836	5S	15E	4
326755	Keystone #2	Pinal	1922 838	5S	15E	4
326756	Keystone #3	Pinal	1922 840	5S	15E	4
326757	Keystone #4	Pinal	1922 842	5S	15E	4
326758	Keystone #5	Pinal	1922 844	5S	15E	4
326759	Keystone #6	Pinal	1922 846	5S	15E	4
326760	Keystone #7	Pinal	1922 848	5S	15E	4
326761	Keystone #8	Pinal	1922 850	5S	15E	4
326762	Keystone #9	Pinal	1922 852	5S	15E	4
326763	Keystone #10	Pinal	1922 854	5S	15E	4
326764	Keystone #11	Pinal	1922 856	5S	15E	4
326765	Keystone #12	Pinal	1922 858	5S	15E	4
326766	Keystone #13	Pinal	1922 860	5S	15E	4
326767	Keystone #14	Pinal	1922 862	5S	15E	4
326768	Keystone #15	Pinal	1922 864	4S	15E	33
326769	Keystone #16	Pinal	1922 866	4S	15E	33
326770	Keystone #17	Pinal	1922 868	4S	15E	33
326771	Keystone #18	Pinal	1922 870	4S	15E	33

VERIFIED
8/25/98

PHOENIX, ARIZONA

1998 AUG 27 P 2:38


RECEIVED
BLM. AZ STATE OFFICE

The name and address of the owners of the Claim for which this is prepared is

Roadrunner Prospector's Club Inc.
P.O. Box 56804
Phoenix, AZ. 85079

THIS IS NOT A CHANGE OF ADDRESS

Signature: *Anna D. Waltman*
Anna D. Waltman 8/25/98



ENTERED IN COMPUTER
11/10/98

18

When recorded mail to:

Name: Roadrunner Prospector's Club

Address: P.O. Box 56804

City/State/Zip: Phoenix, AZ. 85079

**MAINTENANCE FEE PAYMENT IN LIEU OF ASSESSMENT WORK FOR THE
UPCOMING ASSESSMENT YEAR BEGINNING SEPTEMBER 1, 1998.**

AMC #	Claim Name	County	County Data	Town-ship	Range	Section
347608 ✓	Johnnie Lee	Pima	10610 574	19 S	16E	28
347609 ✓	Tom's Place	Pima	10610 578	19 S	16E	28

PHOENIX, ARIZONA

1998 AUG 27 P 2:39

RECEIVED
BLM. AZ STATE OFFICE

8/5/98
[Signature]
VERIFIED

The name and address of the owners of the Claim for which this is prepared is

Roadrunner Prospector's Club Inc.

P.O. Box 56804

Phoenix, AZ. 85079


THIS IS NOT A CHANGE OF ADDRESS

Signature:

Paul King Agent

Anna D. Waltman 8/25/98

1 of 1



ENTERED IN COMPUTER

11/10/98 *[Signature]*

[Signature]

When recorded mail to:

Name: Roadrunner Prospector's Club
Address: P.O. Box 56804
City/State/Zip: Phoenix, AZ. 85079

**MAINTENANCE FEE PAYMENT IN LIEU OF ASSESSMENT WORK FOR THE
UPCOMING ASSESSMENT YEAR BEGINNING SEPTEMBER 1, 1998.**

AMC #	Claim Name	County	County Data	Township	Range	Section
38911	Diablo Placer	LaPaz	1089 958-959	4N	20W	24,25
232554	Megan Rose	LaPaz	85 16	4N	20W	26
248830	Sleeper	LaPaz	86 102	4N	20W	26
248832	Downstream	LaPaz	86 0567	4N	20W	26
259813	D6 Placer	LaPaz	86 4195	4N	20W	26
259814	Eastside Placed	LaPaz	86 4196	4N	20W	23
259815	Freeway Placer	LaPaz	86 4179	4N	20W	25
292017	C-6 Placer	LaPaz	86 6719	4N	20W	23
292924	CD7 Placer	LaPaz	86 6943	4N	20W	14,15,23

8/25/98
VERIFIED

RECEIVED
BLM, AZ STATE OFFICE
1998 AUG 21 P 2:39
PHOENIX, ARIZONA

The name and address of the owners of the Claim for which this is prepared is


Roadrunner Prospector's Club Inc.
P.O. Box 56804
Phoenix, AZ, 85079

THIS IS NOT A CHANGE OF ADDRESS

Signature: Anna D. Walther 8/25/98
Anna D. Walther

1 of 1

ENTERED IN COMPUTER
11/10/98



788
9

When recorded mail to:

Name: Roadrunner Prospector's Club

Address: P.O. Box 56804

City/State/Zip: Phoenix, AZ. 85079

**MAINTENANCE FEE PAYMENT IN LIEU OF ASSESSMENT WORK FOR THE
UPCOMING ASSESSMENT YEAR BEGINNING SEPTEMBER 1, 1998.**

AMC #	Claim Name	County	County Data	Town-ship	Range	Section
36282	Bedrock #1	Gila	340 453-454	1N	13E	11
36283	Bedrock #2	Gila	598 690-691	1N	13E	11
127666	Diamond #1	Gila	598 692-693	1N	13E	14
127668	Diamond #3	Gila	598 694-695	1N	13E	11
127669	Diamond #4	Gila	529 222-223	1N	13E	2
127667	Diamond #2	Gila	598 690-691	1N	13E	14
211542	The Gamble	Gila	601 997-998	1N	13E	11

RECEIVED
BLM. AZ STATE OFFICE
1998 AUG 27 P 2: 39
PHOENIX, ARIZONA

86/5/1/21
VERIFIED

The name and address of the owners of the Claim for which this is prepared is

Roadrunner Prospector's Club Inc.


P.O. Box 56804

Phoenix, AZ. 85079

THIS IS NOT A CHANGE OF ADDRESS

Signature:

Paul King
Aug 25 1998



ENTERED IN COMPUTER
11/10/98 L

1 of 1

⑦

When recorded mail to:

Name: Roadrunner Prospector's Club

Address: P.O. Box 56804

City/State/Zip: Phoenix, AZ. 85079

**MAINTENANCE FEE PAYMENT IN LIEU OF ASSESSMENT WORK FOR THE
UPCOMING ASSESSMENT YEAR BEGINNING SEPTEMBER 1, 1998.**

AMC #	Claim Name	County	County Data	Town-ship	Range	Section
11413	Wednesday Hope #4	Yavapai	1015 726	9.5N 10N	2E 2E	20 32
48976	Aquarius #1	Yavapai	0801 192	10N	2E	7
48977	Aquarius #3	Yavapai	0801 194	10N	2E	7 18
48978	Aquarius #4	Yavapai	0801 195	10N	2E	18
62606	Aquarius #2	Yavapai	1001 437	10N	2E	7
64830	Cat Claw	Yavapai	0912 239	9N	4W	6
74734	Sharon Lee #1	Yavapai	0912 397	11N	1E	35,36
74735	Sharon Lee #2	Yavapai	0912 398	11N	1E	35
74736	Sharon Lee #3	Yavapai	0912 399	10N	1E	2
74737	Sharon Lee #4	Yavapai	0912 400	10N	1E	1,2
76951	Merciful Heavens #2	Yavapai	0956 72	12N 11N	1W 1W	33 4
82213	Bean Bag #1	Yavapai	0965 338	12N	1W	28
89414	Bean Bag #2	Yavapai	1249 413	12N	1W	28
89420	Wolf 1	Yavapai	0961 673	11.5N	1E	31
89421	Wolf 2	Yavapai	0961 674	11.5N	1E	31
89422	Wolf 3	Yavapai	0961 675	11.5N	1E	31
89423	Wolf 4	Yavapai	0961 676	11.5N	1E	31
92803	Goodwin #1	Yavapai	1058 779	12N	1W	28,33

8/25/98
VERIFIED

PHOENIX, ARIZONA

1998 AUG 27 P 2:39

RECEIVED
BLM. AZ STATE OFFICE

The name and address of the owners of the Claim for which this is prepared is

Roadrunner Prospector's Club Inc.


P.O. Box 56804

Phoenix, AZ. 85079

THIS IS NOT A CHANGE OF ADDRESS

Signature:

Anna D. Waltman Agent



Anna D. Waltman 8/25/98

ENTERED IN COMPUTER

11/10/98

18/23

When recorded mail to:

Name: Roadrunner Prospector's Club
Address: P.O. Box 56804
City/State/Zip: Phoenix, AZ. 85079

**MAINTENANCE FEE PAYMENT IN LIEU OF ASSESSMENT WORK FOR THE
UPCOMING ASSESSMENT YEAR BEGINNING SEPTEMBER 1, 1998.**

AMC #	Claim Name	County	County Data	Town-ship	Range	Section
95198	Gold Palace I	Yavapai	1256 447-448	12N	1W	19
95199	Gold Palace II	Yavapai	1256 450-451	12N	1W	19
95200	Gold Palace III	Yavapai	1256 453-454	12N	1W	19
95201	Gold Palace IV	Yavapai	1256 456-457	12N	1W	19
95202	Gold Palace V	Yavapai	1256 459-460	12N	1W	19
95203	More Than Lot Of Rock	Yavapai	1256 462-463	12N	1W	19
95204	Lots Of Rock	Yavapai	1256 465-466	12N	1W	19
95205	Gold Palace VIII	Yavapai	1256 468-469	12N	1W	30
96051	JDR 1	Yavapai	1267 825-826	12.5N	2W	21
96052	JDR 2	Yavapai	1267 827-828	12.5N	2W	21
96053	JDR 3	Yavapai	1267 829-830	12.5N 13N	2W 2W	21 33
102389	Mandella 2 & 3	Yavapai	1293 289-290	10N	2E	30
112605	Laura Kay #1	Yavapai	1331 563-565	10N	1E	12,13
112606	Janet Lynn #2	Yavapai	1331 561	10N	1E	12,13
126534	Mandella 6	Yavapai	1371 335-336	10N	2E	31
126535	Mandella 7	Yavapai	1437 985	10N	2E	30
126536	Mandella 8	Yavapai	1371 339-340	10N	2E	30
126537	Mandella 9	Yavapai	1371 341-342	10N	2E	30
126538	Mandella 10	Yavapai	1371 343-344	10N	2E	31
129334	Mandella 12	Yavapai	1376 706-708	10N	2E	30
130489	Protecto #2	Yavapai	1381 826-827	12N	1W	33
142356	Donkey Mine #4	Yavapai	1422 292-293	12N	1W	33
157621	Mandella 14	Yavapai	1436 981-982	10N	2E	30

86151K1
VERIFIED

PHOENIX, ARIZONA

1998 AUG 27 P 2:39


RECEIVED
BLM. AZ STATE OFFICE

The name and address of the owners of the Claim for which this is prepared is
Roadrunner Prospector's Club Inc.
P.O. Box 56804
Phoenix, AZ. 85079

THIS IS NOT A CHANGE OF ADDRESS

Signature:

Ann King Agent
Chris Walker 8/25/98



ENTERED IN...
11/10/98

2 of 6
23

When recorded mail to:

Name: Roadrunner Prospector's Club

Address: P.O. Box 56804

City/State/Zip: Phoenix, AZ. 85079

**MAINTENANCE FEE PAYMENT IN LIEU OF ASSESSMENT WORK FOR THE
UPCOMING ASSESSMENT YEAR BEGINNING SEPTEMBER 1, 1998.**

AMC #	Claim Name	County	County Data	Township	Range	Section
170911	Wednesday Hope #1	Yavapai	1467 691	10N	2E	31
174224	Big Rock #1	Yavapai	1469 76-77	12N	1W	12,11
174225	Big Rock #2	Yavapai	1469 78-79	12N	1W	10
191670	Roadrunner #1	Yavapai	1514 754-755	12.5N	1W	25
191671	Roadrunner #2	Yavapai	1514 756-757	12.5N	1W	25
196365	Turkey Buzzard #1	Yavapai	1529 712	11N	3E	30
235841	Betty 4	Yavapai	1713 778	12N	1W	14
235842	Betty 5	Yavapai	1713 780	12N	1W	14
236096	Gary's Place #1A	Yavapai	1714 194	12N	1W	14
244561	Gold Dust #2	Yavapai	1781 512	11N	3E	30
258455	Turkey Buzzard Ext.	Yavapai	1838 870	11N	3E	30
258456	Turkey Buzzard #2	Yavapai	1838 872	11N	3E	30
258457	Turkey Buzzard #3	Yavapai	1838 874	11N	3E	30
258458	Turkey Buzzard #4	Yavapai	1838 876	11N	3E	30
280730	Camp #1	Yavapai	2016 295	12N	1W	28,33
280731	Camp #2	Yavapai	2017 343-344	12N	1W	33
281321	Camp #3	Yavapai	2017 952	12N	1W	28
281322	Camp #4	Yavapai	2017 954	12N	1W	28
300332	Wolf 5	Yavapai	2208 526-527	11.5N	1E	31
300333	Wolf 6	Yavapai	2208 524-525	11N	1E	6
313839	RR Humbug #1	Yavapai	2352 464	8N	1E	31
313840	RR Humbug #2	Yavapai	2352 401	8N	1E	31

VERIFIED
8/15/98

The name and address of the owners of the Claim for which this is prepared is

Roadrunner Prospector's Club Inc.

P.O. Box 56804


Phoenix, AZ. 85079

THIS IS NOT A CHANGE OF ADDRESS

Signature:

Paul King Agent
Chris Johnson 8/25/98

PHOENIX, ARIZONA
1998 AUG 21 P 2:39
RECEIVED
BLM STATE OFFICE
of 6



11/10/98

22

When recorded mail to:

Name: Roadrunner Prospector's Club

Address: P.O. Box 56804

City/State/Zip: Phoenix, AZ. 85079

**MAINTENANCE FEE PAYMENT IN LIEU OF ASSESSMENT WORK FOR THE
UPCOMING ASSESSMENT YEAR BEGINNING SEPTEMBER 1, 1998.**

AMC #	Claim Name	County	County Data	Town-ship	Range	Section
314304	Oro De Valenzuela	Yavapai	3436 378-002	11N	1E	14
314631	RR Humbug #3	Yavapai	2360 845	8N	1E	29,30,31
316493	Aquarius Extension	Yavapai	2402 767	10N	2E	18
321061	Lefty #2	Yavapai	2479 560-561	8N	1E	30
327992	Hidden Treasure	Yavapai	2702 537-538	12N	2W	25,30,36
328593	CeeDee #2	Yavapai	2742 961	8N	1W	5
328594	CeeDee #3	Yavapai	2742 963	8N	1W	5
328595	CeeDee #4	Yavapai	2742 965	8N	1W	5
328597	CeeDee #7	Yavapai	2742 969	8N	1W	4
328598	CeeDee #8	Yavapai	2742 971	8N	1W	4
328600	D. Udder 2	Yavapai	2742 975	8N	1W	14
328601	D. Udder 3	Yavapai	2742 977	8N	1W	14
328602	D. Udder 4	Yavapai	2742 979	8N	1W	14
328603	D. Udder 5	Yavapai	2742 981	8N	1W	23
328604	D. Udder 6	Yavapai	2742 983	8N	1W	23
328605	Burro #1	Yavapai	2742 988-989	12N	1W	33
328606	Burro #2	Yavapai	2742 986-978	11N	1W	4
335315	Lady Bug	Yavapai	3072 835-003	13N	2W	33
336288	Brave #1	Yavapai	3124 365-366	10N	2W	6
336289	Brave #2	Yavapai	3124 367-368	10N	2W	6
336290	Brave #3	Yavapai	3124 369-370	10N	2W	6
336291	Brave #4	Yavapai	3124 371-372	10N	2W	6

VERIFIED
8/15/98
L

The name and address of the owners of the Claim for which this is prepared is

Roadrunner Prospector's Club Inc.

P.O. Box 56804

Phoenix, AZ, 85079

THIS IS NOT A CHANGE OF ADDRESS

Signature:

Paul Key Agent
Cheryl Saltman 8/25/98



PHOENIX, ARIZONA

1998 AUG 27 P 2: 39

RECEIVED
BLM, AZ STATE OFFICE

11/10/98
L
23

When recorded mail to:

Name: Roadrunner Prospector's Club

Address: P.O. Box 56804

City/State/Zip: Phoenix, AZ. 85079

**MAINTENANCE FEE PAYMENT IN LIEU OF ASSESSMENT WORK FOR THE
UPCOMING ASSESSMENT YEAR BEGINNING SEPTEMBER 1, 1998.**

AMC #	Claim Name	County	County Data	Town-ship	Range	Section
328690	Calf #2	Yavapai	2746 689	8N	1W	10
328691	Calf #3	Yavapai	2746 691	8N	1W	10
328692	Calf #4	Yavapai	2746 693	8N	1W	10
328693	Calf #5	Yavapai	2746 695	8N	1W	10
328694	D. Udder 7	Yavapai	2746 697	8N	1W	23
328695	D. Udder 8	Yavapai	2746 699	8N	1W	23
328696	D. Udder 9	Yavapai	2746 701	8N	1W	14
328703	CeeDee #1	Yavapai	2746 703	8N	1W	5
328704	CeeDee #5	Yavapai	2746 705	8N	1W	5
328705	Genes Dream	Yavapai	2746 707-708	9.5N	2E	20,21
329318	Blasted Flats	Yavapai	2777 216	11N	1W	4
329388	Bad Luck	Yavapai	2780 912-913	12N	1W	14 23
329389	No Luck	Yavapai	2780 914-915	12N	1W	23
329390	Good Luck	Yavapai	2780 916-917	12N	1W	23 24
329391	Great Luck	Yavapai	2780 918-919	12N	1W	24
329392	Clinton	Yavapai	2780 920-921	12N	1W	30
				12N	2W	25
329393	Clyde	Yavapai	2780 922-923	12N	1W	30
				12N	2W	25
329394	Bonny	Yavapai	2780 924-925	12N	1W	30

VERIFIED
8/15/98
P 12/15/98

RECEIVED
BLM. AZ STATE OFFICE
1998 AUG 27 P 2:39
PHOENIX, ARIZONA

The name and address of the owners of the Claim for which this is prepared is

Roadrunner Prospector's Club Inc.

P.O. Box 56804

Phoenix, AZ, 85079

THIS IS NOT A CHANGE OF ADDRESS

Signature:

Anna D. Waltman
8/25/98



RECORDED IN COMPUTER

11/10/98

18

When recorded mail to:

Name: Roadrunner Prospector's Club
Address: P.O. Box 56804
City/State/Zip: Phoenix, AZ. 85079

**MAINTENANCE FEE PAYMENT IN LIEU OF ASSESSMENT WORK FOR THE
UPCOMING ASSESSMENT YEAR BEGINNING SEPTEMBER 1, 1998.**

AMC #	Claim Name	County	County Data	Town-ship	Range	Section
344338	Ambush Canyon	Yavapai	3353 481-482	7N	2W	10
344339	Hideout	Yavapai	3353 483-484	7N	2W	10
344340	Hold-up Creek	Yavapai	3353 485-486	7N	2W	10
344341	Picnic Placer	Yavapai	3353 487-488	7N	2W	10
344342	Katti's Place	Yavapai	3353 489-490	7N	2W	11
344343	Tres Creeks	Yavapai	3353 491-492	7N	2W	10
344344	Bitter Creek Stage Stop	Yavapai	3353 461-462	7N	2W	9
344345	Dos Creeks	Yavapai	3353 463-464	7N	2W	9
344346	Grand View	Yavapai	3353 465-466	7N	2W	9
344347	Patty Lou	Yavapai	3353 467-468	7N	2W	9
344348	Up There	Yavapai	3353 469-470	7N	2W	9
344349	Wild Burro	Yavapai	3353 471-472	7N	2W	9
344350	Bitter Creek Flats	Yavapai	3353 473-474	7N	2W	11
344351	Champie	Yavapai	3353 475-476	8N	1W	28
344352	Horseshoe Bend	Yavapai	3353 477-478	8N	1W	28
344353	Red Creek	Yavapai	3353 479-480	8N	1W	28
345304	Resort # 1	Yavapai	3426 885-002	8N	1W	23
345305	Resort # 2	Yavapai	3426 885-002	8N	1W	23

VERIFIED
12/15/98

RECEIVED
B.L.M. AZ STATE OFFICE
1998 AUG 21 P 2:39

PHOENIX, ARIZONA

The name and address of the owners of the Claim for which this is prepared is

Roadrunner Prospector's Club Inc.
P.O. Box 56804
Phoenix, AZ. 85079

THIS IS NOT A CHANGE OF ADDRESS

Signature: Hand King Agent

Anna D. Waltman 8/25/98



ENTERED IN COMPUTER
11/10/98

YES
18

When recorded mail to:

Name: Roadrunner Prospector's Club

Address: P.O. Box 56804

City/State/Zip: Phoenix, AZ. 85079

**MAINTENANCE FEE PAYMENT IN LIEU OF ASSESSMENT WORK FOR THE
UPCOMING ASSESSMENT YEAR BEGINNING SEPTEMBER 1, 1998.**

AMC #	Claim Name	County	County Data	Town-ship	Range	Section
327930	Red Bird # 7	Maricopa	93 0897433	7N	3W	17
327931	Red Bird # 8	Maricopa	93 0897432	7N	3W	20
328302	Red Bird # 9	Maricopa	93 0897431	7N	3W	17
328303	Red Bird # 10	Maricopa	93 0819961	7N	3W	17

RECEIVED
 B.L.M. AZ STATE OFFICE
 1998 AUG 27 P 2: 39
 PHOENIX, ARIZONA
 VERIFIED
 8615121

The name and address of the owners of the Claim for which this is prepared is

Roadrunner Prospector's Club Inc.


P.O. Box 56804

Phoenix, AZ. 85079

THIS IS NOT A CHANGE OF ADDRESS

Signature: *Aurora C. Rocha* Agent

2 of 2



STATE OF ARIZONA
 COUNTY OF MARICOPA
 This instrument was acknowledged before me this 26 day of Aug, 19 98, by Aurora C. Rocha
 In witness whereof I herewith set my hand and official seal.
Aurora C. Rocha, NOTARY PUBLIC

ENTERED IN COMPUTER
 11110198 L

AS
 (H)

UNITED STATES
DEPARTMENT OF THE INTERIOR
BUREAU OF LAND MANAGEMENT

RECEIPT AND ACCOUNTING ADVICE

No. 2389783 04

SM/AZ

08/27/98

Subject: CLAIM MAINTENANCE FEE 1998 (206)

2 113 13

29,500.00

Applicant:

ROADRUNNER PROSPECTORS
CLUB, INC.
P. O. BOX 56804
PHOENIX, AZ 85079

CHASE - CK #3717

Remitter:

Assignor:

LEASE MANAGEMENT DATA										
<input type="checkbox"/> NEW <input type="checkbox"/> UPDATE <input type="checkbox"/> PAYMENT										
ORIGINAL SERIAL NO.	ASG.	TYPE	ST.	CTY.	FUND SYMBOL			ACRES/UNITS	RATE	
AMC 125400, ET AL										
AMOUNT	ANV. DATE	EXP. DATE	BILL CYC.	S/C	DISTRICT	NEXT BILL	MISC. DATA	U of M	ACTUAL UNITS	
ASSIGNMENT SERIAL NO.	ASG.	TYPE	ST.	CTY.	FUND SYMBOL			ACRES/UNITS	RATE	
AMOUNT	ANV. DATE	EXP. DATE	BILL CYC.	S/C	DISTRICT	NEXT BILL	MISC. DATA	U of M	ACTUAL UNITS	

APPLY REMITTANCE			
ACTION	FUND SYMBOL	CTY.	AMOUNT
FILING FEE			
RENTAL			
UNEARNED			
REFUND			
TOTAL			
AMOUNT DUE			

Remarks:

BY: _____ DATE: _____

- Lease in Escrow?
- KGS? Of Interest?
- Auto Escalates? Operating Rights?
- Auto Renew? Operator
- Bond Filed?

FOR MMS USE ONLY		
BILLEE	NUMBER	FOREST REFUGE
OCS SECTION		
CODE		

When recorded mail to:

Name: Roadrunner Prospector's Club

Address: P.O. Box 56804

City/State/Zip: Phoenix, AZ. 85079

11413 74734 92803
 48976 76950 329318
 62606 82212
 89414

**MAINTENANCE FEE PAYMENT IN LIEU OF ASSESSMENT WORK FOR THE
 UPCOMING ASSESSMENT YEAR BEGINNING SEPTEMBER 1, 1997.**

AMC #	Claim Name	County	County Data	Town-ship	Range	Section
11413	Wednesday Hope #4	Yavapai	1015 726	9.5N 10N	2E 2E	20 32
48976	Aquarius #1	Yavapai	0801 192	10N	2E	7
48977	Aquarius #3	Yavapai	0801 194	10N	2E	7 18
48978	Aquarius #4	Yavapai	0801 195	10N	2E	18
62606	Aquarius #2	Yavapai	1001 437	10N	2E	7
74734	Sharon Lee #1	Yavapai	0912 397	11N	1E	35,36
74735	Sharon Lee #2	Yavapai	0912 398	11N	1E	35
74736	Sharon Lee #3	Yavapai	0912 399	10N	1E	2
74737	Sharon Lee #4	Yavapai	0912 400	10N	1E	1,2
76951	Merciful Heavens #2	Yavapai	0956 72	12N 11N	1W 1W	33 4
82213	Bean Bag #1	Yavapai	0965 338	12N	1W	28
89414	Bean Bag #2	Yavapai	1249 413	12N	1W	28
89420	Wolf 1	Yavapai	0961 673	11.5N	1E	31
89421	Wolf 2	Yavapai	0961 674	11.5N	1E	31
89422	Wolf 3	Yavapai	0961 675	11.5N	1E	31
89423	Wolf 4	Yavapai	0961 676	11.5N	1E	31
92803	Goodwin #1	Yavapai	1058 779	12N	1W	28 33
329318	Blasted Flats	Yavapai	2777 216	11N	1W	4

The name and address of the owners of the Claim for which this is prepared is

Roadrunner Prospector's Club Inc.

P.O. Box 56804

Phoenix, AZ. 85079

THIS IS NOT A CHANGE OF ADDRESS

Signature: _____

David King (Agent)

RECEIVED
 B.L.M. AZ STATE OFFICE
 PHOENIX, ARIZONA
 Aug 28 12 29 PM '97

ENTERED IN COMPUTER

1/29/98 Jc

1/10/97

18/98

UNITED STATES
DEPARTMENT OF THE INTERIOR
BUREAU OF LAND MANAGEMENT

RECEIPT AND ACCOUNTING ADVICE

NO. 2372771

TC/AZ

05/28/97

Subject: CLAIM MAINTENANCE FEE 1998 - 199 2 52 13 19,900.00

Applicant:
ROADRUNNER PROSPECTORS CLUB
3935 N 31ST AVE
PHOENIX AZ 85017

CK 3382

Remitter: 602-274-2521

Assignor:

LEASE MANAGEMENT DATA										
<input type="checkbox"/> NEW <input type="checkbox"/> UPDATE <input type="checkbox"/> PAYMENT										
ORIGINAL SERIAL NO.	ASG.	TYPE	ST.	CTY.	FUND SYMBOL			ACRES/UNITS	RATE	
214631, ET AL										
AMOUNT	ANV. DATE	EXP. DATE	BILL CYC.	S/C	DISTRICT	NEXT BILL	MISC. DATA	U of M	ACTUAL UNITS	
ASSIGNMENT SERIAL NO.	ASG.	TYPE	ST.	CTY.	FUND SYMBOL			ACRES/UNITS	RATE	
AMOUNT	ANV. DATE	EXP. DATE	BILL CYC.	S/C	DISTRICT	NEXT BILL	MISC. DATA	U of M	ACTUAL UNITS	

APPLY REMITTANCE			
ACTION	FUND SYMBOL	CTY.	AMOUNT
FILING FEE			
RENTAL			
UNEARNED			
REFUND			
TOTAL			
AMOUNT DUE			

Remarks:

BY: _____ DATE: _____

- Lease in Escrow?
 - KGS?
 - Auto Escalates?
 - Auto Renew?
- Of Interest?
Operating Rights?
Operator
Bond Filed?

FOR MMS USE ONLY		
BILLEE	NUMBER	FOREST REFUGE
OCS SECTION	CODE	

Jerry Smith made copies.

38911	281371	329013
32554	30032	329944
248357	313836	329809
259812	95198	331232
292617	96051	333426
292924	102384	36282
32689	12605	127666
329388	126334	211542
314626	129334	
321061	130488	
327992	142355	
328593	11413	
336288	48976	
64830	62606	
170911	74734	
174224	76950	
191670	82212	
196365	89414	
235841	329318	
236096	326754	
244561	126405	
252917	247112	
258455	308434	
328689	326311	

UNITED STATES
DEPARTMENT OF THE INTERIOR
BUREAU OF LAND MANAGEMENT

RECEIPT AND ACCOUNTING ADVICE

No. 2263366

Subject:

CLAIM MAINT 1997 - 190 & TRANSFER - 1

TC/AZ

08/23/96

Applicant:

2 36 13
2 36 12

18,000.00
5.00

ROADRUNNER PROSPECTOR'S CLUB
3935 N 31ST AVE
PHOENIX AZ 85017

Remitter: SAME AS CK 3029
602-274-2521

Assignor:

LEASE MANAGEMENT DATA NEW UPDATE PAYMENT

ORIGINAL SERIAL NO.	ASG.	TYPE	ST.	CTY.	FUND SYMBOL	ACRES/UNITS	RATE
AMC 36282, ET AL							

AMOUNT	ANV. DATE	EXP. DATE	BILL CYC.	S/C	DISTRICT	NEXT BILL	MISC. DATA	U of M	ACTUAL UNIT

ASSIGNMENT SERIAL NO.	ASG.	TYPE	ST.	CTY.	FUND SYMBOL	ACRES/UNITS	RATE

AMOUNT	ANV. DATE	EXP. DATE	BILL CYC.	S/C	DISTRICT	NEXT BILL	MISC. DATA	U of M	ACTUAL UNIT

APPLY REMITTANCE

ACTION	FUND SYMBOL	CTY.	AMOUNT
FILING FEE			
RENTAL			
UNEARNED			
REFUND			
TOTAL			
AMOUNT DUE			

Remarks:

BY:

DATE:

- Lease in Escrow?
- KGS?
- Auto Escalates?
- Auto Renew?

- Of Interest?
- Operating Rights?
- Operator
- Band Filed?

FOR MMS USE ONLY

BILLEE	NUMBER	FOREST REFUGE
OCS SECTION		
CODE		

When recorded mail to:

Name: Roadrunner Prospector's Club

Address: P.O. Box 56804

City/State/Zip: Phoenix, AZ. 85079

**MAINTENANCE FEE PAYMENT IN LIEU OF ASSESSMENT WORK FOR THE
UPCOMING ASSESSMENT YEAR BEGINNING SEPTEMBER 1, 1996.**

AMC #	Claim Name	County	County Data	Town- ship	Range	Section
36282	Bedrock #1	Gila	340 453-454	1N	13E	11
36283	Bedrock #2	Gila	598 690-691	1N	13E	11
127666	Diamond #1	Gila	598 692-693	1N	13E	14
127668	Diamond #3	Gila	598 694-695	1N	13E	11
127669	Diamond #4	Gila	529 222-223	1N	13E	2
127667	Diamond #2	Gila	598 690-691	1N	13E	14
211542	The Gamble	Gila	601 997-998	1N	13E	11

RECEIVED
B.L.M. AZ STATE OFFICE
Aug 23 2 26 PM '96
PHOENIX, ARIZONA

The name and address of the owners of the Claim for which this is prepared is

Roadrunner Prospector's Club Inc.

P.O. Box 56804

Phoenix, AZ. 85079

THIS IS NOT A CHANGE OF ADDRESS

Signature: Michael Grant - Agent

When recorded mail to:

Name: Roadrunner Prospector's Club

Address: P.O. Box 56804

City/State/Zip: Phoenix, AZ. 85079

**MAINTENANCE FEE PAYMENT IN LIEU OF ASSESSMENT WORK FOR THE
UPCOMING ASSESSMENT YEAR BEGINNING SEPTEMBER 1, 1996.**

AMC #	Claim Name	County	County Data	Town-ship	Range	Section
329013	Jake #4	Maricopa	94 0021775	7N	3W	29
329014	Tonto Blue #1	Maricopa	94 0021776	6N	5E	10
329015	Tonto Blue #2	Maricopa	94 0021777	6N	5E	10,11
329016	Tonto Blue #3	Maricopa	94 0021778	6N	5E	11
329017	Tonto Blue #4	Maricopa	94 0021779	6N	5E	11
329018	Tonto Blue #5	Maricopa	94 0021780	6N	5E	11
329019	Tonto Blue #6	Maricopa	94 0021781	6N	5E	11
329020	RR #1	Maricopa	94 0021782	6N	4W	1
329021	RR #2	Maricopa	94 0021783	6N	4W	1
329022	RR #3	Maricopa	94 0021784	6N	4W	1
329023	RR #4	Maricopa	94 0021785	6N	4W	1
339964	RR #5	Maricopa	96 0488373	6N	4W	1
339965	RR #6	Maricopa	96 0488374	6N	4W	1
329800	Gypsy Moth 1	Maricopa	94 0218517	7N	3W	21
329801	Gypsy Moth 2	Maricopa	94 0218518	7N	3W	21
331233	Red Basin #1	Maricopa	94 0383049	6N	6W	26
333426	La Siesta #1	Maricopa	94 0185054	7N	3W	30
333427	La Siesta #3	Maricopa	94 0185054	7N	3W	30

RECEIVED
B.L.M. AZ STATE OFFICE
PHOENIX, ARIZONA
AUG 23 2 26 PM '96

The name and address of the owners of the Claim for which this is prepared is

Roadrunner Prospector's Club Inc.

P.O. Box 56804

Phoenix, AZ. 85079

THIS IS NOT A CHANGE OF ADDRESS

Signature: Michael Grant - Agent

18 ✓
02/2

When recorded mail to:

Name: Roadrunner Prospector's Club

Address: P.O. Box 56804

City/State/Zip: Phoenix, AZ. 85079

**MAINTENANCE FEE PAYMENT IN LIEU OF ASSESSMENT WORK FOR THE
UPCOMING ASSESSMENT YEAR BEGINNING SEPTEMBER 1, 1996.**

AMC #	Claim Name	County	County Data	Town- ship	Range	Section
126406	La Siesta #2	Maricopa	15049 221-222	7N	3W	30
247112	Sando	Maricopa	85 0559653	7N	3W	28
291104	Cass #2	Maricopa	92 0366284	7N	3W	29
308433	Ocotillo #1	Maricopa	90 0506459	7N	3W	17 20
308434	Ocotillo #2	Maricopa	90 0506460	7N	3W	17,18
326311	Carrie #1	Maricopa	93 0174157	7N	3W	31
326312	Carrie #2	Maricopa	93 0174158	7N	3W	31
326313	Carrie #3	Maricopa	93 0174160	7N	3W	30
326314	Carrie #4	Maricopa	93 0174159	7N	3W	30
326315	Pennyweight #1	Maricopa	93 0174148	7N	3W	29
326316	Pennyweight #2	Maricopa	93 0174156	7N	3W	29
326317	Gold Club #1	Maricopa	93 0174154	7N	4W	13
326318	Gold Club #2	Maricopa	93 0174151	7N	4W	13
326319	Pat	Maricopa	93 0174152	7N	3W	31
326322	Double R	Maricopa	93 0174149	6N	4W	12
326323	Jake #1	Maricopa	93 0174147	7N	3W	29
326324	Jake #2	Maricopa	93 0174146	7N	3W	29
326325	Jake #3	Maricopa	93 0174145	7N	3W	29
326326	Ocotillo #3	Maricopa	93 0174155	7N	3W	17
326327	Pilgram #1	Maricopa	93 0174153	7N	3W	31
328698	Cass #4	Maricopa	93 0885578	7N	3W	29
328699	Cass #5	Maricopa	93 0885577	7N	3W	29
328700	Cass #6	Maricopa	93 0885576	7N	3W	29
328701	Cass #7	Maricopa	93 0885575	7N	3W	29
328702	Cass #8	Maricopa	93 0885574	7N	3W	29

The name and address of the owners of the Claim for which this is prepared is

Roadrunner Prospector's Club Inc.

P.O. Box 56804

Phoenix, AZ. 85079

THIS IS NOT A CHANGE OF ADDRESS

Signature: Michael Grant - Agent

RECEIVED
PLM AZ STATE OFFICE
AUG 23 2 26 PM '96
PHOENIX, ARIZONA

25
Boj

When recorded mail to:

Name: Roadrunner Prospector's Club

Address: P.O. Box 56804

City/State/Zip: Phoenix, AZ. 85079

**MAINTENANCE FEE PAYMENT IN LIEU OF ASSESSMENT WORK FOR THE
UPCOMING ASSESSMENT YEAR BEGINNING SEPTEMBER 1, 1996.**

AMC #	Claim Name	County	County Data	Town-ship	Range	Section
326754	Keystone #1	Pinal	1922 836	5S	15E	4
326755	Keystone #2	Pinal	1922 838	5S	15E	4
326756	Keystone #3	Pinal	1922 840	5S	15E	4
326757	Keystone #4	Pinal	1922 842	5S	15E	4
326758	Keystone #5	Pinal	1922 844	5S	15E	4
326759	Keystone #6	Pinal	1922 846	5S	15E	4
326760	Keystone #7	Pinal	1922 848	5S	15E	4
326761	Keystone #8	Pinal	1922 850	5S	15E	4
326762	Keystone #9	Pinal	1922 852	5S	15E	4
326763	Keystone #10	Pinal	1922 854	5S	15E	4
326764	Keystone #11	Pinal	1922 856	5S	15E	4
326765	Keystone #12	Pinal	1922 858	5S	15E	4
326766	Keystone #13	Pinal	1922 860	5S	15E	4
326767	Keystone #14	Pinal	1922 862	5S	15E	4
326768	Keystone #15	Pinal	1922 864	4S	15E	33
326769	Keystone #16	Pinal	1922 866	4S	15E	33
326770	Keystone #17	Pinal	1922 868	4S	15E	33
326771	Keystone #18	Pinal	1922 870	4S	15E	33

RECEIVED
D.L.H. AZ STATE OFFICE
Aug 23 2 26 PM 1996
PHOENIX, ARIZONA

The name and address of the owners of the Claim for which this is prepared is

Roadrunner Prospector's Club Inc.

P.O. Box 56804

Phoenix, AZ. 85079

THIS IS NOT A CHANGE OF ADDRESS

Signature: Michael Grant - Agent

18 ✓
301

When recorded mail to:

Name: Roadrunner Prospector's Club

Address: P.O. Box 56804

City/State/Zip: Phoenix, AZ. 85079

**MAINTENANCE FEE PAYMENT IN LIEU OF ASSESSMENT WORK FOR THE
UPCOMING ASSESSMENT YEAR BEGINNING SEPTEMBER 1, 1996.**

AMC #	Claim Name	County	County Data	Town-ship	Range	Section
11413	Wednesday Hope #4	Yavapai	1015 726	9.5N 10N	2E 2E	20 32
48976	Aquarius #1	Yavapai	0801 192	10N	2E	7
48977	Aquarius #3	Yavapai	0801 194	10N	2E	7 18
48978	Aquarius #4	Yavapai	0801 195	10N	2E	18
62606	Aquarius #2	Yavapai	1001 437	10N	2E	7
74734	Sharon Lee #1	Yavapai	0912 397	11N	1E	35,36
74735	Sharon Lee #2	Yavapai	0912 398	11N	1E	35
74736	Sharon Lee #3	Yavapai	0912 399	10N	1E	2
74737	Sharon Lee #4	Yavapai	0912 400	10N	1E	1,2
76951	Merciful Heavens #2	Yavapai	0956 72	12N 11N	1W 1W	33 4
82213	Bean Bag #1	Yavapai	0965 338	12N	1W	28
89414	Bean Bag #2	Yavapai	1249 413	12N	1W	28
89420	Wolf 1	Yavapai	0961 673	11.5N	1E	31
89421	Wolf 2	Yavapai	0961 674	11.5N	1E	31
89422	Wolf 3	Yavapai	0961 675	11.5N	1E	31
89423	Wolf 4	Yavapai	0961 676	11.5N	1E	31
92803	Goodwin #1	Yavapai	1058 779	12N	1W	28 33
329318	Blasted Flats	Yavapai	2777 216	11N	1W	4

RECEIVED
T.M. AZ STATE OFFICE
Aug 23 2 26 PM '96
PHOENIX, ARIZONA

The name and address of the owners of the Claim for which this is prepared is

Roadrunner Prospector's Club Inc.

P.O. Box 56804

Phoenix, AZ. 85079

THIS IS NOT A CHANGE OF ADDRESS

Signature: Michael Drant - Agent

When recorded mail to:

Name: Roadrunner Prospector's Club

Address: P.O. Box 56804

City/State/Zip: Phoenix, AZ. 85079

**MAINTENANCE FEE PAYMENT IN LIEU OF ASSESSMENT WORK FOR THE
UPCOMING ASSESSMENT YEAR BEGINNING SEPTEMBER 1, 1996.**

AMC #	Claim Name	County	County Data	Town-ship	Range	Section
95198	Gold Palace I	Yavapai	1256 447-448	12N	1W	19
95199	Gold Palace II	Yavapai	1256 450-451	12N	1W	19
95200	Gold Palace III	Yavapai	1256 453-454	12N	1W	19
95201	Gold Palace IV	Yavapai	1256 456-457	12N	1W	19
95202	Gold Palace V	Yavapai	1256 459-460	12N	1W	19
95203	More Than Lot Of Rock	Yavapai	1256 462-463	12N	1W	19
95204	Lots Of Rock	Yavapai	1256 465-466	12N	1W	19
95205	Gold Palace VIII	Yavapai	1256 468-469	12N	1W	30
96051	JDR 1	Yavapai	1267 825-826	12.5N	2W	21
96052	JDR 2	Yavapai	1267 827-828	12.5N	2W	21
96053	JDR 3	Yavapai	1267 829-830	12.5N 13N	2W 2W	21 33
102389	Mandella 2 & 3	Yavapai	1293 289-290	10N	2E	30
112605	Laura Kay #1	Yavapai	1331 563-565	10N	1E	12,13
112606	Janet Lynn #2	Yavapai	1331 561	10N	1E	12,13
126534	Mandella 6	Yavapai	1371 335-336	10N	2E	31
126535	Mandella 7	Yavapai	1437 985	10N	2E	30
126536	Mandella 8	Yavapai	1371 339-340	10N	2E	30
126537	Mandella 9	Yavapai	1371 341-342	10N	2E	30
126538	Mandella 10	Yavapai	1371 343-344	10N	2E	31
129334	Mandella 12	Yavapai	1376 706-708	10N	2E	30
130489	Protecto #2	Yavapai	1381 826-827	12N	1W	33
142356	Donkey Mine #4	Yavapai	1422 292-293	12N	1W	33
157621	Mandella 14	Yavapai	1436 981-982	10N	2E	30

The name and address of the owners of the Claim for which this is prepared is

Roadrunner Prospector's Club Inc.

P.O. Box 56804

Phoenix, AZ. 85079

THIS IS NOT A CHANGE OF ADDRESS

Signature: Michael Grant - Agent

RECEIVED
H.L.M. AZ STATE OFFICE
PHOENIX, ARIZONA
Aug 23 2 26 PM '96

207

When recorded mail to:

Name: Roadrunner Prospector's Club

Address: P.O. Box 56804

City/State/Zip: Phoenix, AZ. 85079

**MAINTENANCE FEE PAYMENT IN LIEU OF ASSESSMENT WORK FOR THE
UPCOMING ASSESSMENT YEAR BEGINNING SEPTEMBER 1, 1996.**

AMC #	Claim Name	County	County Data	Town-ship	Range	Section
170911	Wednesday Hope #1	Yavapai	1467 691	10N	2E	31
174224	Big Rock #1	Yavapai	1469 76-77	12N	1W	12,11
174225	Big Rock #2	Yavapai	1469 78-79	12N	1W	10
191670	Roadrunner #1	Yavapai	1514 754-755	12.5N	1W	25
191671	Roadrunner #2	Yavapai	1514 756-757	12.5N	1W	25
196365	Turkey Buzzard #1	Yavapai	1529 712	11N	3E	30
235841	Betty 4	Yavapai	1713 778	12N	1W	14
235842	Betty 5	Yavapai	1713 780	12N	1W	14
236096	Gary's Place #1A	Yavapai	1714 194	12N	1W	14
244561	Gold Dust #2	Yavapai	1781 512	11N	3E	30
252917	Lots Of Rock	Yavapai	1822 940	12N	1W	19
252918	More Than Lots Of Rock	Yavapai	1822 942	12N	1W	19
258455	Turkey Buzzard Ext.	Yavapai	1838 870	11N	3E	30
258456	Turkey Buzzard #2	Yavapai	1838 872	11N	3E	30
258457	Turkey Buzzard #3	Yavapai	1838 874	11N	3E	30
258458	Turkey Buzzard #4	Yavapai	1838 876	11N	3E	30
280730	Camp #1	Yavapai	2016 295	12N	1W	28,33
280731	Camp #2	Yavapai	2017 343-344	12N	1W	33
281321	Camp #3	Yavapai	2017 952	12N	1W	28
281322	Camp #4	Yavapai	2017 954	12N	1W	28
300332	Wolf 5	Yavapai	2208 526-527	11.5N	1E	31
300333	Wolf 6	Yavapai	2208 524-525	11N	1E	6
313839	RR Humbug #1	Yavapai	2352 464	8N	1E	31
313840	RR Humbug #2	Yavapai	2352 401	8N	1E	31

The name and address of the owners of the Claim for which this is prepared is

Roadrunner Prospector's Club Inc,

P.O. Box 56804

Phoenix, AZ. 85079

THIS IS NOT A CHANGE OF ADDRESS

Signature: Michael Grant - Agent

RECEIVED
P.L.M. AZ STATE OFFICE
Aug 23 2 26 PM 1996
PHOENIX, ARIZONA

When recorded mail to:

Name: Roadrunner Prospector's Club

Address: P.O. Box 56804

City/State/Zip: Phoenix, AZ. 85079

**MAINTENANCE FEE PAYMENT IN LIEU OF ASSESSMENT WORK FOR THE
UPCOMING ASSESSMENT YEAR BEGINNING SEPTEMBER 1, 1996.**

AMC #	Claim Name	County	County Data	Town-ship	Range	Section
314631	RR Humbug #3	Yavapai	2360 845	8N	1E	29,30,31
316493	Aquarius Extension	Yavapai	2402 767	10N	2E	18
321061	Lefty #2	Yavapai	2479 560-561	8N	1E	30
327992	Hidden Treasure	Yavapai	2702 537-538	12N	2W	25,30,36
328593	CeeDee #2	Yavapai	2742 961	8N	1W	5
328594	CeeDee #3	Yavapai	2742 963	8N	1W	5
328595	CeeDee #4	Yavapai	2742 965	8N	1W	5
328596	CeeDee #6	Yavapai	2742 967	8N	1W	4,5
328597	CeeDee #7	Yavapai	2742 969	8N	1W	4
328598	CeeDee #8	Yavapai	2742 971	8N	1W	4
328600	D. Udder 2	Yavapai	2742 975	8N	1W	14
328601	D. Udder 3	Yavapai	2742 977	8N	1W	14
328602	D. Udder 4	Yavapai	2742 979	8N	1W	14
328603	D. Udder 5	Yavapai	2742 981	8N	1W	23
328604	D. Udder 6	Yavapai	2742 983	8N	1W	23
328605	Burro #1	Yavapai	2742 988-989	12N	1W	33
328606	Burro #2	Yavapai	2742 986-978	11N	1W	4
336288	Brave #1	Yavapai	3124 365-366	10N	2W	6
336289	Brave #2	Yavapai	3124 367-368	10N	2W	6
336290	Brave #3	Yavapai	3124 369-370	10N	2W	6
336291	Brave #4	Yavapai	3124 371-372	10N	2W	6
64830	Cat Claw	Yavapai	0912 239	9N	4W	6

The name and address of the owners of the Claim for which this is prepared is

Roadrunner Prospector's Club Inc.

P.O. Box 56804

Phoenix, AZ. 85079

THIS IS NOT A CHANGE OF ADDRESS

Signature: Michael Grant

RECEIVED
D.L.M. AZ STATE OFFICE
PHOENIX, ARIZONA
AUG 23 2 27 PM 1996

20
604

When recorded mail to:

Name: Roadrunner Prospector's Club

Address: P.O. Box 56804

City/State/Zip: Phoenix, AZ. 85079

**MAINTENANCE FEE PAYMENT IN LIEU OF ASSESSMENT WORK FOR THE
UPCOMING ASSESSMENT YEAR BEGINNING SEPTEMBER 1, 1996.**

AMC #	Claim Name	County	County Data	Town- ship	Range	Section
328690	Calf #2	Yavapai	2746 689	8N	1W	10
328691	Calf #3	Yavapai	2746 691	8N	1W	10
328692	Calf #4	Yavapai	2746 693	8N	1W	10
328693	Calf #5	Yavapai	2746 695	8N	1W	10
328694	D. Udder 7	Yavapai	2746 697	8N	1W	23
328695	D. Udder 8	Yavapai	2746 699	8N	1W	23
328696	D. Udder 9	Yavapai	2746 701	8N	1W	14
328703	CeeDee #1	Yavapai	2746 703	8N	1W	5
328704	CeeDee #5	Yavapai	2746 705	8N	1W	5
328705	Genes Dream	Yavapai	2746 707-708	9.5N	2E	20,21
329388	Bad Luck	Yavapai	2780 912-913	12N	1W	14 23
329389	No Luck	Yavapai	2780 914-915	12N	1W	23
329390	Good Luck	Yavapai	2780 916-917	12N	1W	23 24
329391	Great Luck	Yavapai	2780 918-919	12N	1W	24
329392	Clinton	Yavapai	2780 920-921	12N	1W	30
				12N	2W	25
329393	Clyde	Yavapai	2780 922-923	12N	1W	30
				12N	2W	25
329394	Bonny	Yavapai	2780 924-925	12N	1W	30

The name and address of the owners of the Claim for which this is prepared is

Roadrunner Prospector's Club Inc.

P.O. Box 56804

Phoenix, AZ. 85079

THIS IS NOT A CHANGE OF ADDRESS

RECEIVED
B.L.M. AZ STATE OFFICE
Aug 23 2 27 PM '96
PHOENIX, ARIZONA

Signature: Michael Grant - Agent

34

When recorded mail to:

Name: Roadrunner Prospector's Club

Address: P.O. Box 56804

City/State/Zip: Phoenix, AZ. 85079

**MAINTENANCE FEE PAYMENT IN LIEU OF ASSESSMENT WORK FOR THE
UPCOMING ASSESSMENT YEAR BEGINNING SEPTEMBER 1, 1996.**

AMC #	Claim Name	County	County Data	Town- ship	Range	Section
38911	Diablo Placer	LaPaz	1089 958-959	4N	20W	24,25
232554	Megan Rose	LaPaz	85 16	4N	20W	26
248830	Sleeper	LaPaz	86 102	4N	20W	26
248832	Downstream	LaPaz	86 0567	4N	20W	26
259813	D6 Placer	LaPaz	86 4195	4N	20W	26
259814	Eastside Placed	LaPaz	86 4196	4N	20W	23
259815	Freeway Placer	LaPaz	86 4179	4N	20W	25
292017	C-6 Placer	LaPaz	86 6719	4N	20W	23
292924	CD7 Placer	LaPaz	86 6943	4N	20W	14,15,23

RECEIVED
B.L.M. AZ STATE OFFICE
AUG 23 2 27 PM '96
PHOENIX, ARIZONA

The name and address of the owners of the Claim for which this is prepared is

Roadrunner Prospector's Club Inc.

P.O. Box 56804

Phoenix, AZ. 85079

THIS IS NOT A CHANGE OF ADDRESS

Signature: Michael Grant - Agent

1/24

142355, 321061.

89414

\$100.00 MAINTENANCE FEE PAYMENT
FOR 1995 IN LIEU OF ASSESSMENT
DUE ON OR BEFORE AUGUST 31, 1994

BUREAU OF LAND MANAGEMENT
ARIZONA STATE OFFICE
3707 N. 7TH STREET
PHOENIX, ARIZONA 85014 (OR)
P. O. BOX 16563, ZIP CODE 85011

82212

235841
174224
280730
COUNT: 18 \$1,800.00
FOR OFFICIAL USE ONLY

291104
126405
247112

48976
62606
316493

B L M SERIAL NUMBERS

NAMES OF CLAIMS/SITES

A MC	235841	THRU A MC	235842	✓	Betty #4 - #5	✓
A MC	174224	THRU A MC	174225	✓	Big Rock #1 - #2	✓
A MC	280730	THRU A MC	280731	✓	Camp #1 - #2	✓

(OR) IF NOT CONSECUTIVE NUMBERS, LIST SEPARATELY BELOW:

B L M SERIAL NUMBERS

NAMES OF CLAIMS/SITES

A MC	291104	✓	Cas #2	✓
A MC	126406	✓	La Siesta #2	✓
A MC	247112	✓	Sando	✓
A MC	48976	✓	Aquarius #1	✓
A MC	62606	✓	Aquarius #2	✓
A MC	48977	✓	Aquarius #3	✓
A MC	48978	✓	Aquarius #4	✓
A MC	316493	✓	Aquarius Ext	✓
A MC	82213	✓	Bean Bag #1	✓
A MC	89414	✓	Bean Bag #2	✓
A MC	142356	✓	Donkey Mine #4	✓
A MC	321061	✓	Lefty #2	✓

CLAIMANT'S NAME: Roadrunner Prospectors Club, Inc.
 ADDRESS: P. O. Box 56804
 CITY: Phoenix STATE: Arizona
 PHONE: (602) 274-2521 ZIP: 85079

TIME
STAMP

RECEIVED
BLM AZ STATE OFFICE
PHOENIX, ARIZONA
Aug 29 1 41 PM '94

CHECK HERE IF THIS IS A CHANGE OF ADDRESS.

FOR OFFICIAL USE ONLY

ENTERED INTO COMPUTER: 10-3-94 *JJB* 10-25-94
 DATE INITIALS VERIFIED

UNITED STATES
DEPARTMENT OF THE INTERIOR
BUREAU OF LAND MANAGEMENT

RECEIPT AND ACCOUNTING ADVICE

NO. 2124737

RS/AZ

08/29/94

Subject: CLEAR MAINTENANCE FEE 1995 (175)

2 90 13

17,500.00

Applicant:

ROADRUNNER PROSPECTORS CLUB
P.O. BOX 58804
DENVER, CO 85079

SAME - CK #2397

Remitter: (602) 274-2521

Assignor:

OVER →

LEASE MANAGEMENT DATA										<input type="checkbox"/> NEW	<input type="checkbox"/> UPDATE	<input type="checkbox"/> PAYMENT
ORIGINAL SERIAL NO.	ASG.	TYPE	ST.	CTY.	FUND SYMBOL			ACRES/UNITS	RATE			
AMC 326754, ET AL												
AMOUNT	ANV. DATE	EXP. DATE	BILL CYC.	S/C	DISTRICT	NEXT BILL	MISC. DATA	U of M	ACTUAL UNITS			
ASSIGNMENT SERIAL NO.	ASG.	TYPE	ST.	CTY.	FUND SYMBOL			ACRES/UNITS	RATE			
AMOUNT	ANV. DATE	EXP. DATE	BILL CYC.	S/C	DISTRICT	NEXT BILL	MISC. DATA	U of M	ACTUAL UNITS			

APPLY REMITTANCE			
ACTION	FUND SYMBOL	CTY.	AMOUNT
FILING FEE			
RENTAL			
UNEARNED			
REFUND			
TOTAL			
AMOUNT DUE			

Remarks:

326754-326771 292017
 326311-326319 292924
 326322-326327 259813-815
 329388-329395 38911
 327992 248830-832
 36282-36283 232554
 127666-127669 294601
 308433-308434 235841-842
 174224-225
 280730-731

BY: 211542 DATE:

Lease in Escrow?
 KGS?
 Auto Escalates?
 Auto Renew?

Of Interest?
 Operating Rights?
 Operator
 Bond Filed?

FOR MMS USE ONLY

BILLEE NUMBER
 OCS SECTION
 CODE

FOREST REFUGE

CASE FOLDER COPY

208 OVER



**\$100.00 MAINTENANCE FEE PAYMENT
FOR 1995 IN LIEU OF ASSESSMENT
DUE ON OR BEFORE AUGUST 31, 1994**

BUREAU OF LAND MANAGEMENT
ARIZONA STATE OFFICE
3707 N. 7TH STREET
PHOENIX, ARIZONA 85014 (OR)
P. O. BOX 16563, ZIP CODE 85011

300332
11413
89414 <small>JD</small> PLL
COUNT: <u>7</u> \$ <u>700.00</u>
FOR OFFICIAL USE ONLY

B L M SERIAL NUMBERS	NAMES OF CLAIMS/SITES
A MC <u>89420</u> THRU A MC <u>89423</u>	Wolf #1 - #4 <input checked="" type="checkbox"/>
A MC <u>300332</u> THRU A MC <u>300333</u>	Wolf #5 - #6 <input checked="" type="checkbox"/>
A MC <u>**</u> THRU A MC _____	_____

(OR) IF NOT CONSECUTIVE NUMBERS, LIST SEPARATELY BELOW:

B L M SERIAL NUMBERS	NAMES OF CLAIMS/SITES
A MC <u>11413</u>	Wednesday Hope #4 <input checked="" type="checkbox"/>
A MC <u>*</u>	_____
A MC <u>*</u>	_____
A MC <u>*</u>	_____
A MC <u>*</u>	_____
A MC <u>*</u>	_____
A MC <u>*</u>	_____
A MC <u>*</u>	_____
A MC <u>*</u>	_____
A MC <u>*</u>	_____
A MC <u>*</u>	_____
A MC <u>*</u>	_____

CLAIMANT'S NAME: <u>Roadrunner Prospectors Club, Inc.</u>	TIME STAMP
ADDRESS: <u>P. O. Box 56804</u>	
CITY: <u>Phoenix</u> STATE: <u>Arizona</u>	
PHONE: <u>602 274-2521</u> ZIP: <u>85079</u>	
<input type="checkbox"/> CHECK HERE IF THIS IS A CHANGE OF ADDRESS.	

RECEIVED
 B.L.M. AZ STATE OFFICE
 PHOENIX, ARIZONA
 Aug 29 1 41 PM '94

FOR OFFICIAL USE ONLY		
ENTERED INTO COMPUTER: <u>10-3-94</u>	<u>JB</u>	<u>10-25-94</u>
<small>DATE</small>	<small>INITIALS</small>	<small>VERIFIED</small>

UNITED STATES
DEPARTMENT OF THE INTERIOR
BUREAU OF LAND MANAGEMENT

RECEIPT AND ACCOUNTING ADVICE

NO. 2124737

RS/AZ

08/29/94

Subject: CLAIM MAINTENANCE FEE 1995 (178)

98 13

17,500.00

Applicant:

ROADRUNNER PROSPECTORS CLUB
P.O. BOX 56804
PHOENIX, AZ 85079

98-13 - OK #2397

Remitter: (602) 274-2521

Assignor:

OVER →

LEASE MANAGEMENT DATA									
<input type="checkbox"/> NEW <input type="checkbox"/> UPDATE <input type="checkbox"/> PAYMENT									
ORIGINAL SERIAL NO.	ASG.	TYPE	ST.	CTY.	FUND SYMBOL			ACRES/UNITS	RATE
AMC 326754, ET AL									
AMOUNT	ANV. DATE	EXP. DATE	BILL CYC.	S/C	DISTRICT	NEXT BILL	MISC. DATA	U of M	ACTUAL UNITS
ASSIGNMENT SERIAL NO.	ASG.	TYPE	ST.	CTY.	FUND SYMBOL			ACRES/UNITS	RATE
AMOUNT	ANV. DATE	EXP. DATE	BILL CYC.	S/C	DISTRICT	NEXT BILL	MISC. DATA	U of M	ACTUAL UNITS

APPLY REMITTANCE			
ACTION	FUND SYMBOL	CTY.	AMOUNT
FILING FEE			
RENTAL			
UNEARNED			
REFUND			
TOTAL			
AMOUNT DUE			

Remarks:

292017
 326754-326771 292924
 326311-326319 259813 = 815
 326322-326327 38911
 329388-329395 248830-832
 327992 232554
 36282-36283 294601
 127666-127669 235841-842
 308433-308434 174224-225
 BY: 211542 280730-731
 DATE:


Lease in Escrow?
 KGS?
 Auto Escalates?
 Auto Renew?

Of Interest?
 Operating Rights?
 Operator
 Bond Filed?

FOR MMS USE ONLY

BILLEE	FOREST REFUGE
NUMBER	
OCS SECTION	
CODE	


CASE FOLDER COPY



108-OVER

291104
 126406
 247112
 48976 - 48978
 62606
 316493
 82213
 89414
 142356
 321061
 281321-281322

AMOUNT	AMOUNT	AMOUNT	AMOUNT	AMOUNT	AMOUNT	AMOUNT	AMOUNT	AMOUNT	AMOUNT
95198-205									
96051-053									
236096									
244561									
92803									
112605-112606									
252917-918									
126534-538									
129334									
157621									
102389									
74734-1									
258455-8									
76951									
130489									
313839-840									
314631									
191670-671									
328694-696									
196365									
170911									
89420-423									
300332-300333									
11413									
329013-023									
328698-328705									
328689-693									
329800-801									
328593-606									





**ROADRUNNER
PROSPECTORS'
CLUB, INC.**

P.O. Box 56804 • Phoenix, Arizona 85079

To BHM

36282 292924
127666 259812
211542 38911
292017 6 pages 248793

We are submitting rental fees for 1993 and 1994 (^{\$}200⁰⁰ each) on the following claims.

<u>Claim Name</u>	<u>AMC #</u>	<u>Claim Name</u>	<u>AMC #</u>
(Bedrock #1 - 36282)	82212	Cas #2 ✓ - 291104 / SR	291104
(Bedrock #2 - 36283)	235841	La Siesta #2 - 126406 /	126405
(Diamond #1 - 127666)	89414	(Ocotillo #1 - 308433)	316493
(Diamond #2 - 127667)	235841	(Ocotillo #2 - 308434)	
(Diamond #3 - 127668)	235841	✓ Sando - 247112 /	
(Diamond #4 - 127669)	235841	✓ Aquarius #1 - 48976 /	
✓ The Hambley - 211542 ✓		✓ Aquarius #2 - 62606 /	
✓ C-6 Placer - 292017 ✓		(Aquarius #3 - 48977)	
✓ CD 7 Placer - 292924 ✓		(Aquarius #4 - 48978)	
✓ D6 Placer - 259813 ✓		✓ Aquarius Ext. - 316493 /	
✓ Diablo Placer - 38911 ✓		✓ Bean Bag #1 - 82213 ✓	
✓ Downstream Placer - 248832 ✓		✓ Bean Bag #2 - 89414 ✓	
✓ Eastside Placer - 259814 ✓		(Betty #4 - 235841)	
✓ Freeway Placer - 259815 ✓		(Betty #5 - 235842)	
✓ Meagan Rose - 232554 ✓		(Big Rock #1 - 174224)	
✓ Sleeper Placer - 248830 ✓		(Big Rock #2 - 174225)	
✓ Sleeper Placer #2 - 248831 ✓		(Camp #1 - 280730)	
✓ Upstream Placer - 294601 ✓		(Camp #2 - 280731)	

Aug 30 9 44 AM '93
RECEIVED
B.L.M. AZ STATE OFFICE

93 + 94
ENTERED IN COMPUTER
10-15-93 Strains



**ROADRUNNER
PROSPECTORS'
CLUB, INC.**

P.O. Box 56804 • Phoenix, Arizona 85079

to BLM

Rental fees of \$200⁰⁰ each for 1993 and 1994 continued.

74734
196365
258455
170911
11413
89414
300332
SR

<u>Claim Name</u>	<u>AMC #</u>	<u>Claim Name</u>	<u>AMC #</u>
Sharon Tee #1	- 74734	Wednesday Hope #1	- 170911 ✓
Sharon Tee #2	- 74735	Wednesday Hope #4	- 11413 ✓
Sharon Tee #3	- 74736	Wolf #1	- 89420
Sharon Tee #4	- 74737	Wolf #2	- 89421 ✓
Turkey Buzzard #1	- 196365 ✓	Wolf #3	- 89422
Turkey Buzzard #2	- 258456	Wolf #4	- 89423
Turkey Buzzard #3	- 258457	Wolf #5	- 300332 ✓
Turkey Buzzard #4	- 258458	Wolf #6	- 300333 ✓
Turkey Buzzard Ext.	- 258455 ✓		

Paid rental fees of \$200 each
on 90 claims for
1993 and 1994

93 + 94
ENTERED IN COMPUTER

\$18,000

10-15-93 SRW

paid rental fees of \$100⁰⁰ each
on 33 claims for 1994,
located and paid 100⁰⁰ in
1993

\$ 3,300.

Total \$21,300⁰⁰

PHOENIX, ARIZONA

AUG 30 9 44 AM '93

RECEIVED
B.L.M. AZ STATE OFFICE

Accty Advice # 2044830

**AFFIDAVIT OF
PERFORMANCE OF
ANNUAL ASSESSMENT WORK**

TD MN-2 © LawForms 3-80



Effective Date August 31, 1991	County and State Yavapai County, Arizona
AFFIANT (Name, Address, and Zip Code) Neal S. White HC 74 Box 4022 Mayer, Az. 86333	OWNERS OF MINING CLAIM (Names, Addresses, and Zip Codes) GONDAY DEVELOPMENT RICHMAR CORP. Richard Gonday 18601 LBJ Freeway Southwest 530 Mesquite, Texas 75087
Mining Claim (Name, Number, and Mining District) (SEE BELOW)	Period of Time Covered by this Affidavit (give dates) From Sept. 1, 1991 thru Aug. 31, 1992
Recording and Filing Information The Location Notice of this Mining Claim is recorded at Docket _____, Page _____, Mining District, in the Office of the County Recorder of _____ County, Arizona. The Location Notice is also filed under filing serial number _____ with the proper BLM office Located in _____ in the State of _____	

PURSUANT TO ARS §27-208 and 43-CFR 3833.2 Affiant States:

1. Affiant is a citizen of the United States, is over 18 years of age, resides at the above address and is personally acquainted with the above described mining claim.
2. During the period of time stated above, at least \$ 650.00 worth of work and improvements were done and performed upon Mining Claim not including the location work of the claim.
3. The work and improvements were made by and at the expense of the above named Owner of Mining Claim for the purposes of complying with the laws of the United States pertaining to assessment or annual work.
4. The following persons were employed by Owner of Mining Claim and labored upon Mining Claim and did the work and improvements:

Having performed the assessment work on the various owned mining claims the undersigned (affiant) knows and attests that the facts stated are true.

RECEIVED
BLM AZ STATE OFFICE
COST
Dec 22 2 12 PM '92
PHOENIX, ARIZONA

5. The following work was performed on Mining Claim:

AMC NOS.	CLAIM NAME	LN	RANGE	SEC.	Yavapai County		LA LABOR	COST
					BOOK	PAGE		
89416	ARCO No. 1	11N	1W	1	959	389	Mine, Mill	\$100.00
89417	ARCO No. 2	11N	1W	1	959	390	Mine, Mill	\$100.00
89418	ARCO No. 3	11N	1W	1-6	959	391	Mine, Mill	\$100.00
89419	ARCO No. 4	11N	1W	6	959	392	Mine, Mill	\$100.00
299443	ARCO SPREAD No. 1	11N	1W	1-12	2316	734	Mine, Mill	\$150.00
299444	ARCO SPREAD No. 2	11N	1E	6-7	2316	735	Mine, Mill	\$100.00
TOTAL								\$650.00

X *Neal S. White*
Signatures of Affiant

STATE OF <u>Arizona</u> COUNTY OF <u>Maricopa</u> Date of Verification _____	Verification. On this date, before me, a Notary Public, personally appeared: <u>Neal S. White</u> who, being duly sworn upon oath, stated that he had read this document and knows of his own knowledge that the facts stated within are true and correct, except for those matters based on information which he believes to be true.	Signature of Notary Public: <i>Faye S. Rawlinson</i> Notary Expiration Date: _____ OFFICIAL SEAL FAYE S. RAWLINSON NOTARY PUBLIC - STATE OF ARIZONA MARICOPA COUNTY My Comm. Expires Mar. 31, 1994
--	--	--

INSTRUCTIONS: Record in Office of County Recorder for County where claim is located proper BLM office before December 30 each year.

This instrument was recorded or filed at the request of:

CERTIFICATE OF RECORDATION OR FILING	
I certify that this instrument was filed or recorded on the date, at the time, in the docket, beginning with the page number, and with the fee number and file number stamped in the top space of this instrument. If the instrument is of multiple pages, the docket and page set forth represent the first page of that instrument and that instrument extends through Docket _____ Page _____	
Official Certifying Recordation	Deputy

The recording official is directed to return this instrument or a copy thereof to the above person.

Bob

**AFFIDAVIT OF
PERFORMANCE OF
ANNUAL ASSESSMENT WORK**

MN-2 © LawForms 3-80



Effective Date AUGUST 31, 1992	County and State YAVAPAI COUNTY, AZ. 86333
AFFIANT (Name, Address, and Zip Code) NEAL S. WHITE HC 74 BOX 4022 MAYER, AZ, 86333	OWNERS OF MINING CLAIM (Names, Addresses, and Zip Codes) FRED LOVE AND MAE MCCULLOUGH 17360 214 AVE SE KENT, WA. 98031
Mining Claim (Name, Number, and Mining District) (SEE BELOW)	Period of Time Covered by this Affidavit (give dates) FROM SEPT 1, 1990 TO AUG. 31, 1992

Recording and Filing Information
The Location Notice of this Mining Claim is recorded at Docket _____, Page _____,
Mining District, in the Office of the County Recorder of _____ County, Arizona.
The Location Notice is also filed under filing serial number **(SEE BELOW)** with the proper BLM office Located in _____ in the State of _____.

- PURSUANT TO ARS §27-208 and 43-CFR 3833.2 Affiant States:
- Affiant is a citizen of the United States, is over 18 years of age, resides at the above address and is personally acquainted with the above described mining claim.
 - During the period of time stated above, at least \$ **300.00** worth of work and improvements were done and performed upon Mining Claim not including the location work of the claim.
 - The work and improvements were made by and at the expense of the above named Owner of Mining Claim for the purposes of complying with the laws of the United States pertaining to assessment or annual work.
 - The following persons were employed by Owner of Mining Claim and labored upon Mining Claim and did the work and improvements:

RECEIVED
S.M. AZ STATE OFFICE
DEC 2 2 12 PM '92
PHOENIX, ARIZONA

5. The following work was performed on Mining Claim:

AMC NO.	CLAIM NAME	FN	R	YAVAPAI COUNTY BOOK PAGE	LABOR	RECOVERY
313719	BULL ROAD NO. 3	1 1/2	1E	2350 605	MINING	\$300.00

Having performed the above work, the undersigned attests that the facts stated are true.

STATE OF: Arizona COUNTY OF: Maricopa Date of Verification	Signatures of Affiant X Neal S. White Verification. On this date, before me, a Notary Public, personally appeared: Neal S. White who, being duly sworn upon oath, stated that he had read this document and knows of his own knowledge that the facts stated within are true and correct, except for those matters based on information which he believes to be true.	Signature of Notary Public: Faye S. Rawlinson Notary Seal: FAYE S. RAWLINSON NOTARY PUBLIC - STATE OF ARIZONA MARICOPA COUNTY Expiration Date: December 31, 1994
--	---	---

INSTRUCTIONS: Record in Office of County Recorder for County where claim is located before December 30 each year.
This instrument was recorded or filed at the request of:

CERTIFICATE OF RECORDATION OR FILING

I certify that this instrument was filed or recorded on the date, at the time, in the docket, beginning with the page number, and with the fee number and file number stamped in the top space of this instrument. If the instrument is of multiple pages, the docket and page set forth represent the first page of that instrument and that instrument extends through Docket _____ Page _____.

Official Certifying Recordation _____ Deputy _____

The recording official is directed to return this instrument or a copy thereof to the above person.

**AFFIDAVIT OF
PERFORMANCE OF
ANNUAL ASSESSMENT WORK**

MN-2 © LawForms 3-80



Effective Date <u>AUG. 31, 1992</u>	County and State <u>YAVAPAI COUNTY, AZ.</u>
AFFIANT (Name, Address, and Zip Code) <u>NEAL S. WHITE PO BOX 4087 MAYRA, AZ, 86333</u>	OWNERS OF MINING CLAIM (Names, Addresses, and Zip Codes) <u>BUD WATTERS 63 PANORAMA DR. PRESCOTT VALLEY AZ 86312</u>
Mining Claim (Name, Number, and Mining District) <u>(SEE BELOW)</u>	Period of Time Covered by this Affidavit (give dates) <u>SEPT 1, 1991 - THRU AUG 31, 1992</u>

Recording and Filing Information
 The Location Notice of this Mining Claim is recorded at Docket _____, Page _____,
 Mining District, in the Office of the County Recorder of _____ County, Arizona.
 The Location Notice is also filed under filing serial number _____ with the proper BLM office Located in _____ in the State of _____.

PURSUANT TO ARS §27-208 and 43-CFR 3833.2 Affiant States:

1. Affiant is a citizen of the United States, is over 18 years of age, resides at the above address and is personally acquainted with the above described mining claim.
2. During the period of time stated above, at least \$ 150.00 worth of work and improvements were done and performed upon Mining Claim not including the location work of the claim.
3. The work and improvements were made by and at the expense of the above named Owner of Mining Claim for the purposes of complying with the laws of the United States pertaining to assessment or annual work.
4. The following persons were employed by Owner of Mining Claim and labored upon Mining Claim and did the work and improvements:

(SEE ABOVE AFFIANT)

5. The following work was performed on Mining Claim:

<u>AMC NO.</u>	<u>NAME OF CLAIM</u>	<u>TAL</u>	<u>R</u>	<u>SECTION</u>
<u>316919</u>	<u>LUCKY STRIKE NO. 1</u>	<u>13M</u>	<u>2W</u>	<u>16</u>
	<u>BEING THE SE 1/4 SW 1/4 SW 1/4</u>			

RECEIVED
BLM AZ STATE OFFICE
Dec 22 2 10 PM '92
PHOENIX, ARIZONA

STATE OF: <u>Arizona</u> COUNTY OF: <u>Maricopa</u> Date of Verification: _____	Signatures of Affiant <u>Neal S. White</u> Verification. On this date, before me, a Notary Public, personally appeared: <u>Neal S. White</u> who, being duly sworn upon oath, stated that he had read this document and knows of his own knowledge that the facts stated within are true and correct, except for those matters based on information which he believes to be true.	Signature of Notary Public: <u>Faye S. Rawlinson</u> Notary Seal: FAYE S. RAWLINSON, NOTARY PUBLIC - STATE OF ARIZONA, MARICOPA COUNTY, My Comm. Expires 12/31/94
---	---	--

INSTRUCTIONS: Record in Office of County Recorder for County where claim is located before December 30 each year.
 This instrument was recorded or filed at the request of: _____

CERTIFICATE OF RECORDATION OR FILING

I certify that this instrument was filed or recorded on the date, at the time, in the docket, beginning with the page number, and with the fee number and file number stamped in the top space of this instrument. If the instrument is of multiple pages, the docket and page set forth represent the first page of that instrument and that instrument extends through Docket _____ Page _____

Official Certifying Recordation _____ Deputy _____

The recording official is directed to return this instrument or a copy thereof to the above person.

AFFIDAVIT OF PERFORMANCE OF ANNUAL ASSESSMENT WORK

MN-2 © LawForms 3-80



Effective Date August 31, 1992	County and State Yavapai County, Arizona
AFFIANT (Name, Address, and Zip Code) Neal S. White HC 74 Box 4022 Mayer, Az. 86333	OWNERS OF MINING CLAIM (Names, Addresses, and Zip Codes) (SEE ATTACHED EXHIBITS "A") (GROUP CLAIMS)
Mining Claim (Name, Number, and Mining District) (SEE ATTACHED EXHIBITS "A")	Period of Time Covered by this Affidavit (give dates) From Sept. 1, 1991 thru Aug. 31, 1993

Recording and Filing Information
 The Location Notice of this Mining Claim is recorded at Docket _____, Page _____,
 Mining District, in the Office of the County Recorder of _____ County, Arizona.
 The Location Notice is also filed under filing serial number **(SEE ATTACHED EXHIBIT "A")** _____ with the proper BLM office Located in _____ in the State of _____.

PURSUANT TO ARS §27-208 and 43-CFR 3833.2 Affiant States:

- Affiant is a citizen of the United States, is over 18 years of age, resides at the above address and is personally acquainted with the above described mining claim.
- During the period of time stated above, at least \$ **2500.00** worth of work and improvements were done and performed upon Mining Claim not including the location work of the claim.
- The work and improvements were made by and at the expense of the above named Owner of Mining Claim for the purposes of complying with the laws of the United States pertaining to assessment or annual work.
- The following persons were employed by Owner of Mining Claim and labored upon Mining Claim and did the work and improvements:

Having performed the assessment work on the various owned Group mining claims, the undersigned knows and attests that the facts stated are true.

X Neal S. White
Neal S. White

RECEIVED
 L.M. AZ STATE OFFICE
 DEC 22 2 10 PM '92
 PHOENIX, ARIZONA

- The following work was performed on Mining Claim:

(SEE ATTACHED EXHIBIT "A")

Signatures of Affiant Neal S. White

STATE OF: Arizona
 COUNTY OF: Maricopa
 Date of Verification _____

Verification. On this date, before me, a Notary Public, personally appeared: NEAL S. White who, being duly sworn upon oath, stated that he had read this document and knows of his own knowledge that the facts stated within are true and correct, except for those matters based on information which he believes to be true.

Signature of Notary Public: Faye S. Rawlinson
 Notary Expiration Date: _____

OFFICIAL SEAL
 FAYE S. RAWLINSON
 NOTARY PUBLIC - STATE OF ARIZONA
 My Comm. Expires Mar. 31, 1994

INSTRUCTIONS: Record in Office of County Recorder for County where claim is located proper BLM office before December 30 each year.
 This instrument was recorded or filed at the request of: _____

CERTIFICATE OF RECORDATION OR FILING

I certify that this instrument was filed or recorded on the date, at the time, in the docket, beginning with the page number, and with the fee number and file number stamped in the top space of this instrument. If the instrument is of multiple pages, the docket and page set forth represent the first page of that instrument and that instrument extends through Docket _____ Page _____

Official Certifying Recordation _____ Deputy _____

The recording official is directed to return this instrument or a copy thereof to the above person.

Performance of Annual Assessment work
from September 1, 1991 Thru August 31, 1992
on Various owned Mining Claims.

Work Performed by:
Neal S. White
HC 74 Box 4022
Mayer, Az. 86333

Page 2 of 2

EXHIBIT "A"

OWNERS	AMC NUMBER	CLAIM NAME	TN	RANGE	SEC	YAVAPAI COUNTY		LABOR PERFORMED	COST
						book	Page		
Ruben Ceballos	296414	Next door No. 3	13N	1W	5	2159	575	Mine, Mill, Recover.	100.0
" "	226720	Next door No. 8	13N	1W	5	1655	262	Mine, Mill, Recover.	100.0
Steve Amalong	236625	Next door No. 11	13N	1W	8	1717	896	Mine, Mill, Recover.	100.0
Neal S. White	293698	Bull Road No. 1	11 1/2 N	1E	30	2132	689	Mine, Mill, Recover.	100.0
" "	293699	Bull Road No. 2	11 1/2 N	1E	30	2132	691	Mine, Mill, Recover	100.0
" "	293700	Bull Road No. 3	11 1/2 N	1E	20	2132	693	Mine, Mill, Recover	100.0
" "	293701	Bull Road No. 4	11 1/2 N	1E	19	2132	695	Mine, Mill, Recover	100.0
Stephen W. Fehr	313720	Bull Road No. 6	11 1/2 N	1E	20	2350	609	Mine, Mill, Recover	100.0
" S. White	313721	Bull Road No. 7	11 1/2 N	1E	20	2350	611	Mine, Mill, Recover	100.0
" "	313724	Bull Road No. 10	11 1/2 N	1E	19	2350	617	Mine, Mill, Recover	100.0
Neal S. White	226870	Downstream No. 1	11N	2E	5	1657	756	Mine, Mill, Recover	100.0
" "	226871	Downstream No. 2	11N	2E	5	1657	758	Mine, Mill, Recover	100.0
" "	226872	Downstream No. 3	11N	2E	8	1657	760	Mine, Mill, Recover	100.0
" "	226873	Downstream No. 4	11N	2E	8	1657	762	Mine, Mill, Recover	100.0
" "	226874	Downstream No. 5	11N	2E	8	1657	764	Mine, Mill, Recover	100.0
" "	236627	Downstream No. 6	11N	2E	5	1717	891	Mine, Mill, Recover	100.0
Kenneth Lottes	237196	A-Fria-Bug No. 2	11N	3E	20	1721	738	Mine, Mill, Recover	100.0
" "	237197	A-Fria-Bug No. 3	11N	3E	20	1721	740	Mine, Mill, Recover	100.0
Neal S. White	237198	A-Fria-Bug No. 4	11N	3E	20	1721	742	Mine, Mill, Recover	100.0
Neal S. White	237199	A-Fria-Bug No. 5	11N	3E	20	1721	744	Mine, Mill, Recover	100.0
" "	226725	Hot Dog No. 5	12N	1E	22	1655	272	Mine, Mill, Recover	100.0
Neal S. White	226726	Hot Dog No. 6	12N	1E	22	1655	274	Mine, Mill, Recover	100.0
Tom Jokilehto	226727	Hot Dog No. 7	12N	1E	23	1655	276	Mine, Mill, Recover	100.0
Tom Jokilehto	226728	Hot Dog No. 8	12N	1E	23	1655	278	Mine, Mill, Recover	100.0
Steve Amalong	240139	Hot Dog No. 10 S 1/2	12N	1E	15	1671	864	Mine, Mill, Recover	100.0

TOTAL \$.....\$2500.00

RECEIVED
BLM. AZ STATE OFFICE
DEC 27 10 34 AM '92
PHOENIX, ARIZONA

25
208

UNITED STATES
DEPARTMENT OF THE INTERIOR
BUREAU OF LAND MANAGEMENT

RECEIPT AND ACCOUNTING ADVICE

NO. 1905902⁰⁴
CP/AZ 12/22/92
1 41 12
OK
175.00

Subject: AFFIDAVITS OF ASSESSMENT WORK (33)
LOCATION NOTICE (1) AMC 325646

Applicant: NEAL S WHITE
HC 74 BOX 4022
MAYER, AZ 86333

Separated

SAME - CASH

Remitter:

Assignor:

LEASE MANAGEMENT DATA									
<input type="checkbox"/> NEW <input type="checkbox"/> UPDATE <input type="checkbox"/> PAYMENT									
ORIGINAL SERIAL NO.	ASG.	TYPE	ST.	CTY.	FUND SYMBOL			ACRES/UNITS	RATE
AMC 89416, ET AL									
AMOUNT	ANV. DATE	EXP. DATE	BILL CYC.	S/C	DISTRICT	NEXT BILL	MISC. DATA	U of M	ACTUAL UNITS
ASSIGNMENT SERIAL NO.	ASG.	TYPE	ST.	CTY.	FUND SYMBOL			ACRES/UNITS	RATE
AMOUNT	ANV. DATE	EXP. DATE	BILL CYC.	S/C	DISTRICT	NEXT BILL	MISC. DATA	U of M	ACTUAL UNITS

APPLY REMITTANCE

ACTION	FUND SYMBOL	CTY.	AMOUNT
FILING FEE			
RENTAL			
UNEARNED			
REFUND			
TOTAL			
AMOUNT DUE			

Remarks:

ack. cp

BY: _____ DATE: _____

Lease in Escrow?
 KGS?
 Auto Escalates?
 Auto Renew?

Of Interest?
 Operating Rights?
 Operator
 Bond Filed?

FOR MMS USE ONLY		
BILLEE	NUMBER	FOREST REFUGE
OCS SECTION		
CODE		

RUSH

INDEXED & MICROFILMED

RECORDED YAVAPAI COUNTY ARIZONA

INSTRUMENT # 9252136
 OFFICIAL RECORDS OF
 YAVAPAI COUNTY
 LINDA S. WEEDON
 REQUEST OF:
 ROADRUNNER PROSPECTORS CLUB
 DATE: 12/02/92 TIME: 12:15
 FEE: 5.00 SC: 4.00 PT: 1.00
 BOOK 2564 PAGE 775 PAGES: 002

BK
 MAP
 PCL
 \$15

Return Document to:
 RoadRunner Prospectors' Club, Inc.
 P. O. Box 56804
 Phoenix, AZ 85079-6804

For BLM Use Only AZ-3850-1 (July 1992)

AMC 82212 ; 89414
 92803 ; 280730
 281321 SR
 by

Telephone # ()-

- CHECK ONE
- AFFIDAVIT OF PERFORMANCE OF ANNUAL WORK**
 Also fill in ITEMS 1 through 9 and the reverse side of this document.
- NOTICE OF INTENTION TO HOLD**

I intend to hold the claim(s) /site(s) listed on the reverse side of this document for the calendar year 19___. Also fill in ITEMS 1 through 4 and ITEM 9.

NOTICES OF INTENTION TO HOLD ARE FOR MILL SITES AND TUNNEL SITES OR FOR MINING CLAIMS WHEN ASSESSMENT WORK HAS NOT BEEN DONE, REGARDLESS OF WHETHER THE ANNUAL ASSESSMENT HAS BEEN SUSPENDED, DEFERRED, OR NOT YET ACCRUED. THE FILING OF A NOTICE OF INTENTION TO HOLD SHALL NOT RELIEVE THE OWNER OF COMPLYING WITH FEDERAL AND STATE LAWS PERTAINING TO THE PERFORMANCE OF ANNUAL ASSESSMENT WORK. NOTICES OF INTENTION TO HOLD FOR MILL SITES OR TUNNEL SITES NEED NOT BE COUNTY RECORDED. FOR MINING CLAIMS THE FORM FILED WITH BLM MUST BE IDENTICAL TO THE ONE THAT WAS OR WILL BE FILED WITH THE COUNTY

Evidence of Annual Assessment Work or a Notice of Intention to Hold must be filed each calendar year following the calendar year in which the Claim/site was located.

ALL CLAIMS LISTED ON A SINGLE AFFIDAVIT MUST BE CONTIGUOUS.

1. State of Arizona, County of YAVAPAI ss:
 2. I, (Name) John Blankenship
 3. Reside at (Address) P.O. Box 56804
 City PHOENIX County MARICOPA State AZ Zip 85079

being duly sworn, deposes and says that he/she is a citizen of the United States, more than eighteen years of age, that all of the facts set forth in this affidavit/notice, subject to the provisions and penalties of 18 USC 1001 pertaining to the filing of false, fictitious, or fraudulent statements with the United States, are true and correct according to the best of my knowledge, information and belief.

4. Owner's Name and Address (If not shown in items 1-3 above) CHECK HERE IF THIS IS A CHANGE OF ADDRESS
ROADRUNNER PROSPECTORS CLUB INC.
3935 N 31ST AVE
PHX, AZ 85017

5. That I am personally acquainted with the mining claim(s). The work and improvements were made by and at the expense of the owner(s) of said claim(s). Said contiguous group of claims, listed on the reverse side of this document, are situated in the TURKEY CREEK Mining District, YAVAPAI County, Arizona

6. That between the dates starting at 12 o'clock noon on September 1, 19 91 and ending at 12 o'clock noon on September 1, 19 92 at least \$ 1525.00 dollars worth of work and improvements were done and performed upon said claim(s) or upon one or more of a contiguous group of claims for the benefit of all, or wholly or partly outside of a contiguous group of claims for the benefit of all, not including the location work.


7. That the following persons were employed to perform the work and improvements described herein: John Blankenship
Tom Johnson - GENE MROTEK - ERNIE FETZER AL KING

8. That the work and improvements performed were: PROCESSED 15YDS OF PLAGER PER CLAIM - ROAD ROCK TO IMPROVE ACCESS TO CLAIMS.

9. Dated 11-12-92 Signature John Blankenship

SUBSCRIBED AND SWORN TO before me, a Notary Public, this 12 day of Nov 19 92

by John Blankenship
 Notary Public Lawrence S. Adams
 MY COMMISSION EXPIRES 1996



This form is for the purpose of complying with the requirements of the Department of the Interior, Bureau of Land Management and the State of Arizona pertaining to assessment work and/or a notice of intention to hold. 30 USC 28, 43 CFR 3833.2, ARS 27-208. Subject to Paperwork Reduction Act and Privacy Act statements available at the BLM AZ State Office. The form is not copyrighted. It may be reproduced without restriction.

For BLM Use Only
 PHOENIX, ARIZONA
 DEC 17 11 30 AM '92
 BLM AZ STATE OFFICE
 RECEIVED

If the claims/sites have consecutive BLM #'s and are in the same Township, Range and Section(s) they may be listed as follows:

SAMPLE 1-10 A MC 19640-49 Dkt/Pg # 1025/1-10 (or) 4N 20W 36
 RECORDING # 9106173-82

CLAIM/SITE NAME	SERIAL NUMBER	Dkt/Pg or Recording # of ORIGINAL LOCATION NOTICE!	TWN SHP	RNG	SEC(S)
1. BEAN BAG #1 ✓	A MC 82213 ✓	965 338	12N	1W	28
2. BEAN BAG #2 ✓	A MC 89414 ✓	1249 413	12N	1W	28
3. GOODWIN #1 ✓	A MC 92803 ✓	1058 779	12N	1W	28-33
4. CAMP #1	A MC 280730	2016 295	12N	1W	28-33
5. CAMP #2	A MC 280731	2017 243	12N	1W	33
6. CAMP #3	A MC 281321	2017 952	12N	1W	28
7. CAMP #4	A MC 281322	2017 954	12N	1W	28
8.	A MC				
9.	A MC				
10.	A MC				
11.	A MC				
12.	A MC				
13.	A MC				
14.	A MC				
15.	A MC				
16.	A MC				
17.	A MC				
18.	A MC				
19.	A MC				
20.	A MC				
21.	A MC				
22.	A MC				
23.	A MC				
24.	A MC				
25.	A MC				
26.	A MC				
27.	A MC				
28.	A MC				
29.	A MC				
30.	A MC				

FILE WITH: Bureau of Land Management, 3707 North 7th Street, P. O. Box 16563, Phoenix, Arizona 85011 and the respective county recorder, ON OR BEFORE DECEMBER 30th (NOT THE 31st). BLM REQUIRES A \$5.00 NONREFUNDABLE SERVICE CHARGE FOR EACH MINING CLAIM, MILL SITE OR TUNNEL SITE. ANNUAL FILINGS THAT ARE NOT ACCOMPANIED BY PROPER SERVICE CHARGES WILL BE RETURNED WITHOUT FURTHER ACTION BY BLM.

Box

RUSH

INDEXED & MICROFILMED

RECORDED & INDEXED
 INSTRUMENT # 9252153
 OFFICIAL RECORDS OF
 YAVAPAI COUNTY
 LINDA S. WEEDON
 REQUEST OF:
 ROADRUNNER PROSPECTORS CLUB
 DATE: 12/02/92 TIME: 12:15
 FEE: 5.00 SC: 4.00 PT: 1.00
 BOOK 2564 PAGE 809 PAGES: 002

Return Document to:

For BLM Use.

ROADRUNNER PROSPECTORS'
 CLUB, INC.
 P.O. BOX 56804
 PHOENIX, AZ 85079

Telephone # ()-

AMC 89414
 300 332
 SR
 lj

BK	FEE
	5
MAP	#4
PCL	\$5
	\$1
	\$15

CHECK ONE

AFFIDAVIT OF PERFORMANCE OF ANNUAL WORK

Also fill in ITEMS 1 through 9 and the reverse side of this document.

NOTICE OF INTENTION TO HOLD

I intend to hold the claim(s) /site(s) listed on the reverse side of this document for the calendar year 19___. Also fill in ITEMS 1 through 4 and ITEM 9.

NOTICES OF INTENTION TO HOLD ARE FOR MILL SITES AND TUNNEL SITES OR FOR MINING CLAIMS WHEN ASSESSMENT WORK HAS NOT BEEN DONE, REGARDLESS OF WHETHER THE ANNUAL ASSESSMENT HAS BEEN SUSPENDED, DEFERRED, OR NOT YET ACCRUED. THE FILING OF A NOTICE OF INTENTION TO HOLD SHALL NOT RELIEVE THE OWNER OF COMPLYING WITH FEDERAL AND STATE LAWS PERTAINING TO THE PERFORMANCE OF ANNUAL ASSESSMENT WORK. NOTICES OF INTENTION TO HOLD FOR MILL SITES OR TUNNEL SITES NEED NOT BE COUNTY RECORDED. FOR MINING CLAIMS THE FORM FILED WITH BLM MUST BE IDENTICAL TO THE ONE THAT WAS OR WILL BE FILED WITH THE COUNTY.

Evidence of Annual Assessment Work or a Notice of Intention to Hold must be filed each calendar year following the calendar year in which the Claim/site was located.

ALL CLAIMS LISTED ON A SINGLE AFFIDAVIT MUST BE CONTIGUOUS.

1. State of Arizona, County of YAVAPAI ss:
2. I, (Name) NELDA WALKER
3. Reside at (Address) P.O. Box 56804
 City PHOENIX, County MARICOPA, State AZ, Zip 85079

being duly sworn, deposes and says that he/she is a citizen of the United States, more than eighteen years of age, that all of the facts set forth in this affidavit/notice, subject to the provisions and penalties of 18 USC 1001 pertaining to the filing of false, fictitious, or fraudulent statements with the United States, are true and correct according to the best of my knowledge, information and belief.

4. Owner's Name and Address (If not shown in items 1-3 above) CHECK HERE IF THIS IS A CHANGE OF ADDRESS
ROAD RUNNERS PROSPECTORS CLUB INC.
3935 N. 31ST AVE
PHOENIX, AZ 85017

5. That I am personally acquainted with the mining claim(s). The work and improvements were made by and at the expense of the owner(s) of said claim(s). Said contiguous group of claims, listed on the reverse side of this document, are situated in the WOLF CREEK Mining District, YAVAPAI County, Arizona

6. That between the dates starting at 12 o'clock noon on September 1, 1992 and ending at 12 o'clock noon on September 1, 1992 at least \$ 1100.00 dollars worth of work and improvements were done and performed upon said claim(s) or upon one or more of a contiguous group of claims for the benefit of all, or wholly or partly outside of a contiguous group of claims for the benefit of all, not including the location work.

7. That the following persons were employed to perform the work and improvements described herein: TOM WALKER
JOHN BROCK, RUDY SIKLER, GENE MROTEK

8. That the work and improvements performed were: PROCESSED 40YDS OF PLACER
GRAVEL PER CLAIM

9. Dated 10-22-92, Signature Thomas Walker
 SUBSCRIBED AND SWORN TO before me, a Notary Public, this 27 day of OCT 1992
 by THOMAS WALKER

Notary Public Lawrence S. Adams OFFICIAL SEAL
 MY COMMISSION EXPIRES _____
 LAWRENCE S. ADAMS
 Notary Public-State of Arizona
 MARICOPA COUNTY
 My Comm. Exp. 1-9-96

This form is for the purpose of complying with the laws of the United States Department of the Interior, Bureau of Land Management and the State of Arizona pertaining to assessment work and/or a notice of intention to hold. 30 USC 28, 43 CFR 3833.2, ARS 27-208. Subject to Paperwork Reduction Act and Privacy Act statements available at the BLM AZ State Office. The form is not copyrighted. It may be reproduced without restriction.

For BLM Use Only
 PHOENIX, ARIZONA
 DEC 17 11 31 AM '92
 B.L.M. AZ STATE OFFICE
 RECEIVED

If the claims/sites have consecutive BLM #'s and are in the same Township, Range and Section(s) they may be listed as follows:

SAMPLE 1-10 A MC 19640-49 Dkt/Pg # 1025/1-10 (or) 4N 20W 36
 RECORDING # 9106173-82

CLAIM/SITE NAME	SERIAL NUMBER	Dkt/Pg or Recording # of ORIGINAL LOCATION NOTICE!	TWN SHP	RNG	SEC(S)
1. <u>WORK #1</u> ✓	A MC <u>89420</u>	<u>961 - 673</u>	<u>11N</u>	<u>1E</u>	<u>31-6</u>
2. <u>WORK #3</u>)	A MC <u>89422</u>)	<u>961 - 675</u>	<u>11.5N</u>	<u>1E</u>	<u>31</u>
3. <u>WORK #4</u>)	A MC <u>89423</u>)	<u>961 - 676</u>	<u>11.5N</u>	<u>1E</u>	<u>31-6</u>
4. <u>WORK #6</u> ✓	A MC <u>300333</u>	<u>2208 - 524</u>	<u>11N</u>	<u>1E</u>	<u>6</u>
5.	A MC				
6.	A MC				
7.	A MC				
8.	A MC				
9.	A MC				
10.	A MC				
11.	A MC				
12.	A MC				
13.	A MC				
14.	A MC				
15.	A MC				
16.	A MC				
17.	A MC				
18.	A MC				
19.	A MC				
20.	A MC				
21.	A MC				
22.	A MC				
23.	A MC				
24.	A MC				
25.	A MC				
26.	A MC				
27.	A MC				
28.	A MC				
29.	A MC				
30.	A MC				

FILE WITH: Bureau of Land Management, 3707 North 7th Street, P. O. Box 16563, Phoenix, Arizona 85011 and the respective county recorder, ON OR BEFORE DECEMBER 30th (NOT THE 31st). BLM REQUIRES A \$5.00 NONREFUNDABLE SERVICE CHARGE FOR EACH MINING CLAIM, MILL SITE OR TUNNEL SITE. ANNUAL FILINGS THAT ARE NOT ACCOMPANIED BY PROPER SERVICE CHARGES WILL BE RETURNED WITHOUT FURTHER ACTION BY BLM.

4
BOK

RUSH

INDEXED & MICROFILMED



INSTRUMENT # 9252142
OFFICIAL RECORDS OF
YAVAPAI COUNTY
LINDA S. WEEDON
REQUEST OF:
ROADRUNNER PROSPECTORS CLUB
DATE: 12/02/92 TIME: 12:15
FEE: 5.00 SC: 4.00 PT: 1.00
BOOK 2564 PAGE 787 PAGES: 002

Return Document to:

ROADRUNNER PROSPECTORS'
CLUB, INC.
P.O. BOX 56804
PHOENIX, AZ 85079

For BLM Use Only

AZ-3850-1 (July 1992)

AMC 89414
300337
JR

Telephone # ()-

CHECK ONE

AFFIDAVIT OF PERFORMANCE OF ANNUAL WORK

Also fill in ITEMS 1 through 9 and the reverse side of this document.

NOTICE OF INTENTION TO HOLD

I intend to hold the claim(s) /site(s) listed on the reverse side of this document for the calendar year 19___. Also fill in ITEMS 1 through 4 and ITEM 9.

TABLE with columns: TX FEE, MAP #4, PCL \$5, \$1, \$5

NOTICES OF INTENTION TO HOLD ARE FOR MILL SITES AND TUNNEL SITES OR FOR MINING CLAIMS WHEN ASSESSMENT WORK HAS NOT BEEN DONE, REGARDLESS OF WHETHER THE ANNUAL ASSESSMENT HAS BEEN SUSPENDED, DEFERRED, OR NOT YET ACCRUED. THE FILING OF A NOTICE OF INTENTION TO HOLD SHALL NOT RELIEVE THE OWNER OF COMPLYING WITH FEDERAL AND STATE LAWS PERTAINING TO THE PERFORMANCE OF ANNUAL ASSESSMENT WORK. NOTICES OF INTENTION TO HOLD FOR MILL SITES OR TUNNEL SITES NEED NOT BE COUNTY RECORDED. FOR MINING CLAIMS THE FORM FILED WITH BLM MUST BE IDENTICAL TO THE ONE THAT WAS OR WILL BE FILED WITH THE COUNTY.

Evidence of Annual Assessment Work or a Notice of Intention to Hold must be filed each calendar year following the calendar year in which the Claim/site was located.

ALL CLAIMS LISTED ON A SINGLE AFFIDAVIT MUST BE CONTIGUOUS.

- 1. State of Arizona, County of YAVAPAI ss:
2. I, (Name) THOMAS WALKER
3. Reside at (Address) P.O. Box 56804
City PHOENIX, County MARICOPA, State AZ, Zip 85079

being duly sworn, deposes and says that he/she is a citizen of the United States, more than eighteen years of age, that all of the facts set forth in this affidavit/notice, subject to the provisions and penalties of 18 USC 1001 pertaining to the filing of false, fictitious, or fraudulent statements with the United States, are true and correct according to the best of my knowledge, information and belief.

- 4. Owner's Name and Address (If not shown in items 1-3 above) CHECK HERE IF THIS IS A CHANGE OF ADDRESS
ROADRUNNER PROSPECTING CLUB INC.
3935 N. 31ST AVE.
PHOENIX, AZ, 85017

5. That I am personally acquainted with the mining claim(s). The work and improvements were made by and at the expense of the owner(s) of said claim(s). Said contiguous group of claims, listed on the reverse side of this document, are situated in the WOLF CREEK Mining District, YAVAPAI County, Arizona

6. That between the dates starting at 12 o'clock noon on September 1, 19 92 and ending at 12 o'clock noon on September 1, 19 92 at least \$ 900.00 dollars worth of work and improvements were done and performed upon said claim(s) or upon one or more of a contiguous group of claims for the benefit of all, or wholly or partly outside of a contiguous group of claims for the benefit of all, not including the location work.


7. That the following persons were employed to perform the work and improvements described herein: JOHN BLANKENSHIP
GENE MROTRK - TOM WALKER - RUDY SIKLER

8. That the work and improvements performed were: PROCESSED 2540S OF PLACER
GRAVEL PER CLAIM

9. Dated 10-22-92, Signature Thomas Walker

SUBSCRIBED AND SWORN TO before me, a Notary Public, this 22 day of Oct 19 92 by Thomas Walker

Notary Public Lawrence S. Adams
MY COMMISSION EXPIRES Nov 30 1996



For BLM Use Only

PHOENIX, ARIZONA
DEC 11 11 30 AM '92
BLM AZ STATE OFFICE
RECEIVED

This form is for the purpose of complying with the laws of the United States Department of the Interior, Bureau of Land Management and the State of Arizona pertaining to assessment work and/or a notice of intention to hold. 30 USC 28, 43 CFR 3833.2, ARS 27-208. Subject to Paperwork Reduction Act and Privacy Act statements available at the BLM AZ State Office. The form is not copyrighted. It may be reproduced without restriction.

If the claims/sites have consecutive BLM #'s and are in the same Township, Range and Section(s) they may be listed as follows:

SAMPLE 1-10 A MC 19640-49 Dkt/Pg # 1025/1-10 (or) JAN 14NAD 20W 36
 RECORDING # 9106173-82

CLAIM/SITE NAME	SERIAL NUMBER	Dkt/Pg or Recording # of ORIGINAL LOCATION NOTICE!	TWN SHP	RNG	SEC(S)
1. <u>WOLF # 2</u> ✓	A MC <u>89421</u>	✓ <u>961 - 674</u>	<u>11.5N</u>	<u>1E</u>	<u>31</u>
2. <u>WOLF # 5</u> ✓	A MC <u>300332</u>	✓ <u>7208 - 526</u>	<u>11.5N</u>	<u>1E</u>	<u>31</u>
3.	A MC				
4.	A MC				
5.	A MC				
6.	A MC				
7.	A MC				
8.	A MC				
9.	A MC				
10.	A MC				
11.	A MC				
12.	A MC				
13.	A MC				
14.	A MC				
15.	A MC				
16.	A MC				
17.	A MC				
18.	A MC				
19.	A MC				
20.	A MC				
21.	A MC				
22.	A MC				
23.	A MC				
24.	A MC				
25.	A MC				
26.	A MC				
27.	A MC				
28.	A MC				
29.	A MC				
30.	A MC				

FILE WITH: Bureau of Land Management, 3707 North 7th Street, P. O. Box 16563, Phoenix, Arizona 85011 and the respective county recorder, ON OR BEFORE DECEMBER 30th (NOT THE 31st). BLM REQUIRES A \$5.00 NONREFUNDABLE SERVICE CHARGE FOR EACH MINING CLAIM, MILL SITE OR TUNNEL SITE. ANNUAL FILINGS THAT ARE NOT ACCOMPANIED BY PROPER SERVICE CHARGES WILL BE RETURNED WITHOUT FURTHER ACTION BY BLM.

2
Bof

INSTRUMENT # 9238586
 OFFICIAL RECORDS OF
 YAVAPAI COUNTY
 PATSY C. JENNEY
 REQUEST OF:
 ROADRUNNER PROSPECTORS CLUB
 DATE: 09/09/92 TIME: 13:15
 FEE: 5.00 SC: 4.00 PT: 1.00
 BOOK 2530 PAGE 031 PAGES: 001

STATE OF _____)
 COUNTY OF _____) ss. I hereby certify that
 Witness my hand and Official Seal _____ filed for record in
 State of _____

Indexed _____ Paged _____ Blotted _____
 _____ County _____

INDEXED &
 MICROFILMED BY _____

When recorded mail to ROAD Runner Prospectors Club 3935 N. 31st AVE PHX, AZ 85017

MINING DEED

KNOW ALL MEN BY THESE PRESENTS:

281321 92803 82213
 280730 89414

That, for the consideration of ten dollars and other valuable considerations, the receipt whereof is hereby acknowledged, I (we) T. M. JOHNSON

_____ the undersigned Grantor(s), do hereby remise, release and forever quitclaim unto ROADRUNNER PROSPECTORS CLUB, INC.

_____ the grantee(s), all rights, title and interest in and to that certain Mining Claim situated in the TURKEY CREEK Mining District, YAVAPAI County, State of ARIZONA, in Sections 28 & 33 Township 12 NORTH Range 1 WEST GILA & SALT RIVER

Base and Meridian, and more particularly described as follows:

- 1) BEAR BAG #1 PLACER CLAIM AMC # 82213
BOOK 965, PAGE 338, YAVAPAI COUNTY RECORDERS OFFICE
- 2) BEAR BAG #2 ASSOCIATION PLACER CLAIM AMC # 89414
BOOK 1249, PAGE 413, YAVAPAI COUNTY RECORDERS OFFICE
- 3) GOODWIN #1 ASSOCIATION PLACER CLAIM AMC # 92803
BOOK 1058 PAGE 779, YAVAPAI COUNTY RECORDERS OFFICE
- 4) CAMP #1 PLACER CLAIM AMC # 280730
BOOK 2016 PAGE 295, YAVAPAI COUNTY RECORDERS OFFICE
- 5) CAMP #2 PLACER CLAIM AMC # 280731
BOOK # 2017 PAGE 243, YAVAPAI COUNTY RECORDERS OFFICE
- 6) CAMP # 3 PLACER CLAIM AMC # 281321
BOOK # 2017 PAGE 952, YAVAPAI COUNTY RECORDERS OFFICE
- 7) CAMP #4 PLACER CLAIM AMC # 281322
BOOK # 2017 PAGE 954, YAVAPAI COUNTY RECORDERS OFFICE

Together with all the dips, spurs, angles, metals, minerals, acres, rock and earth franchises thereto incident, and also all emements, hereditaments and appurtenances thereto belonging, or otherwise appertaining, including all rents, issues or profits hereof derived.

Dated: 22 APR. 92

T. M. Johnson
 Grantor

ENTERED IN COMPUTER
 9-28-92

ACKNOWLEDGMENT

STATE OF ARIZONA)
 County of Yavapai) ss.

This Mining Deed was acknowledged before me, the undersigned Notary Public, this 22 day of

April, 1992
 By [Signature]

SEAL

My Commission Expires My Commission Expires May 19, 1995

Notary Public



INSTRUMENT # 9238585
 OFFICIAL RECORDS OF
 YAVAPAI COUNTY
 PATSY C. JENNEY
 REQUEST OF:
 ROADRUNNER PROSPECTORS CLUB
 DATE: 09/09/92 TIME: 13:15
 FEE: 5.00 SC: 4.00 PT: 1.00
 BOOK 2530 PAGE 030 PAGES: 001

5
 1
 70

STATE OF _____) I hereby certify
 COUNTY OF _____) **INDEXED & MICROFILMED**
 Witness my hand and Official Seal _____

Indexed Paged Blotted

When recorded, mail to ~~FEED~~ ROAD RUNNER PROSPECTORS CLUB
 3935 N 31st Ave. Phoenix, AZ 85017

MINING DEED

KNOW ALL MEN BY THESE PRESENTS:

That, for the consideration of ten dollars and other valuable considerations, the receipt whereof is hereby acknowledged, I (we)

DARLYNE SMITH

the undersigned Grantor(s), do hereby remise, release and forever quitclaim unto ROADRUNNER PROSPECTORS CLUB, INC.

the grantee(s), all rights, title and interest in and to that certain Mining Claim situated in the TURKEY CREEK Mining District,

YAVAPAI County, State of ARIZONA, in Section 28 & 33

Township 12 NORTH, Range 1 WEST, GILA & SALT RIVER

Base and Meridian, and more particularly described as follows:

1) GOODWIN #1 ASSOCIATION PLACER CLAIM AMC #92803,
BOOK 1058 PAGE 779 YAVAPAI COUNTY RECORDERS OFFICE

RECEIVED
 DEPT. OF STATE OFFICE
 SEP 21 7 51 AM '92
 PHOENIX, ARIZONA

ENTERED IN COMPUTER

4-28-92 JN

Together with all the dips, spurs, angles, metals, minerals, acres, rock and earth franchises thereto incident; and also all appurtenances, hereditaments and appurtenances thereto belonging, or otherwise appertaining, including all rents, issues or profits thereof derived.

Dated: 4/22/92

Darlene Smith
 Grantor

Grantor

ACKNOWLEDGMENT

STATE OF ARIZONA)
 County of YAVAPAI) ss.

This Mining Deed was acknowledged before me, the undersigned Notary Public, this 22 day of

By [Signature] 1992

My Commission Expires May 10, 1990

Notary Public

SEAL

UNITED STATES
DEPARTMENT OF THE INTERIOR
BUREAU OF LAND MANAGEMENT

RECEIPT AND ACCOUNTING ADVICE

No. 1925707

09/87

03/24/92

Subject: TRANSFER OF INTEREST (B) /

1 30 12

40.00

Applicant:
ROAD RUNNER PROSPECTORS CLUB
3939 N. 31ST AVE.
PHOENIX, AZ 85017

SAME - CASH

Remitter:

Assignor:

LEASE MANAGEMENT DATA										<input type="checkbox"/> NEW	<input type="checkbox"/> UPDATE	<input type="checkbox"/> PAYMENT
ORIGINAL SERIAL NO.	ASG.	TYPE	ST.	CTY.	FUND SYMBOL			ACRES/UNITS	RATE			
0000000000												
AMOUNT	ANV. DATE	EXP. DATE	BILL CYC.	S/C	DISTRICT	NEXT BILL	MISC. DATA	U of M	ACTUAL UNITS			
ASSIGNMENT SERIAL NO.	ASG.	TYPE	ST.	CTY.	FUND SYMBOL			ACRES/UNITS	RATE			
AMOUNT	ANV. DATE	EXP. DATE	BILL CYC.	S/C	DISTRICT	NEXT BILL	MISC. DATA	U of M	ACTUAL UNITS			

APPLY REMITTANCE			
ACTION	FUND SYMBOL	CTY.	AMOUNT
FILING FEE			
RENTAL			
UNEARNED			
REFUND			
TOTAL			
AMOUNT DUE			

Remarks:

BY:

DATE:

FOR MMS USE ONLY

BILLEE		FOREST REFUGE
NUMBER		
OCS SECTION		
CODE		

- Lease in Escrow?
- AGS?
- Auto Escalates?
- Auto Renew?

- Of Interest?
- Operating Rights?
- Operator
- Bond Filed?

CASE FOLDER COPY

RUSH

STATE OF ARIZONA,

I hereby certify that the within instrument was recorded and

Fee No.:

ss.

recorded _____

In Docket No. _____



INSTRUMENT # 9147342
OFFICIAL RECORDS OF
YAVAPAI COUNTY
PATSY C. JENNEY
REQUEST OF:

TIM JOHNSON
DATE: 12/10/91 TIME: 12:30
FEE: 5.00 SC: 4.00 PT: 1.00
BOOK 2427 PAGE 437 PAGES: 001

By _____

Deputy Recorder

BK	FEE
MAP	\$4
PCL	\$5
	\$1
	\$15

When recorded mail to **INDEXED & MICROFILMED**

Witness _____

AFFIDAVIT OF PERFORMANCE OF ANNUAL WORK

State of Arizona

County of YAVAPAI

ss.

308251 82213
92803 89414
281321 280730

- The undersigned being duly sworn according to law deposes and says that they are a citizen of the United States, more than eighteen years of age and that all of the facts set forth in this affidavit are true and correct according to the best of their knowledge, information and belief.
- That they are personally acquainted with the following mining claims.

Claim Name	Arizona Mining Claim Number	Claim Type	Location Notice Recorded in Book or Docket No., Page No.	
BESH #1	82213	PLACER	1250	276-277
BESH #2	89414	"	1249	413-414
CAMP 1	280730	"	2015	295
CAMP 2	289731	"	2017	343
CAMP 3	281322	"	2017	952
CAMP 4	281322	"	2017	954

- That between the date of JAN 1991 and JUNE 1991 at least 100.00 WORTH OF WORK AND IMPROVEMENTS (\$100.00) worth of work and improvements were done and performed upon this claim not including location work.

- The work and improvements were made by and at the expense of TIM JOHNSON and owners et al. owner of the mine whose address is Box 164 MEYER AZ 86333

for the purpose of complying with the laws of the United States pertaining to assessment or annual work.

- The name of the people employed by the owner to do the work and improvements were PAUL HINES, TOM & SARA RIEGEL, and others.

- The work and improvements done were drudging, sluicing, Road improvements from flood waters and maintenance

Date 5 Dec 1991

Tim Johnson
Signature

Subscribed to and sworn before me this 10th day of December 1991 by

Thomas M Johnson

My Commission Expires Nov. 11, 1995

My comm. expires _____

Baker Mills
Notary Public

RECEIVED
B.L.H. AZ
STATE OFFICE
DEC 23 1991

SEAL

Forms Inc., P.O. Box 1109 • La Jolla • CA 92038 • U.S. 800-854-1080 • CA 800-542-6232 • Form 8-21

✓ LUCKY TWO 308 251 placer BK 766
✓ GOODWIN #1 92 803 placer 2017 497

all claims CONTINUOUS SECTION 28 and 33
T-12N, R-1W

BOOK 2427 PAGE 437

8

Form 1370-41
(March 1984)

UNITED STATES
DEPARTMENT OF THE INTERIOR
BUREAU OF LAND MANAGEMENT

RECEIPT AND ACCOUNTING ADVICE

No. 1731179

BC/AZ

12/26/91

Subject: AFFIDAVIT OF LABOR (S) ✓
AMC 82213, ET AL

2 73 12

40.00

Applicant:

TIM JOHNSON
PO BOX 164
MAYER, AZ 86333

ok

SAME - CK #113

Remitter: 632-7534

Assignor:

LEASE MANAGEMENT DATA NEW UPDATE PAYMENT

ORIGINAL SERIAL NO.	ASG.	TYPE	ST.	CTY.	FUND SYMBOL	ACRES/UNITS	RATE
AMC 82213, ET AL							

AMOUNT	ANV. DATE	EXP. DATE	BILL CYC.	S/C	DISTRICT	NEXT BILL	MISC. DATA	U of M	ACTUAL UNITS

ASSIGNMENT SERIAL NO.	ASG.	TYPE	ST.	CTY.	FUND SYMBOL	ACRES/UNITS	RATE

AMOUNT	ANV. DATE	EXP. DATE	BILL CYC.	S/C	DISTRICT	NEXT BILL	MISC. DATA	U of M	ACTUAL UNITS

APPLY REMITTANCE

ACTION	FUND SYMBOL	CTY.	AMOUNT
FILING FEE			
RENTAL			
UNEARNED			
REFUND			
TOTAL			
AMOUNT DUE			

Remarks:

ack

BY: *[Signature]*

DATE:

- Lease in Escrow?
- KGS?
- Auto Escalates?
- Auto Renew?

- Of Interest?
- Operating Rights?
- Operator
- Bond Filed?

FOR MMS USE ONLY

BILLEE NUMBER	FOREST REFUGE
OCS SECTION CODE	

CASE FOLDER COPY

89420
300332
JR

RECEIVED
B.L.M. AZ STATE OFFICE
INDEXED &
MICROFILMED
Dec 10 11 56 AM '91

PHOENIX, ARIZONA

RECORDED YAVAPAI COUNTY ARIZONA

INSTRUMENT # 9144391
OFFICIAL RECORDS OF
YAVAPAI COUNTY
PATSY C. JENNEY
REQUEST OF:
ROADRUNNER PROPECTORS CLUB
DATE: 11/19/91 TIME: 13:00
FEE: 5.00 SC: 4.00 PT: 1.00
BOOK 2420 PAGE 466 PAGES: 002

AZ-3850-1 (August 1989)
OMB No. 1004-0114
Expires: May 31, 1991

RUSH

United States Department of the Interior Bureau of Land Management
**AFFIDAVIT OF PERFORMANCE OF ANNUAL WORK
AND/OR NOTICE OF INTENTION TO HOLD**
(ALL CLAIMS LISTED ON A SINGLE AFFIDAVIT MUST BE CONTIGUOUS)

Evidence of Annual Assessment Work or a Notice of Intention to Hold must be filed each calendar year following the calendar year in which the claim/site was located.

FOR AN AFFIDAVIT OF LABOR, FILL IN ALL ITEMS EXCEPT ITEM 5. FOR A NOTICE OF INTENTION TO HOLD, FILL IN ONLY ITEMS 1 THROUGH 5 AND ITEM 10. NOTICES OF INTENTION TO HOLD FOR MILL SITES OR TUNNEL SITES DO NOT NEED TO BE COUNTY RECORDED OR NOTARIZED. FOR MINING CLAIMS THE FORM FILED WITH BLM MUST BE IDENTICAL TO THE ONE THAT WAS OR WILL BE FILED WITH THE COUNTY. FILE ON OR BEFORE DECEMBER 30th (NOT THE 31st). WHEN FILING, BLM REQUIRES A \$5.00 NONREFUNDABLE SERVICE CHARGE FOR EACH MINING CLAIM, MILL SITE OR TUNNEL SITE.

1. State of Arizona, County of YAVAPAI ss:
 2. I, (Name) JOHN R DAY
 3. Reside at (Address) P.O. BOX 56804
 City PHOENIX, County MARICOPA, State AZ, Zip 85079

being duly sworn, deposes and says that he/she is a citizen of the United States, more than eighteen years of age, that all of the facts set forth in this affidavit/notice, subject to the provisions and penalties of 18 USC 1001 pertaining to the filing of false, fictitious, or fraudulent statements with the United States, are true and correct according to the best of my knowledge, information and belief.

4. Owner's Name and Address (if not shown above) CHECK HERE IF THIS IS A CHANGE OF ADDRESS
ROADRUNNER PROSPECTORS CLUB INC.
3935 N 31 ST AVE
PHOENIX, AZ 85017

5. NOTE, THIS ITEM SHOULD ONLY BE FILLED IN IF THIS IS A NOTICE OF INTENTION TO HOLD. NOTICES OF INTENTION TO HOLD ARE FOR MILL SITES AND TUNNEL SITES OR FOR MINING CLAIMS WHEN ASSESSMENT WORK HAS NOT BEEN DONE, REGARDLESS OF WHETHER THE ANNUAL ASSESSMENT HAS BEEN SUSPENDED, DEFERRED, OR NOT YET ACCRUED. THE FILING OF A NOTICE OF INTENTION TO HOLD SHALL NOT RELIEVE THE OWNER OF COMPLYING WITH FEDERAL AND STATE LAWS PERTAINING TO THE PERFORMANCE OF ANNUAL ASSESSMENT WORK.

I intend to hold the claim(s)/site(s) listed on the reverse side of this document for the calendar year 19_____.

6. That I am personally acquainted with the mining claim(s). The work and improvements were made by and at the expense of the owner(s) of said claim(s). Said contiguous group of claims listed on the reverse side of this document are situated in the WOLF CREEK Mining District, YAVAPAI County, Arizona, the location of which is recorded in the office of the County Recorder of said County in: Book(s) 961, 2208
 Page(s) 673-676 524-527
 Notice of location is posted in Section(s) 31, 6
 Township(s) 11.2 N, 11 N, Range(s) 1 E, GSR Meridian

7. That between the dates starting at 12 o'clock noon on September 1, 19 90 and ending at 12 o'clock noon on September 1, 19 91 at least \$ 1000.00 dollars worth of work and improvements were done and performed upon said claim(s) or upon one or more of a contiguous group of claims for the benefit of all, or wholly or partly outside of a contiguous group of claims for the benefit of all, not including the location work.

8. That the following persons were employed to perform the work and improvements described herein: DOY CRANCE, TOM NELDA WALKER, JOHN BROCK, RUDY SIKLER, GENE MROTEC

9. That the work and improvements performed were: PROCESSED 30 YARDS OF PLACER GRAVEL PER CLAIM

10. Dated 9-12-91, Signature John R. Day
 SUBSCRIBED AND SWORN TO before me, a Notary Public, this 12th day of Sept 19 91
 by Kevin Hicks MY COMMISSION EXPIRES 12-15-92 Notary Public

This form is for the purpose of complying with the laws of the United States and the State of Arizona pertaining to assessment work and/or a notice of intention to hold. 30 USC 28, 43 CFR 3833.2, ARS 27-208. Subject to Paperwork Reduction Act and Privacy Act statements available from the AZ State Office. The form is not copyrighted. It may be reproduced without restriction.

OFFICIAL SEAL
 Notary Public - State of Arizona
 MARICOPA COUNTY
 My Comm Expires Dec. 15, 1992

RECEIVED
 B.L.M. AZ STATE OFFICE
 DEC 10 11 56 AM '91
 PHOENIX, ARIZONA

NAME (FOR CLAIM / SITE GROUPS)

SERIAL NUMBERS:

_____ A MC _____ Through A MC _____
 _____ A MC _____ Through A MC _____
 _____ A MC _____ Through A MC _____

OR LISTED INDIVIDUALLY AS FOLLOWS:

CLAIM/SITE NAME	SERIAL NUMBER	CLAIM/SITE NAME	SERIAL NUMBER
1. WOLF #1	✓ A MC 89420 ✓		31. A MC
2. WOLF #2	✓ A MC 89421		32. A MC
3. WOLF #3	} A MC 89422		33. A MC
4. WOLF #4		A MC 89423	34. A MC
5. WOLF #5	} A MC 300332		35. A MC
6. WOLF #6		A MC 300333	36. A MC
7.	A MC		37. A MC
8.	A MC		38. A MC
9.	A MC		39. A MC
10.	A MC		40. A MC
11.	A MC		41. A MC
12.	A MC		42. A MC
13.	A MC		43. A MC
14.	A MC		44. A MC
15.	A MC		45. A MC
16.	A MC		46. A MC
17.	A MC		47. A MC
18.	A MC		48. A MC
19.	A MC		49. A MC
20.	A MC		50. A MC
21.	A MC		51. A MC
22.	A MC		52. A MC
23.	A MC		53. A MC
24.	A MC		54. A MC
25.	A MC		55. A MC
26.	A MC		56. A MC
27.	A MC		57. A MC
28.	A MC		58. A MC
29.	A MC		59. A MC
30.	A MC		60. A MC

FILE WITH:

Bureau of Land Management, 3707 North 7th Street, P.O. Box 16563, Phoenix, Arizona 85011

A MC800K 2420 PAGE 46

**AFFIDAVIT OF
PERFORMANCE OF
ANNUAL ASSESSMENT WORK**

(Page 1 of 2)

003



MN-2 © LawForms 3-80

Effective Date <p align="center">August 31, 1990</p>	County and State <p align="center">Yavapai County, Arizona</p>
AFFIANT (Name, Address, and Zip Code) Neal S. White HC 74 Box 4022 Mayer, Az. 86333 <p align="right" style="font-size: 1.2em;">299443 <u>89416</u></p> <p align="right" style="font-size: 1.2em;"><i>ljs</i></p>	OWNERS OF MINING CLAIM (Names, Addresses, and Zip Codes) GONDAY DEVELOPMENT RICHMAR CORP. Richard Goday 18601 LBJ Freeway Southwest /530 Mesquite, Texas 75087
Mining Claim (Name, Number, and Mining District) <p align="center">(SEE ATTACHED EXHIBIT "A")</p>	Period of Time Covered by this Affidavit (give dates) <p align="center">From Sept. 1, 1989 thru August 31, 1990</p>
Recording and Filing Information The Location Notice of this Mining Claim is recorded at Docket _____, Page _____, Mining District, in the Office of the County Recorder of _____ County, Arizona. <p align="center">(SEE ATTACHED EXHIBIT "A")</p> The Location Notice is also filed under filing serial number _____ with the proper BLM office Located in _____ in the State of _____.	

PURSUANT TO ARS §27-208 and 43-CFR 3833.2 Affiant States:

1. Affiant is a citizen of the United States, is over 18 years of age, resides at the above address and is personally acquainted with the above described mining claim.
2. During the period of time stated above, at least \$ 1200.00 worth of work and improvements were done and performed upon Mining Claim not including the location work of the claim.
3. The work and improvements were made by and at the expense of the above named Owner of Mining Claim for the purposes of complying with the laws of the United States pertaining to assessment or annual work.
4. The following persons were employed by Owner of Mining Claim and labored upon Mining Claim and did the work and improvements:

Having performed the assessment work on the various owned mining claims the undersigned knows and attests that the facts stated are true.

Neal S. White

 Neal S. White

RECEIVED
 BLM, AZ STATE OFFICE
 DEC 21 9 49 AM '90
 PHOENIX, ARIZONA

5. The following work was performed on Mining Claim:

(SEE ATTACHED EXHIBIT "A")

 Signatures of Affiant

STATE OF <u>Arizona</u> COUNTY OF: <u>Yavapai</u>	Verification. On this date, before me, a Notary Public, personally appeared: <p align="center" style="font-size: 1.2em;"><u>NEAL S. WHITE</u></p> who, being duly sworn upon oath, stated that he had read this document and knows of his own knowledge that the facts stated within are true and correct, except for those matters based on information which he believes to be true.	Signature of Notary Public: <p align="center" style="font-size: 1.2em;"><i>Louis Trachtenberg</i></p> Notary Expiration Date: <p align="center"><u>My Commission Expires July 14, 1994</u></p>
--	---	--

INSTRUCTIONS: Record in Office of County Recorder for County where claim is located before December 31 and file with BLM office before December 30 each year.

Instrument was recorded or filed at the request of: _____

Recording official is directed to return this instrument or a copy thereof to the above person.

CERTIFICATE OF RECORDATION OR FILING	
I certify that this instrument was filed or recorded on the date, at the time, in the docket, beginning with the page number, and with the fee number and file number stamped in the top space of this instrument. If the instrument is of multiple pages, the docket and page set forth represent the first page of that instrument and that instrument extends through Docket _____ Page _____.	
Official Certifying Recordation	Deputy

Performance of Annual Assessment work
 from September 1, 1989 Thru August 31, 1990
 on Various owned Mining Claims.

Work Performed by:
 Neal S. White
 HC 74 Box 4022 Mayer, Ariz. 86333

Page 2 of 2
003

EXHIBIT "A"

OWNERS	AMC NUMBER	CLAIM NAME	TN	RANGE	SEC	YAVAPAI COUNTY book Page		LABOR PERFORMED	COST
GONDAY DEVELOPMENT RICHMAR CORP. Richard Gondag 18601 LBJ Freeway Southwest/530 M...ite, Texas. 75087	89416 ✓	ARCO NO. 1 ✓	11M	1W	1	959	389	Mine, Mill & Recovery	200.00
	89417 ✓	ARCO NO. 2 ✓	11N	1W	1	959	390	Mine, Mill & Recovery	250.00
	89418 ✓	ARCO NO. 3 ✓	11N	1W	1-6	959	391	Mine, Mill & Recovery	150.00
	89419 ✓	ARCO NO. 4 ✓	11N	1W	6	959	392	Mine, Mill & Recovery	200.00
	299443 ✓	ARCO SPREAD NO. 1 ✓	11N	1W	1-12			Mine, Mill & Recovery	200.00
	299444 ✓	ARCO SPREAD NO. 2 ✓	11N	1E	6-7			Mine, Mill & Recovery	200.00
								TOTAL.....	\$1200.00

RECEIVED
 BLM: AZ STATE OFFICE
 Dec 21 9 49 AM '90
 PHOENIX, ARIZONA

Form 1370-41
(March 1984)

UNITED STATES
DEPARTMENT OF THE INTERIOR
BUREAU OF LAND MANAGEMENT

RECEIPT AND ACCOUNTING ADVICE

NO. 1003829

WJ/AZ 12/01/90

OK
270.00

Subject: AFFIDAVITS OF ASSESSMENT WORK (74)

Applicant: Neal S. White
HC Box 74 Box 4022
HENRY F. FRONING
7013 W. 105AC
GLENDALE, AZ 85308
Mayer, AZ 86333

Remitter: NEAL S. WHITE
HC 74 BOX 4022
MAYER, AZ 86333
CASH

Assignor:

LEASE MANAGEMENT DATA NEW UPDATE PAYMENT

ORIGINAL SERIAL NO.	ASG.	TYPE	ST.	CTY.	FUND SYMBOL	ACRES/UNITS	RATE
AMC 236189, ET AL							

AMOUNT	ANV. DATE	EXP. DATE	BILL CYC.	S/C	DISTRICT	NEXT BILL	MISC. DATA	U of M	ACTUAL UNITS

ASSIGNMENT SERIAL NO.	ASG.	TYPE	ST.	CTY.	FUND SYMBOL	ACRES/UNITS	RATE

AMOUNT	ANV. DATE	EXP. DATE	BILL CYC.	S/C	DISTRICT	NEXT BILL	MISC. DATA	U of M	ACTUAL UNITS

APPLY REMITTANCE

ACTION	FUND SYMBOL	CTY.	AMOUNT
FILING FEE			
RENTAL			
UNEARNED			
REFUND			
TOTAL			
AMOUNT DUE			

Remarks:

*ack
wg*

BY:

DATE:

- Lease in Escrow?
- KGS?
- Auto Escalates?
- Auto Renew?

- Of Interest?
- Operating Rights?
- Operator
- Bond Filed?

FOR MMS USE ONLY

BILLEE	FOREST REFUGE
NUMBER	
OCS SECTION	
CODE	

ACCOUNTING ADVICE COPY

**AFFIDAVIT OF
PERFORMANCE OF
ANNUAL ASSESSMENT WORK**

003

MN-2 © LawForms 3-80



Effective Date August 31, 1990	County and State Yavapai County, Arizona
AFFIANT (Name, Address, and Zip Code) Neal S. White HC 74 Box 4022 Mayer, Az. 86333 299443 89416 LTD	OWNERS OF MINING CLAIM (Names, Addresses, and Zip Codes) GONDAY DEVELOPMENT RICHMAR CORP. Richard Goday 18601 LBJ Freeway Southwest /530 Mesquite, Texas 75087
Mining Claim (Name, Number, and Mining District) (SEE ATTACHED EXHIBIT "A")	Period of Time Covered by this Affidavit (give dates) From Sept. 1, 1989 thru August 31, 1990
Recording and Filing Information The Location Notice of this Mining Claim is recorded at Docket _____, Page _____, Mining District, in the Office of the County Recorder of _____ County, Arizona. (SEE ATTACHED EXHIBIT "A") The Location Notice is also filed under filing serial number _____ with the proper BLM office Located in _____ in the State of _____	

PURSUANT TO ARS §27-208 and 43-CFR 3833.2 Affiant States:

1. Affiant is a citizen of the United States, is over 18 years of age, resides at the above address and is personally acquainted with the above described mining claim.
2. During the period of time stated above, at least \$ 1200.00 worth of work and improvements were done and performed upon Mining Claim not including the location work of the claim.
3. The work and improvements were made by and at the expense of the above named Owner of Mining Claim for the purposes of complying with the laws of the United States pertaining to assessment or annual work.
4. The following persons were employed by Owner of Mining Claim and labored upon Mining Claim and did the work and improvements:

Having performed the assessment work on the various owned mining claims the undersigned knows and attests that the facts stated are true.

Neal S. White
Neal S. White

RECEIVED
BLM. AZ STATE OFFICE
DEC 21 9 49 AM '90
PHOENIX, ARIZONA

5. The following work was performed on Mining Claim:

(SEE ATTACHED EXHIBIT "A")

Signatures of Affiant

STATE OF <u>Arizona</u> COUNTY OF: <u>Yavapai</u>	Verification. On this date, before me, a Notary Public, personally appeared: <u>NEAL S. WHITE</u> who, being duly sworn upon oath, stated that he had read this document and knows of his own knowledge that the facts stated within are true and correct, except for those matters based on information which he believes to be true.	Signature of Notary Public: <i>Doris Trachtenberg</i> Notary Expiration Date: <u>My Commission Expires July 14, 1994</u>
Date of Verification <u>12/21/90</u>		

INSTRUCTIONS: Record in Office of County Recorder for County where claim is located before December 31 and file with BLM office before December 30 each year.

Instrument was recorded or filed at the request of:

CERTIFICATE OF RECORDATION OR FILING

I certify that this instrument was filed or recorded on the date, at the time, in the docket, beginning with the page number, and with the fee number and file number stamped in the top space of this instrument. If the instrument is of multiple pages, the docket and page set forth represent the first page of that instrument and that instrument extends through Docket _____ Page _____

Recording official is directed to return this instrument or a copy thereof to the above person.

Official Certifying Recordation	Deputy
---------------------------------	--------

Performance of Annual Assessment work
 from September 1, 1989 Thru August 31, 1990
 on Various owned Mining Claims.

Work Performed by:
 Neal S. White
 HC 74 Box 4022 Mayer, Ariz. 86333

Page 2 of 2

003

EXHIBIT "A"

OWNERS	AMC NUMBER	CLAIM NAME	TN	RANGE	SEC	YAVAPAI COUNTY book Page		LABOR PERFORMED	COST
GONDAY DEVELOPMENT RICHMAR CORP. Richard Gondag 18601 LBJ Freeway Southwest/530 Mesquite, Texas 75087	89416 ✓	ARCO NO. 1 ✓	11N	1W	1	959	389	Mine, Mill & Recovery	200.00
	89417 ✓	ARCO NO. 2 ✓	11N	1W	1	959	390	Mine, Mill & Recovery	250.00
	89418 ✓	ARCO NO. 3 ✓	11N	1W	1-6	959	391	Mine, Mill & Recovery	150.00
	89419 ✓	ARCO NO. 4 ✓	11N	1W	6	959	392	Mine, Mill & Recovery	200.00
	299443 ✓	ARCO SPREAD NO. 1 ✓	11N	1W	1-12			Mine, Mill & Recovery	200.00
299444 ✓	ARCO SPREAD NO. 2 ✓	11N	1E	6-7			Mine, Mill & Recovery	200.00	
TOTAL.....								\$1200.00	

RECEIVED
 B.L.M. AZ STATE OFFICE
 Dec 21 9 49 AM '90
 PHOENIX, ARIZONA

UNITED STATES
DEPARTMENT OF THE INTERIOR
BUREAU OF LAND MANAGEMENT

RECEIPT AND ACCOUNTING ADVICE

NO. 1663829

WJ/AZ 12/21/90
1 5 12
OK
370.00

Subject: AFFIDAVITS OF ASSESSMENT WORK (74)

Applicant: Neal S. White
HC Box 74 Box 4022

HENRY F. FROHNING
7013 W. JASAC
GLENDALE, AZ 85308

Mayer, AZ 86333

Remitter: NEAL S. WHITE
HC 74 BOX 4022
MAYER, AZ 86333
CASH

Assignor:

LEASE MANAGEMENT DATA									
<input type="checkbox"/> NEW <input type="checkbox"/> UPDATE <input type="checkbox"/> PAYMENT									
ORIGINAL SERIAL NO.	ASG.	TYPE	ST.	CTY.	FUND SYMBOL			ACRES/UNITS	RATE
AMC 236189, ET AL									
AMOUNT	ANV. DATE	EXP. DATE	BILL CYC.	S/C	DISTRICT	NEXT BILL	MISC. DATA	U of M	ACTUAL UNITS
ASSIGNMENT SERIAL NO.	ASG.	TYPE	ST.	CTY.	FUND SYMBOL			ACRES/UNITS	RATE
AMOUNT	ANV. DATE	EXP. DATE	BILL CYC.	S/C	DISTRICT	NEXT BILL	MISC. DATA	U of M	ACTUAL UNITS

APPLY REMITTANCE			
ACTION	FUND SYMBOL	CTY.	AMOUNT
FILING FEE			
RENTAL			
UNEARNED			
REFUND			
TOTAL			
AMOUNT DUE			

Remarks:

ack wj

BY: _____ DATE: _____

Lease in Escrow?
 KGS?
 Auto Escalates?
 Auto Renew?

Of Interest?
 Operating Rights?
 Operator
 Bond Filed?

FOR MMS USE ONLY

BILLEE	FOREST REFUGE
NUMBER	
OCS SECTION	
CODE	



INSTRUMENT NO. 0048428
 OFFICIAL RECORDS OF
 YAVAPAI COUNTY
 PATSY BENNEY
 REQUEST OF

T. M. JOHNSON
 DATE: 12/17/90 TIME: 14:00
 FEE: 5.00 SC: 4.00 PT: 1.00
 BOOK 2315 PAGE 146 PAGES: 002

RECEIVED
 B.L.M. AZ STATE OFFICE

DEC 26 1990

AZ 3850-1 (August 1989)
 OMB No. 3004-0114
 Expires May 31, 1991

RUSH

7:45 A.M.
 PHOENIX, ARIZONA

281321
 308251

8222
 89414
 280730 SG
 4

United States Department of the Interior Bureau of Land Management
**AFFIDAVIT OF PERFORMANCE OF ANNUAL WORK
 AND/OR NOTICE OF INTENTION TO HOLD**
 (ALL CLAIMS LISTED ON A SINGLE AFFIDAVIT MUST BE CONTIGUOUS)

Evidence of Annual Assessment Work or a Notice of Intention to Hold must be filed each calendar year following the calendar year in which the claim/site was located.

FE	15
MP	15
SC	15
PT	15
ST	15
TL	15
15	15

FOR AN AFFIDAVIT OF LABOR, FILL IN ALL ITEMS EXCEPT ITEM 5. FOR A NOTICE OF INTENTION TO HOLD, FILL IN ONLY ITEMS 1 THROUGH 5 AND ITEM 10. NOTICES OF INTENTION TO HOLD FOR MILL SITES OR TUNNEL SITES DO NOT NEED TO BE COUNTY RECORDED OR NOTARIZED. FOR MINING CLAIMS THE FORM FILED WITH BLM MUST BE IDENTICAL TO THE ONE THAT WAS OR WILL BE FILED WITH THE COUNTY. FILE ON OR BEFORE DECEMBER 30th (NOT THE 31st). WHEN FILING, BLM REQUIRES A \$5.00 NONREFUNDABLE SERVICE CHARGE FOR EACH MINING CLAIM, MILL SITE OR TUNNEL SITE.

1. State of Arizona, County of Yavapai ss:
2. I, (Name) T. M. JOHNSON
3. Reside at (Address) Box 164
 City Meyer, County Yavapai, State AZ, Zip 86333

being duly sworn, deposes and says that he/she is a citizen of the United States, more than eighteen years of age, that all of the facts set forth in this affidavit/notice, subject to the provisions and penalties of 18 USC 1001 pertaining to the filing of false, fictitious, or fraudulent statements with the United States, are true and correct according to the best of my knowledge, information and belief.

4. Owner's Name and Address (if not shown above) CHECK HERE IF THIS IS A CHANGE OF ADDRESS

5. NOTE, THIS ITEM SHOULD ONLY BE FILLED IN IF THIS IS A NOTICE OF INTENTION TO HOLD. NOTICES OF INTENTION TO HOLD ARE FOR MILL SITES AND TUNNEL SITES OR FOR MINING CLAIMS WHEN ASSESSMENT WORK HAS NOT BEEN DONE, REGARDLESS OF WHETHER THE ANNUAL ASSESSMENT HAS BEEN SUSPENDED, DEFERRED, OR NOT YET ACCRUED. THE FILING OF A NOTICE OF INTENTION TO HOLD SHALL NOT RELIEVE THE OWNER OF COMPLYING WITH FEDERAL AND STATE LAWS PERTAINING TO THE PERFORMANCE OF ANNUAL ASSESSMENT WORK.

I intend to hold the claim(s)/site(s) listed on the reverse side of this document for the calendar year 1990.

6. That I am personally acquainted with the mining claim(s). The work and improvements were made by and at the expense of the owner(s) of said claim(s). Said contiguous group of claims listed on the reverse side of this document are situated in the TURKEY CREEK Mining District, Yavapai County, Arizona, the location of which is recorded in the office of the County Recorder of said County in: Book(s) 1250, 1244, 2015, 2017, 2292 Resp. Page(s) 276, 413, 295, 343, 952, 954, 766 Resp. Notice of location is posted in Section(s) 28 and 33 Township(s) 12N, Range(s) 1-W, GSR Meridian


7. That between the dates starting at 12 o'clock noon on September 1, 1989 and ending at 12 o'clock noon on September 1, 1990 at least \$ 100 dollars worth of work and improvements were done and performed upon said claim(s) or upon one or more of a contiguous group of claims for the benefit of all, or wholly or partly outside of a contiguous group of claims for the benefit of all, not including the location work.

8. That the following persons were employed to perform the work and improvements described herein: CHESTER POWELIN, GARY HEADGTON, TOM RIEGLE and above owners.


9. That the work and improvements performed were: SLICING, DREDGING, ROAD REPAIR, UPKEEP MAINTENANCE.

10. Dated 12/17/90, Signature T. M. Johnson
 SUBSCRIBED AND SWORN TO before me, a Notary Public, this 17th day of December 1990
 by T. M. JOHNSON MY COMMISSION EXPIRES _____ Notary Public Joseph Wilkerson

This form is for the purpose of complying with the laws of the United States and the State of Arizona pertaining to assessment work and/or a notice of intention to hold. 30 USC 28, 43 CFR 3833.2, ARS 27-208. Subject to the provisions and penalties of 18 USC 1001. Available at the BLM AZ State Office. The form is not copyrighted. It may be reproduced without restriction.



BOOK 2315 PAGE 146



NAME (FOR CLAIM/SITE GROUPS) SERIAL NUMBERS:
 _____ A MC _____ Through A MC _____
 _____ A MC _____ Through A MC _____
 _____ A MC _____ Through A MC _____

OR LISTED INDIVIDUALLY AS FOLLOWS:

CLAIM/SITE NAME	SERIAL NUMBER	CLAIM/SITE NAME	SERIAL NUMBER
1. Camp #1	A MC 82213		A MC
2. Camp #2	A MC 89414		A MC
3. Camp #1	A MC 280730		A MC
4. Camp #2	A MC 280731		A MC
5. Camp #3	A MC 281321		A MC
6. Camp #4	A MC 281322		A MC
7. Lucky # Two	A MC 308251		A MC
8.	A MC		A MC
9.	A MC		A MC
10.	A MC		A MC
11.	A MC		A MC
12.	A MC		A MC
13.	A MC		A MC
14.	A MC		A MC
15.	A MC		A MC
16.	A MC		A MC
17.	A MC		A MC
18.	A MC		A MC
19.	A MC		A MC
20.	A MC		A MC
21.	A MC		A MC
22.	A MC		A MC
23.	A MC		A MC
24.	A MC		A MC
25.	A MC		A MC
26.	A MC		A MC
27.	A MC		A MC
28.	A MC		A MC
29.	A MC		A MC
30.	A MC		A MC

FILE WITH: Bureau of Land Management, 3707 North 7th Street, P.O. Box 16563, Phoenix, Arizona 85011

0024

BOOK 2315 PAGE 147

STATE OF ARIZONA
 DEPARTMENT OF LAND MANAGEMENT

Form 1370-41
(March 1984)

UNITED STATES
DEPARTMENT OF THE INTERIOR
BUREAU OF LAND MANAGEMENT

RECEIPT AND ACCOUNTING ADVICE

NO. 1064232

Subject:

AFFIDAVITS OF ASSESSMENT WORK (7)

SM/AZ

12/31/90

Applicant:

2 18 12

35.00

T. M. JOHNSON
BOX 164
MAYER, AZ 86333

Remitter: SAME - CK #1857
632-7534

ok up

Assignor:

LEASE MANAGEMENT DATA NEW UPDATE PAYMENT

ORIGINAL SERIAL NO.	ASG.	TYPE	ST.	CTY.	FUND SYMBOL			ACRES/UNITS	RATE
AMC 82213. ET AL									
AMOUNT	ANV. DATE	EXP. DATE	BILL CYC.	S/C	DISTRICT	NEXT BILL	MISC. DATA	U of M	ACTUAL UNITS
ASSIGNMENT SERIAL NO.	ASG.	TYPE	ST.	CTY.	FUND SYMBOL			ACRES/UNITS	RATE
AMOUNT	ANV. DATE	EXP. DATE	BILL CYC.	S/C	DISTRICT	NEXT BILL	MISC. DATA	U of M	ACTUAL UNITS

APPLY REMITTANCE

ACTION	FUND SYMBOL	CTY.	AMOUNT
FILING FEE			
RENTAL			
UNEARNED			
REFUND			
TOTAL			
AMOUNT DUE			

Remarks:

*ack
w/8*

BY:

DATE:

- Lease in Escrow?
- KGS?
- Auto Escalates?
- Auto Renew?

- Of Interest?
- Operating Rights?
- Operator
- Bond Filed?

FOR MMS USE ONLY

BILLEE		FOREST REFUGE
NUMBER		
OCS SECTION		
CODE		

ACCOUNTING ADVICE COPY

File

~~file 82213~~
~~file 89414~~
~~file 280730~~
~~file 281321~~

AR
TR

Bureau of Land Management
3707 N 7th St
Phoenix AZ, 85014

31 Aug 90

RECEIVED
B.L.M. AZ STATE OFFICE

SEP 04 1990

7:45 A.M.
PHOENIX, ARIZONA

Dear Sir,

I sent in last year for any new regulations or laws on mining.

Received such and these new forms for annual labor etc

I called the BLM about filling out etc, and to list the claims on the reverse of these new forms. I can't seem to find assessment or proof of labor in the Fish.

I wonder if you could help me out in this if I erred or what?

Sincerely

T. M. Johnson

Box 164

Meyer AZ. 86333

ph. 632 7534



INSTRUMENT # 8945647
 OFFICIAL RECORDS OF
 YAVAPAI COUNTY
 PATSY C. JENNEY
 REQUEST OF:

T M JOHNSON
 DATE: 12/08/89 TIME: 10:50
 FEE: 5.00 SC: 4.00 PT:
 BOOK 2206 PAGE 504 PAGES: 002

W/C

RECEIVED
 B.L.M. AZ STATE OFFICE

SEP 04 1990

AZ-3850-1 (August 1988)
 OMB No. 1004-0114
 Expires: May 31, 1991

INDEXED &
 MICROFILMED 7:45 A.M.
 PHOENIX, ARIZONA

\$5	1	P	4	Co	5
Bk		Map			

United States Department of the Interior Bureau of Land Management
**AFFIDAVIT OF PERFORMANCE OF ANNUAL WORK
 AND/OR NOTICE OF INTENTION TO HOLD**
 (ALL CLAIMS LISTED ON A SINGLE AFFIDAVIT MUST BE CONTIGUOUS)

Evidence of Annual Assessment Work or a Notice of Intention to Hold must be filed each calendar year following the calendar year in which the claim/site was located.

FOR AN AFFIDAVIT OF LABOR, FILL IN ALL ITEMS EXCEPT ITEM 5. FOR A NOTICE OF INTENTION TO HOLD, FILL IN ONLY ITEMS THROUGH 5 AND ITEM 10. NOTICES OF INTENTION TO HOLD FOR MILL SITES OR TUNNEL SITES DO NOT NEED TO BE COUNTED, RECORDED OR NOTARIZED. FOR MINING CLAIMS THE FORM FILED WITH BLM MUST BE IDENTICAL TO THE ONE THAT WAS OR WILL BE FILED WITH THE COUNTY. FILE ON OR BEFORE DECEMBER 30th (NOT THE 31st). WHEN FILING, BLM REQUIRES A \$5.00 NONREFUNDABLE SERVICE CHARGE FOR EACH MINING CLAIM, MILL SITE OR TUNNEL SITE.

1. State of Arizona, County of Yavapai ss:
2. I, (Name) T. M. Johnson
3. Reside at (Address) Box 164
 City Mayer, County Yavapai, State AZ, Zip 86333

being duly sworn, deposes and says that he/she is a citizen of the United States, more than eighteen years of age, that all of the facts set forth in this affidavit/notice, subject to the provisions and penalties of 18 USC 1001 pertaining to the filing of false, fictitious, or fraudulent statements with the United States, are true and correct according to the best of my knowledge, information and belief.

4. Owner's Name and Address (if not shown above) CHECK HERE IF THIS IS A CHANGE OF ADDRESS

5. NOTE, THIS ITEM SHOULD ONLY BE FILLED IN IF THIS IS A NOTICE OF INTENTION TO HOLD. NOTICES OF INTENTION TO HOLD ARE FOR MILL SITES AND TUNNEL SITES OR FOR MINING CLAIMS WHEN ASSESSMENT WORK HAS NOT BEEN DONE, REGARDLESS OF WHETHER THE ANNUAL ASSESSMENT HAS BEEN SUSPENDED, DEFERRED, OR NOT YET ACCRUED. THE FILING OF A NOTICE OF INTENTION TO HOLD SHALL NOT RELIEVE THE OWNER OF COMPLYING WITH FEDERAL AND STATE LAWS PERTAINING TO THE PERFORMANCE OF ANNUAL ASSESSMENT WORK.

I intend to hold the claim(s)/site(s) listed on the reverse side of this document for the calendar year 19

6. That I am personally acquainted with the mining claim(s). The work and improvements were made by and at the expense of the owner(s) of said claim(s). Said contiguous group of claims listed on the reverse side of this document are situated in the TURKEY CREEK Mining District, Yavapai County, Arizona, the location of which is recorded in the office of the County Recorder of said County in: Book(s) 1250, 1244, 2015, 2017,
Page(s) 276, 413, 295, 343, 952, 954,
 Notice of location is posted in Section(s) 28 and 33
 Township(s) 12-N, Range(s) 1-W, GSR Meridian

7. That between the dates starting at 12 o'clock noon on September 1, 1988 and ending at 12 o'clock noon on September 1, 1989 at least \$ 100 dollars worth of work and improvements were done and performed upon said claim(s) or upon one or more of a contiguous group of claims for the benefit of all, or wholly or partly outside of a contiguous group of claims for the benefit of all, not including the location work.

8. That the following persons were employed to perform the work and improvements described herein: Kim Johnson, Richard Weaver, Chris Mathers, Chester Pampalin and above owner

9. That the work and improvements performed were: SLUICING, DREDGING, ROAD REPAIR

REAL

10. Dated Dec 4 1989, Signature T. M. Johnson
 SUBSCRIBED AND SWORN TO before me, a Notary Public, this 4th day of Dec, 1989
 by Tom Johnson MY COMMISSION EXPIRES July 31, 92 Notary Public Michael H. ...

This form is for the purpose of complying with the laws of the United States and the State of Arizona pertaining to assessment work and/or a notice of intention to hold. 30 USC 28, 43 CFR 3833.2, ARS 27-208. Subject to Paperwork Reduction Act and Privacy Act statements available at the BLM AZ State Office. The form is not copyrighted. It may be reproduced without restriction.

BOOK 2206 PAGE 504

RECEIVED
 B.L.M. AZ STATE OFFICE
 DEC 14 1989
 7:45 A.M.
 PHOENIX, ARIZONA

over

JAME (FOR CLAIM / SITE GROUPS)

SERIAL NUMBERS:

REV A MC _____ Through A MC _____
 _____ A MC _____ Through A MC _____
 _____ A MC _____ Through A MC _____

JR LISTED INDIVIDUALLY AS FOLLOWS:

CLAIM/SITE NAME	SERIAL NUMBER	CLAIM/SITE NAME	SERIAL NUMBER
1. Bean Bag # 1	A MC 82213	31.	A MC
2. Bean Bag # 2	A MC 89414	32.	A MC
3. Camp # 1	A MC 280730	33.	A MC
4. Camp # 2	A MC 280731	34.	A MC
5. Camp # 3	A MC 281321	35.	A MC
6. Camp # 4	A MC 281322	36.	A MC
7.	A MC	37.	A MC
8.	A MC	38.	A MC
9.	A MC	39.	A MC
10.	A MC	40.	A MC
11.	A MC	41.	A MC
12.	A MC	42.	A MC
13.	A MC	43.	A MC
14.	A MC	44.	A MC
15.	A MC	45.	A MC
16.	A MC	46.	A MC
17.	A MC	47.	A MC
18.	A MC	48.	A MC
19.	A MC	49.	A MC
20.	A MC	50.	A MC
21.	A MC	51.	A MC
22.	A MC	52.	A MC
23.	A MC	53.	A MC
24.	A MC	54.	A MC
25.	A MC	55.	A MC
26.	A MC	56.	A MC
27.	A MC	57.	A MC
28.	A MC	58.	A MC
29.	A MC	59.	A MC
30.	A MC	60.	A MC

FILE WITH: Bureau of Land Management, 3707 North 7th Street, P.O. Box 16563, Phoenix, Arizona 85011

894202

AFFIDAVIT OF PERFORMANCE OF ANNUAL ASSESSMENT WORK

Effective Date 12-4-89	County and State YAVAPAI, ARIZ.
AFFIANT (Name, Address and Zip Code) T.M. JOHNSON Box 164 MAYER, AZ 86333	OWNERS OF MINING CLAIM(S) (Names, Addresses, and Zip Codes) T.M. JOHNSON / DALE WAGONER BOX 164 MAYER, AZ. 86333
For a description of the Mining Claim(s) located in the <u>WOLF</u> Mining District in Section <u>31</u> , Township <u>11 1/2</u> <u>WORTH</u> Range <u>1</u> <u>EAST</u> of G & SRB & M, <u>YAVAPAI</u> County, Arizona. SEE EXHIBIT "A"	Period of Time Covered by this Affidavit (give dates) 9-1-88 THRU 8-31-89

PURSUANT TO ARS § 27-208 and 43-CFR 3833.2 Affiant States:


- Affiant is a citizen of the United States, is over 18 years of age, resides at the above address and is personally acquainted with the above described mining claim(s).
- During the period of time stated above, at least \$ 800 worth of work and improvements were done and performed upon Mining Claim(s) not including the location of the claim(s).
- The work and improvements were made by and at the expense of the above named Owner of Mining Claim(s) for the purposes of complying with the laws of the United States pertaining to assessment or annual work.
- The following persons were employed by T.M. JOHNSON / DALE WAGONER, being the Owner of Mining Claim(s) and labored upon Mining Claim(s) and did the work and improvements:

Richard weaver, Chris MATHERN, Chester-Pomplin - Tim Johnson

5. The following work was performed on Mining Claim(s):

- ① REPAIR ROADS TO ALLOW ACCESS TO CLAIMS
- ② PROGRESS TO 20 YARDS PLACER GRAVEL ON EACH CLAIM

RECEIVED
B.L.M. AZ STATE OFFICE
CASH CHECK NO. _____
REC'D BY _____
DEC 19 10 23 AM '89
CLAIMS/SITE
THIS IS YOUR RECEIPT
AND ACKNOWLEDGMENT
PAGE _____ OF _____



Signatures of Affiant

T.M. Johnson

Signature of Notary Public:

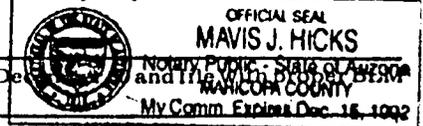
Mavis J. Hicks

Date of Verification

12-5-89

who, being duly sworn upon oath, stated that he had read this document and knows of his own knowledge that the facts stated within are true and correct, except for those matters based on information which he believes to be true.

Notary Expiration Date:



INSTRUCTIONS: Record in Office of County Recorder for County where claim is located before Dec. 30 each year.

This instrument was recorded or filed at the request of:

**ROADRUNNER PROSPECTORS CLUB, INC
3935 N. 31 Ave,
PHX, AZ 85017**

CERTIFICATE OF RECORDATION OR FILING

I certify that this instrument was filed or recorded on the date, at the time, in the docket, beginning with the page number, and with the fee number and file number stamped in the top space of this instrument. If the instrument is of multiple pages, the docket and page set forth represent the first page of that instrument and that instrument extends through Docket _____ Page _____.

EXHIBIT A

Location Notice
Recorded in
Book of Official
Records or
Docket

NAME	BLM SERIAL NO.	Docket	Page
WOLF #1	89420	961	673
WOLF #2	89421	961	674
WOLF #3	89422	961	675
WOLF #4	89423	961	676

RECEIVED
 B.L.M. AZ STATE OFFICE
 CASH _____ CHECK _____ NO. _____
 DEC 19 10 23 AM '89
 CLAIMS/SITE _____
 THIS IS YOUR RECEIPT
 AND ACKNO. LEDGMENT
 PAGE _____ OF _____

UNITED STATES
DEPARTMENT OF THE INTERIOR
BUREAU OF LAND MANAGEMENT

RECEIPT AND ACCOUNTING ADVICE

No. 1673505

AFFIDAVITS OF LABOR (4)
QUIT CLAIMS (4) ← *OK 20⁰⁰*
MINING CLAIMS (2)

SGM/AZ 10-23-89 1 24 12 6000

Subject:
Applicant: RICHARD GONDAY
18601 LBJ FREEWAY SOUTHWEST/530
MESQUITE, TX 75087

Remitter: NEAL WHITE -- CASH

Assignor:

LEASE MANAGEMENT DATA										<input type="checkbox"/> NEW	<input type="checkbox"/> UPDATE	<input type="checkbox"/> PAYMENT
ORIGINAL SERIAL NO.		ASG.	TYPE	ST.	CTY.	FUND SYMBOL			ACRES/UNITS	RATE		
AMC 89416-89419 NO. 1-2		ARCO	NO.	1-4		AMC 89416-89419, AMC 299443-299444			ARCO	SPREAD		
AMOUNT	ANV. DATE	EXP. DATE	BILL CYC.	S/C	DISTRICT	NEXT BILL	MISC. DATA	U of M	ACTUAL UNITS			
ASSIGNMENT SERIAL NO.		ASG.	TYPE	ST.	CTY.	FUND SYMBOL			ACRES/UNITS	RATE		
AMOUNT	ANV. DATE	EXP. DATE	BILL CYC.	S/C	DISTRICT	NEXT BILL	MISC. DATA	U of M	ACTUAL UNITS			
APPLY REMITTANCE					Remarks:							
ACTION	FUND SYMBOL	CTY.	AMOUNT									
FILING FEE												
RENTAL												
UNEARNED												
REFUND												
TOTAL												
AMOUNT DUE												
<input type="checkbox"/> Lease in Escrow? <input type="checkbox"/> KGS? <input type="checkbox"/> Auto Escalates? <input type="checkbox"/> Auto Renew?					Of Interest? Operating Rights? Operator Bond Filed?							
					FOR MMS USE ONLY							
					BILLEE NUMBER		FOREST REFUGE					
					OCS SECTION CODE							

UNITED STATES
DEPARTMENT OF THE INTERIOR
BUREAU OF LAND MANAGEMENT

RECEIPT AND ACCOUNTING ADVICE

NO. 1673505

AFFIDAVITS OF LABOR (4) ← ok 20⁰⁰ SGM/AZ 10-23-89 1 24 12 6000
QUIT CLAIMS (4)
MINING CLAIMS (2)

licant: RICHARD GONDAY
18601 LBJ FREEWAY SOUTHWEST/530
MESQUITE, TX 75087

Remitter: NEAL WHITE - CASH

mor:

3E MANAGEMENT DATA NEW UPDATE PAYMENT

ORIGINAL SERIAL NO.	ASG.	TYPE	ST.	CTY.	FUND SYMBOL	ACRES/UNITS	RATE
AMC 89416-89419 NO. 1-2	ARCO NO.	1-4			AMC 89416-89419, AMC 299443-299444	ARCO SPREAD	

AMOUNT	ANV. DATE	EXP. DATE	BILL CYC.	S/C	DISTRICT	NEXT BILL	MISC. DATA	U of M	ACTUAL UNITS

SIGNMENT SERIAL NO.	ASG.	TYPE	ST.	CTY.	FUND SYMBOL	ACRES/UNITS	RATE

AMOUNT	ANV. DATE	EXP. DATE	BILL CYC.	S/C	DISTRICT	NEXT BILL	MISC. DATA	U of M	ACTUAL UNITS

APPLY REMITTANCE			
DESCRIPTION	FUNDSYMBOL	CTY.	AMOUNT
CHARGING FEE			
TOTAL			
EARNED			
FUND			
TOTAL			
AMOUNT DUE			

Remarks:

BY: _____ DATE: _____

Lease in Escrow?
KGS? Of Interest?
Auto Escalates? Operating Rights?
Auto Renew? Operator
Bond Filed?

FOR MMS USE ONLY		
BILLEE	NUMBER	FOREST REFUGE
OCS SECTION		
CODE		

STATE OF ARIZONA, I hereby certify that the within instrument was filed and recorded
County of RECEIVED, 1989, at M.
In Docket No. B.L.M. AZ STATE OFFICE, Page , at the request of
1989 OCT 23 PM 3:03

Fee No.:

89416
[Signature]

When recorded mail to: PHOENIX, ARIZONA

Witness my hand and official seal.

County Recorder

By

Deputy Recorder

Fee: \$

AFFIDAVIT OF PERFORMANCE OF ANNUAL WORK

State of Arizona

County of } ss

1. NEAL WHITE
Name
HC 74 BOX 4022
Address
MAYER ARIZONA 86333
City State Zip

being duly sworn according to law deposes and says that they are a citizen of the United States more than eighteen years of age and that all of the facts set forth in this affidavit are true and correct according to the best of their knowledge, information and belief.

2. That they are personally acquainted with the mining claims named ARCO NO 1
ARCO NO 2
ARCO NO 3
ARCO NO 4
AMC NOS 89416, 89417, 89418, 89419 situate in the Mining District,
YAVAPAI County, Arizona, the location of which is recorded in the office of the County Recorder of that County in Book 8042, Page 959. Notice of location is posted in Section 1, 6, 7, 12, Township 11N, Range 1W, G&SRB&M.

3. That between the dates of SEPT. 1 1988 and AUG 30 1989 at least \$200 EACH (\$800⁰⁰) dollars worth of work and improvements were done and performed upon this claim not including location work.

4. The work and improvements were made by and at the expense of RICHMAN CORP.
RICHARD CONDAY, owners of the mine for the purpose of complying with the laws of the United States pertaining to assessments or annual work.

5. NEAL WHITE HC 74 BOX 4022 MAYER
ARIZONA 86333
were the names of the persons employed by the owner who labored to do the work and improvements.

6. The work and improvements done were MINE, MILL, RECOVER,
& ACCESS THE FOUR MINING CLAIMS MENTIONED

Dated Oct, 23, 1989 Neal White
Signature

Subscribed to and sworn before me, a Notary Public, this 23 day of October, 1989, by Neal White

My Commission Expires Sept. 28, 1992
My Commission expires
Juanita M...
Notary Public



INSTRUMENT # 8840971
 OFFICIAL RECORDS OF
 YAVAPAI COUNTY
 PATSY C. JENNEY
 REQUEST OF:

T.M. JOHNSON
 DATE: 11/04/88 TIME: 11:00
 FEE: 5.00
 BOOK 2094 PAGE 385 PAGES: 001

County of _____ ss. _____ by certify that the within in
 recorded _____
 In Docket No. _____, Page _____

When recorded mail to: _____ Witness my hand at _____

County Recorder _____ Fee: \$ _____
 Deputy Recorder _____

AFFIDAVIT OF PERFORMANCE OF ANNUAL WORK

State of Arizona
 County of _____ ss. _____

89414
 280730
 281321
 W

- The undersigned being duly sworn according to law deposes and says that they are a citizen of the United States, more than eighteen years of age and that all of the facts set forth in this affidavit are true and correct according to the best of their knowledge, information and belief.
- That they are personally acquainted with the following mining claims.

Claim Name	Arizona Mining Claim Number	Claim Type	Location Notice Recorded in Book or Docket No., Page No.	
Bean Bag # 1+2	82213 89414	Placer	1250 1244	271-277 413-414
CAMP # 1+2	280730 289321	Placer	2016 2017	285 343
CAMP # 3+4	281322	Placer	2017 2017	352 954

3. That between the date of APRIL 88 and JULY 88 at least one hundred dollars (\$100⁰⁰) worth of work and improvements were done and performed upon this claim not including location work. each of these claims

4. The work and improvements were made by and at the expense of TIM JOHNSON
 owner of the mine whose address is Box 164 Mayer AZ. 86333

for the purpose of complying with the laws of the United States pertaining to assessment or annual work.

5. The name of the people employed by the owner to do the work and improvements were CORK WHITE - CHUCK & ALLEN DENKINS - CHRIS MATHERN!

6. The work and improvements done were dredging-slucing, high Bank reaching & sampling, Road Repairs, ALL claims claim.

Date 29 Aug 1988
 Signature: T.M. Johnson
 Subscribed to and sworn before me this 29 day of August 1988 by Tom Johnson

SEAL

RECEIVED
 B.L.M. AZ STATE MINE CLAIMS expires _____
 My Commission Expires March 1, 1991
 Notary Public: Laura Korman

NOV 17 1988
 7:45 A.M.

BOOK 2094 PAGE 385

ss. _____ hereby certify that the within ins
recorded _____

In Docket No. _____, Page _____

When recorded mail to: _____ Witness my hand and _____



INSTRUMENT # 8840972
OFFICIAL RECORDS OF
YAVAPAI COUNTY
PATSY C. JENNEY
REQUEST OF:

T.M. JOHNSON
DATE: 11/04/88 TIME: 11:00
FEE: 5.00
BOOK 2094 PAGE 386 PAGES: 001

County Recorder

Fee: \$

By _____

Deputy Recorder

\$ 5.00

Pl 4 / 15 St

Map Pcl

AFFIDAVIT OF PERFORMANCE OF ANNUAL WORK

State of Arizona
County of _____ ss.

89414

- The undersigned being duly sworn according to law deposes and says that they are a citizen of the United States, more than eighteen years of age and that all of the facts set forth in this affidavit are true and correct according to the best of their knowledge, information and belief.
- That they are personally acquainted with the following mining claims.

Claim Name	Arizona Mining Claim Number	Claim Type	Location Notice Recorded in Book or Docket No., Page No.	
ARCO # 1	89416	Placer	959	8042
ARCO # 2	89417	Placer	959	8043
ARCO # 3	89418	Placer	959	8044
ARCO # 4	89419	Placer	959	8045

3. That between the date of June 88 and Aug 9 88 at least Four hundred dollars (\$400.00) worth of work and improvements were done and performed upon this claim not including these claims location work.

4. The work and improvements were made by and at the expense of T.M. JOHNSON owner of the mine whose address is Box 164 MAYER AZ 86333

for the purpose of complying with the laws of the United States pertaining to assessment or annual work.

5. The name of the people employed by the owner to do the work and improvements were CORRY WHITE - Fred Lorette, Chris Matheson, Jim Coffe

6. The work and improvements done were hauled about 20 yards gravel to mill, core drilled ARCO # 3, Road Repairs

Date 29 Aug 88 Signature T.M. Johnson

Subscribed to and sworn before me this 29 day of August 1988 by Tom Johnson

SEAL

Laluna Roman
Notary Public

My comm. expires _____
My Commission Expires March 1, 1991

RECEIVED
B.L.M. AZ STATE OFFICE

BOOK 2094 PAGE 386

NOV 17 1988

WIC

RUSH

STATE OF ARIZONA ss. I hereby certify that the within in: County of _____ recorded _____

In Docket No. _____, Page _____



INSTRUMENT # 8840970
OFFICIAL RECORDS OF
YAVAPAI COUNTY
PATSY C. JENNEY
REQUEST OF:

T.M. JOHNSON
DATE: 11/04/88 TIME: 11:00
FEE: 5.00
BOOK 2094 PAGE 384 PAGES: 001

When recorded mail to:
RECEIVED
B.L.M. AZ STATE OFFICE
NOV 17 1988
7:45 A.M.

Witness my hand ar _____

By _____

County Recorder Fee: \$
Deputy Recorder \$ 5 P 4 Co 5 St

PHOENIX, ARIZONA

AFFIDAVIT OF PERFORMANCE OF ANNUAL WORK

State of Arizona ss. County of _____

- The undersigned being duly sworn according to law deposes and says that they are a citizen of the United States, more than eighteen years of age and that all of the facts set forth in this affidavit are true and correct according to the best of their knowledge, information and belief.
- That they are personally acquainted with the following mining claims.

Claim Name	Arizona Mining Claim Number	Claim Type	Location Notice Recorded in Book or Docket No., Page No.
WOLF # 1			
" # 2	89421	Placer	961 674
" # 3	89422	Placer	961 675
" # 4	89423	Placer	961 676
WOLF # 1	89420	Placer	961 673

- That between the date of MAY 88 and JUNE 88 at least Four hundred dollars (\$400⁰⁰) worth of work and improvements were done and performed upon this claim not including location work.
- The work and improvements were made by and at the expense of T.M. Johnson

owner of the mine whose address is Box 164 Mayer AZ 86333

for the purpose of complying with the laws of the United States pertaining to assessment or annual work.

5. The name of the people employed by the owner to do the work and improvements were Chris Matheson, corky white, Dave Hall

6. The work and improvements done were dredged about 15 yds gravel, core drilled - Road Repair

Date 29 Aug 88 Signature T.M. Johnson

Subscribed to and sworn before me this 29 day of August 1988 by Tom Johnson

My comm. expires _____
My Commission Expires **March 1, 1991**
Notary Public Lillian Komar

BOOK **2094** PAGE **384**

SEAL

mail to

89414
cd

92803
82212
89414
al

STATE OF ARIZONA, I hereby certify
County of _____ ss. recorded _____
In Docket No. _____
When recorded mail to: _____

RUSH
wjc

By _____

INSTRUMENT # 8740651
OFFICIAL RECORDS OF
YAVAPAI COUNTY
PATSY C. JENNEY
REQUEST OF:
T M JOHNSON
DATE: 10/13/87 TIME: 11:05
FEE: 5.00
BOOK 1981 PAGE 359 PAGES: 001

INDEXED & MICROFILMED

County Recorder Fee: \$
\$ 5 1 P 4 Co 5 St
Deputy Recorder Ex Map Pcl

AFFIDAVIT OF PERFORMANCE OF ANNUAL WORK

State of Arizona
County of YAVAPAI ss.

- The undersigned being duly sworn according to law deposes and says that they are a citizen of the United States, more than eighteen years of age and that all of the facts set forth in this affidavit are true and correct according to the best of their knowledge, information and belief.
- That they are personally acquainted with the following mining claims.

Claim Name	Arizona Mining Claim Number	Claim Type	Location Notice Recorded in Book or Docket No., Page No.	
WOLF # 1	89420	Placer	961	673
" # 2	89421	Placer	961	674
" # 3	89422	Placer	961	675
" # 4	89423	Placer	961	676

- That between the date of MAY 87 and JUNE 87 at least Four hundred dollars (\$400.00) worth of work and improvements were done and performed upon this claim not including location work.
- The work and improvements were made by and at the expense of T.M. Johnson

owner of the mine whose address is Box 164 Moyer AZ 86373

for the purpose of complying with the laws of the United States pertaining to assessment or annual work.

- The name of the people employed by the owner to do the work and improvements were Dave Hill & others

- The work and improvements done were Road Repair, dredging & sluicing and Back hoe

Date 1 Sept 87

Subscribed to and sworn before me this 13th day of Oct 1987 by T.M. Johnson

My comm. expires Feb 12 1988

T.M. Johnson
Signature
Raymond E. Bluff
Notary Public

SEAL

BOOK 1981 PAGE 359

RECEIVED
AZ STATE OFFICE
NOV 13 1987
7:15 A.M.
PHOENIX, ARIZONA

STATE OF ARIZONA,

I hereby certify

County of _____

ss.

recorded

In Docket No. _____



INSTRUMENT # 8740652
OFFICIAL RECORDS OF
YAVAPAI COUNTY
PATSY C. JENNEY
REQUEST OF:

Fee No.:

T M JOHNSON

DATE: 10/13/87 TIME: 11:05

FEE: 5.00

BOOK 1981 PAGE 360 PAGES: 001

INDEXED &
MICROFILMED

When recorded, mail to:

RUSH

w/c

County Recorder

\$ 5

Fee

Co

5

St

Bk

Map

Pct

By _____

Deputy Recorder

AFFIDAVIT OF PERFORMANCE OF ANNUAL WORK

State of Arizona

ss.

County of YAVAPAI

- The undersigned being duly sworn according to law deposes and says that they are a citizen of the United States, more than eighteen years of age and that all of the facts set forth in this affidavit are true and correct according to the best of their knowledge, information and belief.
- That they are personally acquainted with the following mining claims.

Claim Name	Arizona Mining Claim Number	Claim Type	Location Notice Recorded in Book or Docket No., Page No.
Bean Bag #2	89414	Placer	1244 - 413, 414
Goodwin #1	97803	Placer	1058 779
TG #1	82212	Placer	1320 394-395

- That between the date of Feb 87 and June 87 at least three hundred dollars on said claims (\$300⁰⁰) worth of work and improvements were done and performed upon this claim not including location work.

- The work and improvements were made by and at the expense of T.M. Johnson

owner of the mine whose address is Box 164 Mayer AZ, 86233

for the purpose of complying with the laws of the United States pertaining to assessment or annual work.

- The name of the people employed by the owner to do the work and improvements were Dave Hall, Chuck Jensen

- The work and improvements done were hedging, sluicing, maintenance of Road

Date 8 SEPT 87

Subscribed to and sworn before me this 13th day of OCT 1987 by

T.M. Johnson

My comm. expires

Feb 12 1988

Raymond B. [Signature]
Notary Public

RECEIVED

B.L.M. AZ STATE OFFICE

NOV 15 1987

7:45 A.M.

SEAL

BOOK 1981 PAGE 360

STATE OF ARIZONA, I hereby certify
 County of _____ ss. recorded _____
 In Docket No. _____



INSTRUMENT # 8740650
 OFFICIAL RECORDS OF
 YAVAPAI COUNTY,
 PATSY C. JENNEY
 REQUEST OF:

No.:

T M JOHNSON
 DATE: 10/13/87 TIME: 11:05
 FEE: 5.00
 BOOK 1981 PAGE 358 PAGES: 001

INDEXED &
 MICROFILMED

When recorded mail to:

With

w/c **RUSH**
 By _____

County Recorder

Deputy Recorder

\$	Fee: \$	Co	5	St
	1 P			
		Blk	Map	Pct

AFFIDAVIT OF PERFORMANCE OF ANNUAL WORK

State of Arizona
 County of Yavapai ss.

- The undersigned being duly sworn according to law deposes and says that they are a citizen of the United States, more than eighteen years of age and that all of the facts set forth in this affidavit are true and correct according to the best of their knowledge, information and belief.
- That they are personally acquainted with the following mining claims.

Claim Name	Arizona Mining Claim Number	Claim Type	Location Notice Recorded in Book or Docket No., Page No.	
ARCO # 1	89416	Placer	959	8042
ARCO # 2	89417	Placer	959	8043
ARCO # 3	89418	Placer	959	8044
ARCO # 4	89419	Placer	959	8045

- That between the date of May 87 and June 87 at least Four hundred dollars (\$400.00) worth of work and improvements were done and performed upon this claim not including location work.

- The work and improvements were made by and at the expense of T.M. Johnson owner of the mine whose address is Box 164 Mayer AZ 86333

for the purpose of complying with the laws of the United States pertaining to assessment or annual work.

- The name of the people employed by the owner to do the work and improvements were Dave Hall, Severa Phcardio

- The work and improvements done were Road Repair, excavating, grading & slushing & Rock haul

Date & Seat 87 T.M. Johnson
Signature

Subscribed to and sworn before me this 13th day of Oct 1987 by T.M. Johnson

My comm. expires Feb 12 1988

SEAL

Ray Burkhead
Notary Public

BOOK 1981 PAGE 358

RECEIVED
 B.L.M. AZ STATE OFFICE

NOV 13 1987

7:45 A.M.
 PHOENIX, ARIZONA

89414
92803
82212 SR

STATE OF ARIZONA, I hereby certify
County of _____ ss. recorded
In Docket No. _____
When recorded mail to **RUSH**

RECORDED YAVAPAI COUNTY ARIZONA
INSTRUMENT # 8740652
OFFICIAL RECORDS OF
YAVAPAI COUNTY
PATSY C. JENNEY
REQUEST OF:
T M JOHNSON
DATE: 10/13/87 TIME: 11:05
FEE: 5.00
BOOK 1981 PAGE 360 PAGES: 001

Fee No.: _____
INDEXED & MICROFILMED

w/c

County Recorder \$5 Fee \$4 Co 5 St
Deputy Recorder Blk Map Pcl

AFFIDAVIT OF PERFORMANCE OF ANNUAL WORK

State of Arizona ss.
County of YAVAPAI

- The undersigned being duly sworn according to law deposes and says that they are a citizen of the United States, more than eighteen years of age and that all of the facts set forth in this affidavit are true and correct according to the best of their knowledge, information and belief.
- That they are personally acquainted with the following mining claims.

Claim Name	Arizona Mining Claim Number	Claim Type	Location Notice Recorded in Book or Docket No., Page No.
Bean Bag #2	89414	Placer	1244 - 413, 414
Goodwin #1	92803	Placer	1058 779
TG #1	82212	Placer	1320 394-395

3. That between the date of Feb 87 and June 87 at least Three hundred dollars on said claims (\$300⁰⁰) worth of work and improvements were done and performed upon this claim not including location work.

4. The work and improvements were made by and at the expense of T.M. Johnson owner of the mine whose address is Box 164 Mayer AZ, 86333

for the purpose of complying with the laws of the United States pertaining to assessment or annual work.

5. The name of the people employed by the owner to do the work and improvements were Dave Hall, Chuck Jensen

6. The work and improvements done were drudging, sluicing, maintenance of Road

Date 8 Sept 87 Signature T.M. Johnson
Subscribed to and sworn before me this 13th day of Oct 1987 by T.M. Johnson

My comm. expires Feb 12 1988

Raymond B. [Signature] RECEIVED
Notary Public B.L.M. AZ STATE OFFICE

SEAL

BOOK 1981 PAGE 360

NOV 04 1987
7:45 A.M.
PHOENIX, ARIZONA



Instrument # 32222 Recorded Official Records of Yavapai County, Arizona AUG 26 '86 - 1 15 PM

INDEXED
MICROFILMED

at the request of PATSY C. JENNEY, Co recorder PATSY C. JENNEY
Deputy

Karen Walsen, Page 1 of 6, at the request of

89414
SK

When recorded mail to: RECEIVED Witness my hand and official seal.
B.L.M. AZ STATE OFFICE

SEP 22 1986

7:45 A.M.
PHOENIX, ARIZ.

County Recorder

Deputy Recorder

Fee: \$

<u>51</u>	<u>4</u>	<u>5</u>
	<u>6</u>	<u>8</u>

AFFIDAVIT OF PERFORMANCE OF ANNUAL WORK

State of Arizona
County of Yavapai ss.

- The undersigned being duly sworn according to law deposes and says that they are a citizen of the United States, more than eighteen years of age and that all of the facts set forth in this affidavit are true and correct according to the best of their knowledge, information and belief.
- That they are personally acquainted with the following mining claims.

Claim Name	Arizona Mining Claim Number	Claim Type	Location Notice Recorded in Book or Docket No., Page No.
<u>Bear Butte #2</u>	<u>89414</u>	<u>Placer</u>	<u>1244 - 413414</u>

- That between the date of March 86 and May 86 at least Three hundred dollars (\$300⁰⁰) worth of work and improvements were done and performed upon this claim not including location work.
- The work and improvements were made by and at the expense of J.M. Johnson owner of the mine whose address is Box 164 Meyer AZ

for the purpose of complying with the laws of the United States pertaining to assessment or annual work.

- The name of the people employed by the owner to do the work and improvements were Hal Toune, Marty Eugene, Hester Gene Hester & owner

- The work and improvements done were sluiced & dredged about 20 yds gravel, repair road and 2100 f

Date 27 AUG 86 J.M. Johnson **SEAL**
Signature

Subscribed to and sworn before me this 26 day of August 1986 by J.M. Johnson

My comm. expires _____
My Commission Expires March 15, 1987

Lillian Roman
Notary Public

800-1850 PAGE 940



Instrument # **31920** 15.M

Recorded Official Records of Yavapai County, Arizona

at the request of T.M. Johnson
PATSY C. JENNEY, County Recorder **PATSY C. JENNEY**,
Deputy

89416
INDEXED
MICROFILMED

Karen Walsen Pgs. 1 \$

When recorded mail to: **B.L.M. AZ STATE OFFICE** RECEIVED Witness my hand and official seal.

SEP 22 1986
7:45 A.M.
PIERCE, ARIZONA

County Recorder

Fee: \$

\$	1	4	5
P	P	Co	St

AFFIDAVIT OF PERFORMANCE OF ANNUAL WORK

State of Arizona
County of Yavapai ss.

- The undersigned being duly sworn according to law deposes and says that they are a citizen of the United States, more than eighteen years of age and that all of the facts set forth in this affidavit are true and correct according to the best of their knowledge, information and belief.
- That they are personally acquainted with the following mining claims.

Claim Name	Arizona Mining Claim Number	Claim Type	Location Notice Recorded in Book or Docket No., Page No.
<u>ARCO #1</u>	<u>89416</u>	<u>P/ceR</u>	<u>959 8042</u>

- That between the date of APR 86 and MAY 86 at least six hundred dollars (\$600⁰⁰) worth of work and improvements were done and performed upon this claim not including location work.
- The work and improvements were made by and at the expense of T.M. Johnson
Clarence & Guadalupe Grijot et al
owner of the mine whose address is Box 164 Meyer AZ.

for the purpose of complying with the laws of the United States pertaining to assessment or annual work.

- The name of the people employed by the owner to do the work and improvements were Clarence and Guadalupe Grijot et al. & Severo Precario
- The work and improvements done were Bulldozed, cleared and
spiced - size no 2 about 150 yards gravel

Date 27 Aug 86 T.M. Johnson Signature **SEAL**

Subscribed to and sworn before me this 26 day of August 1986 by T.M. Johnson

My comm. expires My Commission Expires March 15, 1987 Laura Roman Notary Public

800-1850 PAGE 938



Instrument # **31919**
Recorded Official Records of Yavapai County, Arizona **AUG 26 '86 - 1 15 PM**

at the request of Tim Johnson
PATSY C. JENNEY, County Recorder
Deputy Karen Walker Pgs. 1 \$

INDEXED
MICROFILMED

When recorded mail to: **RECEIVED** Witness my hand and official seal.
B.L.M. AZ STATE OFFICE
SEP 22 1986
7:45 A.M.
By _____ County Recorder
Deputy Recorder _____

Fee: \$			
\$	1	4	5
Rec	Exp	P	St

AFFIDAVIT OF PERFORMANCE OF ANNUAL WORK

State of Arizona
County of Yavapai ss.

- The undersigned being duly sworn according to law deposes and says that they are a citizen of the United States, more than eighteen years of age and that all of the facts set forth in this affidavit are true and correct according to the best of their knowledge, information and belief.
- That they are personally acquainted with the following mining claims.

Claim Name	Arizona Mining Claim Number	Claim Type	Location Notice Recorded in Book or Docket No., Page No.
<u>ARCO #2V</u>	<u>89417</u>	<u>Placer</u>	<u>959 - 8043</u>

- That between the date of Apr. 86 and May 86 at least Two hundred dollars (\$200⁰⁰) worth of work and improvements were done and performed upon this claim not including location work.
- The work and improvements were made by and at the expense of Tim Johnson
owner of the mine whose address is Box 164 Meyer AZ.

for the purpose of complying with the laws of the United States pertaining to assessment or annual work.

- The name of the people employed by the owner to do the work and improvements were Gene and Denis Hester et al & owner.
- The work and improvements done were spiced and dredged about 25 yards gravel & repaired trail.

Date 27 Aug 86 Tim Johnson Signature **SEAL**
Subscribed to and sworn before me this 26 day of August 1986 by Tim Johnson

My comm. expires Commission Expires March 15, 1987 Julian Roman Notary Public

800-1850 PAGE 937



Instrument # **31921**
Recorded Official Records of Yavapai County, Arizona **AUG 26 '86 - 1 15 PM**

at the request of T.M. Johnson
~~PATSY C. JENNEY~~, County Recorder **PATSY C. JENNEY**
Deputy

INDEXED
MICROFILMED

Karen Walker Pgs. 1 \$

When recorded mailed **RECEIVED**
B.O.M. AZ STATE OFFICE
Witness my hand and official seal.

SEP 22 1986
7:45 A.M.
PHOENIX, ARIZONA

County Recorder
By _____
Deputy Recorder

Fee: \$			
\$ 5	1	4 ✓	5 ✓
Doc Fee	P	Co	St

AFFIDAVIT OF PERFORMANCE OF ANNUAL WORK

State of Arizona
County of Yavapai ss.

- The undersigned being duly sworn according to law deposes and says that they are a citizen of the United States, more than eighteen years of age and that all of the facts set forth in this affidavit are true and correct according to the best of their knowledge, information and belief.
- That they are personally acquainted with the following mining claims.

Claim Name	Arizona Mining Claim Number	Claim Type	Location Notice Recorded in Book or Docket No., Page No.
<u>ARCO # 3</u>	<u>89418 ✓</u>	<u>Placer</u>	<u>959 8044</u>

3. That between the date of April 86 and July 86 at least one hundred dollars (\$100⁰⁰) worth of work and improvements were done and performed upon this claim not including location work.

4. The work and improvements were made by and at the expense of T.M. Johnson
owner of the mine whose address is Box 164 Meyer AZ

for the purpose of complying with the laws of the United States pertaining to assessment or annual work.

5. The name of the people employed by the owner to do the work and improvements were Gene and Dennis Hester & owner

6. The work and improvements done were Repair road - sluiced and dredged 15 yards gravel and maintenance

Date 27 Aug 86 T.M. Johnson Signature **SEAL**

Subscribed to and sworn before me this 26 day of August 1986 by T.M. Johnson

My comm. expires _____
My Commission Expires **March 15, 1987**
Lo Verne Korman
Notary Public

BOOK **1850** PAGE **939**



Instrument # **31924** AUG 26 '86 -1 15 PM

Recorded Official Records of Yavapai County, Arizona

at the request of T.M. Johnson
~~PATSY C. JENNEY~~ County Recorder **PATSY C. JENNEY**
Deputy Karen Walser

INDEXED

MICROFILMED

Pgs. 1 of 6

When recorded mail to:

RECEIVED
B.I.M. AZ STATE OFFICE
SEP 22 1986

Witness my hand and official seal.

County Recorder

Fee: \$

By _____

Deputy Recorder

\$	5	1	4	5
Per	Fee	P	Co	St

AFFIDAVIT OF PERFORMANCE OF ANNUAL WORK

State of Arizona
County of Yavapai ss.

- The undersigned being duly sworn according to law deposes and says that they are a citizen of the United States, more than eighteen years of age and that all of the facts set forth in this affidavit are true and correct according to the best of their knowledge, information and belief.
- That they are personally acquainted with the following mining claims.

Claim Name	Arizona Mining Claim Number	Claim Type	Location Notice Recorded in Book or Docket No., Page No.
<u>ARCO #11</u>	<u>89419</u>	<u>Placer</u>	<u>959 8045</u>

- That between the date of APRIL 86 and MAY 86 at least one hundred dollars (\$100⁰⁰) worth of work and improvements were done and performed upon this claim not including location work.

- The work and improvements were made by and at the expense of J.M. Johnson
owner of the mine whose address is Box 164 Meyer AZ

for the purpose of complying with the laws of the United States pertaining to assessment or annual work.

- The name of the people employed by the owner to do the work and improvements were Gene & Denis Hester et al & owner

- The work and improvements done were Repair road way - located & sluiced 10 yards gravel

Date 27 Aug 86

J.M. Johnson
Signature

SEAL

Subscribed to and sworn before me this 26 day of August 1986 by

J.M. Johnson

My comm. expires _____
My Commission Expires March 15, 1987

L. V. Roman
Notary Public

BOO 1850 PAGE 942



Instrument # **31914**
 Recorded Official Record **Yavapai County, Arizona**
 at the request of T.M. Johnson
PATSY C. JENNEY, County Recorder **PATSY C. JENNEY**
 Deputy Karen Walser Pgs. 1

AUG 26 '86 - 1 15 PM

INDEXED
MICROFILMED

When recorded mail to:
T.M. Johnson
Box 164
Mayer, AZ 86333

Witness my hand and official seal.
 RECEIVED
 B.L.M. AZ STATE OFFICE County Recorder
 By SEP 22 1986
 Deputy Recorder

Fee: \$			
\$ 5	1	4	5
Per Fee	Co	St	

AFFIDAVIT OF PERFORMANCE OF ANNUAL WORK

State of Arizona
 County of Yavapai ss.

- The undersigned being duly sworn according to law deposes and says that they are a citizen of the United States, more than eighteen years of age and that all of the facts set forth in this affidavit are true and correct according to the best of their knowledge, information and belief.
- That they are personally acquainted with the following mining claims.

Claim Name	Arizona Mining Claim Number	Claim Type	Location Notice Recorded in Book or Docket No., Page No.
<u>Wolf #11</u>	<u>89420</u>	<u>placer</u>	<u>961 673</u>

3. That between the date of Apr 86 and May 86 at least one hundred dollars (\$100.00) worth of work and improvements were done and performed upon this claim not including location work.

4. The work and improvements were made by and at the expense of Dale Udquover
 owner of the mine whose address is 1338 BLINK AVE, SENECA
FLA. 33579
 for the purpose of complying with the laws of the United States pertaining to assessment or annual work.

5. The name of the people employed by the owner to do the work and improvements were Gene & Denis Hester, T.M. Johnson (for Dale Udquover).

6. The work and improvements done were sluced and dredged about
8420's gravel and road repair

Date 27 Aug 86 T.M. Johnson **SEAL**
 Signature

Subscribed to and sworn before me this 26 day of August 1986 by T.M. Johnson

My comm. expires _____
S. Ann Haman
 Notary Public

My Commission Expires March 15, 1987

800-1850 PAGE 932



Instrument # _____
Recorded Official Records of Yavapai County, Arizona

AUG 26 1986

at the request of _____

Tim Johnson

PATSY C. JENNEY, County Recorder
Deputy

order PATSY C. JENNEY
Karen Walser

Pgs. 1 \$ _____

MICROFILMED INDEXED

When recorded mail to: RECEIVED Witness my hand and official seal.

B.I.M. AZ STATE OFFICE

SEP 22 1986

County Recorder

Fee: \$

By _____

Deputy Recorder

\$	5	1	4	5
Rec	Exp	P	Co	St

AFFIDAVIT OF PERFORMANCE OF ANNUAL WORK

State of Arizona _____ ss.
County of _____

- The undersigned being duly sworn according to law deposes and says that they are a citizen of the United States, more than eighteen years of age and that all of the facts set forth in this affidavit are true and correct according to the best of their knowledge, information and belief.
- That they are personally acquainted with the following mining claims.

Claim Name	Arizona Mining Claim Number	Claim Type	Location Notice Recorded in Book or Docket No., Page No.
<u>wolf #2</u>	<u>89421</u>	<u>DIGGER</u>	<u>961 - 674</u>

3. That between the date of Apr 86 and May 86 at least Two hundred dollars (\$200⁰⁰) worth of work and improvements were done and performed upon this claim not including location work.

4. The work and improvements were made by and at the expense of Tim Johnson owner of the mine whose address is Box 164 Mayer AZ.

for the purpose of complying with the laws of the United States pertaining to assessment or annual work.

5. The name of the people employed by the owner to do the work and improvements were Gene + Denis Hester + owner

6. The work and improvements done were sluced and dredged about 75 yards gravel + repair road.

Date 27 Aug 86

Tim Johnson Signature **SEAL**

Subscribed to and sworn before me this 26 day of August 1986 by Tim Johnson

My comm. expires _____
My Commission Expires March 15, 1987

Salvino Roman Notary Public

BOOK 1850 PAGE 935



Instrument # **31916**
Recorded Official Records of Yavapai County, Arizona

T.M. Johnson

INDEXED
MICROFILMED

at the request of
PATSY C. JENNEY, County Recorder
Deputy **PATSY C. JENNEY**

Karen Walser Pgs. 1 of 6
at the request of

When recorded mail to: **RECEIVED** Witness my hand and official seal.

B.L.M. AZ STATE OFFICE

SEP 22 1986

By _____
County Recorder
Deputy Recorder

\$	Fee: \$	4	5
51		✓	✓
Rec	Fee	P	Co
			St

AFFIDAVIT OF PERFORMANCE OF ANNUAL WORK

State of Arizona
County of Yavapai ss.

- The undersigned being duly sworn according to law deposes and says that they are a citizen of the United States, more than eighteen years of age and that all of the facts set forth in this affidavit are true and correct according to the best of their knowledge, information and belief.
- That they are personally acquainted with the following mining claims.

Claim Name	Arizona Mining Claim Number	Claim Type	Location Notice Recorded in Book or Docket No., Page No.
<u>Wolf #3</u>	<u>89422</u>	<u>placer</u>	<u>961 675</u>

- That between the date of Apr 86 and May 86 at least one hundred dollars (\$100⁰⁰) worth of work and improvements were done and performed upon this claim not including location work.
- The work and improvements were made by and at the expense of J.M. Johnson owner of the mine whose address is Box 164 May 01 AZ.

for the purpose of complying with the laws of the United States pertaining to assessment or annual work.

- The name of the people employed by the owner to do the work and improvements were Gene & Denis Hester & owner

- The work and improvements done were stucco and dredged about 10 yards gravel & topsoil-trail

Date 27 Aug 86 J.M. Johnson Signature **SEAL**

Subscribed to and sworn before me this 26 day of August 1986 by J.M. Johnson

My comm. expires _____
My Commission Expires March 15, 1987

Lillian Roman
Notary Public
BOD # 1850 PAGE 934



Instrument # _____ AUG 26 '86 - 1 15 PM
Recorded Official Records of Yavapai County, Arizona

INDEXED
MICROFILMED

at the request of T.M. Johnson
PATSY C. JENNEY, County Recorder PATSY C. JENNEY

Deputy Karen Walser Pgs. 1 of 6

When recorded mail to: RECEIVED Witness my hand and official seal.

B.I.M. AZ STATE OFFICE

SEP 22 1986

County Recorder

Fee: \$

By _____

Deputy Recorder

\$	1	4	5
Rec	Fee	P	Co
			St

AFFIDAVIT OF PERFORMANCE OF ANNUAL WORK

State of Arizona
County of _____ ss.

- The undersigned being duly sworn according to law deposes and says that they are a citizen of the United States, more than eighteen years of age and that all of the facts set forth in this affidavit are true and correct according to the best of their knowledge, information and belief.
- That they are personally acquainted with the following mining claims.

Claim Name	Arizona Mining Claim Number	Claim Type	Location Notice Recorded in Book or Docket No., Page No.	
<u>Wolf #4</u>	<u>89423</u>	<u>placer</u>	<u>961</u>	<u>676</u>

3. That between the date of APR 86 and MAY 86 at least one hundred dollars (\$100.00) worth of work and improvements were done and performed upon this claim not including location work.

4. The work and improvements were made by and at the expense of T.M. Johnson owner of the mine whose address is Box 164 Meyer AZ

for the purpose of complying with the laws of the United States pertaining to assessment or annual work.

5. The name of the people employed by the owner to do the work and improvements were Gene + Denis Hester + owner

6. The work and improvements done were sluced about 10 yds gravel + repair trail

Date 27 Aug 86

T.M. Johnson
Signature

SEAL

Subscribed to and sworn before me this 26 day of August 1986 by T.M. Johnson

My comm. expires _____

Lavern Komer
Notary Public

My Commission Expires March 15, 1987

BOOK 1850 PAGE 933

89420
ceq

INDEXED MICROFILMED

Instrument # **28199**
 Recorded Official Records
 of Yavapai County, Arizona.
AUG 22 '85 - 11 15 AM

at the request of T.M. Johnson
PATSY C. JENNEY County Recorder Pgs. 1
 Deputy [Signature]

STATE OF ARIZONA, I hereby certify that the within instrument
 County of _____ ss. recorded _____, 19____
 In Docket No. _____, Page _____, at t

When recorded mail to: **RECEIVED**
B.L.M. AZ STATE OFFICE Witness my hand and official seal.
WC **RUSH** **SEP 26 1985** County Recorder
 By **07.45 A.M.** Deputy Recorder

Fee: \$
5

PHOENIX, ARIZONA

AFFIDAVIT OF PERFORMANCE OF ANNUAL WORK

State of Arizona
 County of YAVAPAI ss.

- The undersigned being duly sworn according to law deposes and says that they are a citizen of the United States, more than eighteen years of age and that all of the facts set forth in this affidavit are true and correct according to the best of their knowledge, information and belief.
- That they are personally acquainted with the following mining claims.

Claim Name	Arizona Mining Claim Number	Claim Type	Location Notice Recorded in Book or Docket No., Page No.
<u>WOLF # 1</u>	<u>89420</u>	<u>Placer</u>	<u>961 673</u>
<u>Sec 31 TILLEN RIE</u>			

- That between the date of MAR and APRIL 85 at least 200 thousand dollars (\$200,000) worth of work and improvements were done and performed upon this claim not including location work.
- The work and improvements were made by and at the expense of TIM JOHNSON & ASSOCIATES (DELEONAR) owner of the mine whose address is Box 164 Mayer AZ

for the purpose of complying with the laws of the United States pertaining to assessment or annual work.

- The name of the people employed by the owner to do the work and improvements were Gene Hester, Severo Preciado
- The work and improvements done were rebuild Road - Trail, sluiced about 12 rods gravel

Date 16 Aug 85 [Signature]
 Signature


Subscribed to and sworn before me this 19 day of August 1985 by Tim Johnson

My comm. expires _____
 My Commission Expires March 15, 1987
[Signature]
 Notary Public
 800-1747 PAGE 962

SEAL

89421
ceq

MICROFILMED



STATE OF ARIZONA, I hereby certify that the within instrumen
County of _____ ss. recorded _____ INDEXED, 19____
In Docket No. _____, Page _____, at

RECEIVED

When recorded mail **B.L.M. AZ STATE OFFICE** pass my hand and official seal.

WC RUSH

SEP 26 1985

County Recorder

Fee: \$

07:45 A.M. By _____
PHOENIX, ARIZONA Deputy Recorder

AFFIDAVIT OF PERFORMANCE OF ANNUAL WORK

State of Arizona _____ ss.
County of _____

- The undersigned being duly sworn according to law deposes and says that they are a citizen of the United States, more than eighteen years of age and that all of the facts set forth in this affidavit are true and correct according to the best of their knowledge, information and belief.
- That they are personally acquainted with the following mining claims.

Claim Name	Arizona Mining Claim Number	Claim Type	Location Notice Recorded in Book or Docket No., Page No.
WOLF #2	89421	Placer	961 674
SEC 31	TILLEN BIE		

- That between the date of MAR and April 85 at least Two hundred dollars (\$200) worth of work and improvements were done and performed upon this claim not including location work.
- The work and improvements were made by and at the expense of T.M. Johnson and associates owner of the mine whose address is Box 164 Mayer AZ for the purpose of complying with the laws of the United States pertaining to assessment or annual work.

- The name of the people employed by the owner to do the work and improvements were Gene Hester, Severa Preciado
- The work and improvements done were repair road and dredged about 10 x 200's gravel

Date 16 Aug 85 Signature T.M. Johnson **SEAL**

Subscribed to and sworn before me this 19 day of August 1985 by T.M. Johnson

My commission expires March 15, 1987

L. Susan Kanner
Notary Public

800-1747 PAGE 963

89422
ag

INDEXED
MICROFILMED

Instrument # **28201**
 Recorded Official Records
 of Yavapai County, Arizona.
AUG 22 '85 11 15 AM
 at the request of J.M. Johnson
 PATSY C. JENNEY County Recorder Pgs. 1
 Deputy [Signature]

STATE OF ARIZONA, I hereby certify that the within instrument w:
 County of _____ ss. recorded _____, 19____
 In Docket No. _____, Page _____, at the

When recorded mail to: _____ witness my hand and official seal.
 RECEIVED
 B.L.M. AZ STATE OFFICE
 RUSH
 SEP 26 1985
 07:45 A.M.
 _____ County Recorder
 By _____ Deputy Recorder

Fee: \$

PHOENIX, ARIZONA
AFFIDAVIT OF PERFORMANCE OF ANNUAL WORK

State of Arizona
 County of _____ ss.

- The undersigned being duly sworn according to law deposes and says that they are a citizen of the United States, more than eighteen years of age and that all of the facts set forth in this affidavit are true and correct according to the best of their knowledge, information and belief.
- That they are personally acquainted with the following mining claims.

Claim Name	Arizona Mining Claim Number	Claim Type	Location Notice Recorded in Book or Docket No., Page No.
Wolf #3	89422	P/200R	961 675
Sec 31 T112N R1E			

- That between the date of MAR and April 85 at least Two hundred dollars (\$200.00) worth of work and improvements were done and performed upon this claim not including location work.
- The work and improvements were made by and at the expense of J.M. Johnson & Associates owner of the mine whose address is Box 164 Mayer AZ for the purpose of complying with the laws of the United States pertaining to assessment or annual work.
- The name of the people employed by the owner to do the work and improvements were Richard Hollis - Gene Hester, Severa Prada
- The work and improvements done were repair road and dredged about 15 yards gravel

Date 16 Aug 85 Signature J.M. Johnson **SEAL**
 Subscribed to and sworn before me this 19 day of August 1985 by J.M. Johnson

My commission expires March 15, 1987
[Signature]
 Notary Public

800-1747 PAGE 964

INDEXED
MICROFILMED



Instrument # 28202
Recorded Official Records
of Yavapai County, Arizona.
AUG 22 '85 - 11 15 AM

STATE OF ARIZONA, I hereby certify that the within instrument
County of _____ ss. recorded _____, 19____
In Docket No. _____, Page _____, at

at the request of J. M. Johnson
PATSY C. JENNEN, County Recorder Pgs. 1
Deputy Kathryn Jones

When recorded mail to: **RECEIVED** Witness my hand and official seal.
B.L.M. AZ STATE OFFICE

RUSH

SEP 26 1985

County Recorder

Fee: \$

By _____

Deputy Recorder

PHOENIX, ARIZONA

AFFIDAVIT OF PERFORMANCE OF ANNUAL WORK

State of Arizona
County of _____ ss.

1. The undersigned being duly sworn according to law deposes and says that they are a citizen of the United States, more than eighteen years of age and that all of the facts set forth in this affidavit are true and correct according to the best of their knowledge, information and belief.
2. That they are personally acquainted with the following mining claims.

Claim Name	Arizona Mining Claim Number	Claim Type	Location Notice Recorded in Book or Docket No., Page No.
Wolf #4	89423	PLACER	961 676
Sec 31	TILLEN RIE		

3. That between the date of MAR and April 85 at least Two hundred dollars (\$200) worth of work and improvements were done and performed upon this claim not including location work.
4. The work and improvements were made by and at the expense of J. M. Johnson and associates owner of the mine whose address is Box 164 YAVAPAI AZ

for the purpose of complying with the laws of the United States pertaining to assessment or annual work.

5. The name of the people employed by the owner to do the work and improvements were Richard Hollisi Gene Hester Gary Pappeus
6. The work and improvements done were repair road and dredge
about 15 yards or so

Date 16 Aug 85

J. M. Johnson
Signature

SEAL

Subscribed to and sworn before me this 19 day of August 1985 by

J. M. Johnson

My commission expires March 15, 1987

Richard Hester
Notary Public

800-1747 PAGE 965

89414
ceg

STATE OF ARIZONA, I hereby certify that the within instrument was filed and
County of _____ ss. recorded _____, 19____, at ____M.
In Docket No. _____, Page _____, at the request of _____

Fee No.:


INDEXED

MICROFILMED

When recorded mail to:

RUSH

RECEIVED
B.L.M. A7 STATE OFFICE
SEP 26 1985
07.45 A.M.



Instrument # 30200

Recorded Official Records
of Yavapai County, Arizona.

SEP 5 '85 - 3 00 PM

at the request of J. M. Johnson
PATSY C. JENNEY, County Recorder Pgs.
Deputy

Fee: \$

PHOENIX, ARIZONA

AFFIDAVIT OF PERFORMANCE OF ANNUAL WORK

State of Arizona
County of Yavapai ss.

- The undersigned being duly sworn according to law deposes and says that they are a citizen of the United States, more than eighteen years of age and that all of the facts set forth in this affidavit are true and correct according to the best of their knowledge, information and belief.
- That they are personally acquainted with the following mining claims.

Claim Name	Arizona Mining Claim Number	Claim Type	Location Notice Recorded in Book or Docket No., Page No.
Bean Bag #2	89414	placer	1244 413-414
SECT 28	T-12-N	R-1W	

- That between the date of MAY 85 and JULY 85 at least Two hundred dollars (\$200.00) worth of work and improvements were done and performed upon this claim not including location work.

- The work and improvements were made by and at the expense of J. M. Johnson
owner of the mine whose address is Box 164 Mayer

for the purpose of complying with the laws of the United States pertaining to assessment or annual work.

- The name of the people employed by the owner to do the work and improvements were SEVARO Preciado - Willis Wakefield

- The work and improvements done were sluced & dredged a boat
15 yds gravel - Road Repair

Date AUG 30 1985 Signature J. M. Johnson

Subscribed to and sworn before me this 4 day of September 1985 by J. M. Johnson

My comm. expires _____ Notary Public Katherine Kerner

My Commission Expires March 15, 1987

BOOK 1751 PAGE 893

89416 SR

STATE OF ARIZONA, } I hereby certify that the within instrument was filed and recorded
County of _____ } ss. _____, 19____ at _____ M.

In Docket No. _____, Page _____
When recorded mail to: _____

Instrument # **26627**
Recorded Official Records
of Yavapai County, Arizona.
AUG 9 '85 - 12 15 PM
at the request of Tim Johnson
PATSY C. JEMNEY, County Recorder, Pgs. 1
Deputy Karen Walsen



Fee No.:

INDEXED
MICROFILMED

Fee: \$

AFFIDAVIT OF PERFORMANCE OF ANNUAL WORK

State of Arizona }
County of Yavapai } ss

1. T.M. Johnson et al Name
Box 164 Address
MAYER City AZ State 86333 Zip

being duly sworn according to law deposes and says that they are a citizen of the United States more than eighteen years of age and that all of the facts set forth in this affidavit are true and correct according to the best of their knowledge, information and belief.

2. That they are personally acquainted with the mining claim named ARCO #1 ^{AUC 89416}
situate in the TURKEY CREEK Mining District,
YAVAPAI County, Arizona, the location of which is recorded in the office of
the County Recorder of that County in Book 959, Page 389 ⁸⁰⁴². Notice of
location is posted in Section 1412, Township 11-N, Range 1-W, G&SRB&M.

3. That between the dates of Feb 85 and June 85
at least 200-thousand dollars (\$ 200,000)
dollars worth of work and improvements were done and performed upon this claim not including
location work.

4. The work and improvements were made by and at the expense of T.M. Johnson et al
owners of the mine for the
purpose of complying with the laws of the United States pertaining to assessments or annual work.

5. Repair Road; excavation, dredging and screening
were the names of the persons employed by the owner who labored to do the work and improvements.

6. The work and improvements done were Clarence, Grady Garvatz,
T.M. Johnson & others.

RECEIVED
B.L.M. AZ STATE OFFICE

BOOK 1744 PAGE 725

AUG 16 1985

Dated Aug 6 1985 Signature T.M. Johnson ^{07.45 A.M.} PHOENIX, ARIZONA

Subscribed to and sworn before me, a Notary Public, this 6 day of August,
1985, by Tim Johnson

My Commission expires March 15, 1987 Notary Public Lillian Komar

STATE OF ARIZONA, } ss. I hereby certify that the within instrument was filed and recorded
County of _____, 19____, at _____ M.

Fee No.:

In Docket No. _____, Page _____

Instrument # **26626**
 Recorded Official Records
 of Yavapai County, Arizona.
AUG 9 '85 - 12 15 PM
 at the request of T.M. Johnson
 PATSY C. JEMNEY, County Recorder Pgs.
 Deputy Karin Walker

INDEXED
MICROFILMED

When recorded mail to:

Fee: \$ 11

AFFIDAVIT OF PERFORMANCE OF ANNUAL WORK

State of Arizona

County of Yavapai } ss

1. Tim Johnson et al Name
Box 164 Address
MAYER City AZ State 86333 Zip

being duly sworn according to law deposes and says that they are a citizen of the United States more than eighteen years of age and that all of the facts set forth in this affidavit are true and correct according to the best of their knowledge, information and belief. AUC 89417

2. That they are personally acquainted with the mining claim named ARC # 2
 _____ situate in the TURKEY CREEK Mining District,
YAVAPAI County, Arizona, the location of which is recorded in the office of
 the County Recorder of that County in Book 959, Page 8043. Notice of
 location is posted in Section 1-12, Township 11-N, Range 1-W, G&SRB&M.

3. That between the dates of Feb 85 and JUNE 85
 at least 200-thousand dollars (\$ 200⁰⁰)
 dollars worth of work and improvements were done and performed upon this claim not including
 location work.

4. The work and improvements were made by and at the expense of Tim Johnson et al
 _____, owners of the mine for the
 purpose of complying with the laws of the United States pertaining to assessments or annual work.

5. Clarence Granatt, Grady Granatt, Tim Johnson
others
 were the names of the persons employed by the owner who labored to do the work and improvements.

6. The work and improvements done were Build road and backhoed
Gravel and screening plant operations
repair and make road.

RECEIVED
B.L.M. AZ STATE OFFICE

BOOK 1744 PAGE 724

AUG 16 1985

Dated Aug 6 1985

T.M. Johnson Signature
 07:45 A.M.
 PHOENIX, ARIZONA
 S E A L

Subscribed to and sworn before me, a Notary Public, this 6 day of August,
 1985, by Tom Johnson

My Commission expires March 15, 1987

Laura Kama
 Notary Public

STATE OF ARIZONA, } ss. I hereby certify that the within instrument was filed and recorded
County of _____, 19____, at _____ M.

Fee No.:

In Docket No. _____, Page _____

Instrument # **26625**
 Recorded Official Records
 of Yavapai County, Arizona.
AUG 9 '85 - 12 15 PM
 at the request of T.M. Johnson
 PATSY C. JENNEY, County Recorder Pgs.
 Deputy Karen Walsen

INDEXED
MICROFILMED

When recorded mail to:

Fee: \$

AFFIDAVIT OF PERFORMANCE OF ANNUAL WORK

State of Arizona }
County of Yavapai } ss.

1. T.M. Johnson et al. Name
Box 164 Address
Mayer City AZ State 86333 Zip

being duly sworn according to law deposes and says that they are a citizen of the United States more than eighteen years of age and that all of the facts set forth in this affidavit are true and correct according to the best of their knowledge, information and belief. AUC 89418

2. That they are personally acquainted with the mining claim named ARCO # 3
Yavapai situate in the TURKEY CREEK Mining District,
 _____ County, Arizona, the location of which is recorded in the office of
 the County Recorder of that County in Book 959, Page 8094. Notice of
 location is posted in Section 1+6, Township 11-N, Range 1-E-W, G&SRB&M.

3. That between the dates of Feb 85 and JUNE 85
 at least 200 thousand dollars (\$200,000) dollars worth of work and improvements were done and performed upon this claim not including location work.

4. The work and improvements were made by and at the expense of T.M. Johnson et al, owners of the mine for the purpose of complying with the laws of the United States pertaining to assessments or annual work.

5. Clarence Garrott, Grady Garrott, T.M. Johnson & others. were the names of the persons employed by the owner who labored to do the work and improvements.

6. The work and improvements done were Bliddered & packed road and gravel to screening plant and dredging.

RECEIVED
B.L.M. AZ STATE OFFICE

BOOK 1744 PAGE 723

AUG 16 1985

Dated Aug 6 1985

T.M. Johnson Signature
07:45 A.M. AUG 9 1985 PHOENIX, ARIZONA

Subscribed to and sworn before me, a Notary Public, this 6 day of August 1985, by T.M. Johnson

My Commission expires _____
My Commission Expires MARCH 15, 1987

T.M. Johnson Notary Public

STATE OF ARIZONA, } ss. I hereby certify that the within instrument was filed and recorded Fee No.:
County of _____, 19____, at _____ M.

In Docket No. _____, Page _____

When recorded mail to:

RECORDED YAVAPAI COUNTY ARIZONA

Instrument # **26624**
Recorded Official Records
of Yavapai County, Arizona.
AUG 9 '85 - 12 15 PM

at the request of T.M. Johnson
PATSY C. JENNEY, County Recorder Pgs.
Deputy Karen Walser

INDEXED

MICROFILMED

Fee: \$

5

AFFIDAVIT OF PERFORMANCE OF ANNUAL WORK

State of Arizona }
County of Yavapai } ss.

1. T.M. Johnson et al Name
Bethel Address
Mayer City AZ State 86333 Zip

being duly sworn according to law deposes and says that they are a citizen of the United States more than eighteen years of age and that all of the facts set forth in this affidavit are true and correct according to the best of their knowledge, information and belief.

2. That they are personally acquainted with the mining claim named ARCO #4 A.M.C. 89419
situate in the TURKEY CREEK Mining District,
Yavapai County, Arizona, the location of which is recorded in the office of
the County Recorder of that County in Book 959, Page 8045. Notice of
location is posted in Section 746, Township 11-N, Range 1-E, G&SRB&M.

3. That between the dates of Feb. 85 and June 85
at least 200 thousand dollars (\$200⁰⁰)
dollars worth of work and improvements were done and performed upon this claim not including
location work.

4. The work and improvements were made by and at the expense of T.M. Johnson et al,
owners of the mine for the purpose of complying with the laws of the United States pertaining to assessments or annual work.

5. Clarence, Grady Garrott, T.M. Johnson & others
were the names of the persons employed by the owner who labored to do the work and improvements.

6. The work and improvements done were road repair, dredged & 20 yards gravel, and sluiced.

RECEIVED
B.L.M. AZ STATE OFFICE

AUG 16 1985

BOOK 1744 PAGE 722

07:40 A.M.
PHOENIX, ARIZONA

Dated Aug 85 Signature T.M. Johnson SEAL

Subscribed to and sworn before me, a Notary Public, this 6 day of August,
1985, by T.M. Johnson.

My Commission Expires March 15, 1991 L. Lynn Norman
Notary Public

Box 164
MAYEK AZ
86333



Bureau of Land Management
3707 N. 7th ~~Ave.~~ St.,
Phoenix
AZ 85014

V6

89420

STATE OF ARIZONA, } ss. I hereby certify that the within instrument was filed and recorded
County of _____ 19 ____ at _____ M.

Fee No.:
INDEXED
MICROFILMED

In Docket No. _____, P: _____



Instrument # **29630** of
Recorded Official Records
of Yavapai County, Arizona.
AUG 27 '84 - 11 10 AM
at the request of J.M. Johnson
PATSY C. JENNEY, County Recorder Pgs. 1
Deputy Karen Walsen

When recorded mail to:

Fee: \$ 5

AFFIDAVIT OF PERFORMANCE OF ANNUAL WORK

RECEIVED
B.L.M. AZ STATE OFFICE

State of Arizona }
County of Yavapai } ss

DEC 27 1984

07.45 A.M.

PHOENIX, ARIZONA

1. Dale and Lorraine Wagner
Name
Box 365
Address
MAYER City AZ State 86333 Zip

being duly sworn according to law deposes and says that they are a citizen of the United States more than eighteen years of age and that all of the facts set forth in this affidavit are true and correct according to the best of their knowledge, information and belief. AMC-89420

2. That they are personally acquainted with the mining claim named WOLF # 1
situate in the TURKEY CREEK Mining District,
Yavapai County, Arizona, the location of which is recorded in the office of
the County Recorder of that County in Book 961, Page 673. Notice of
location is posted in Section 31, Township 11 1/2 N, Range 1-E, G&SRB&M.

3. That between the dates of MAY 4, 84 and MAY 7, 84
at least one hundred dollars (\$100⁰⁰)
dollars worth of work and improvements were done and performed upon this claim not including
location work.

4. The work and improvements were made by and at the expense of Dale and
Lorraine Wagner, owners of the mine for the
purpose of complying with the laws of the United States pertaining to assessments or annual work.

5. Clarence and Grady Garret, T.M. Johnson
were the names of the persons employed by the owner who labored to do the work and improvements.

6. The work and improvements done were drilled about ten yards
gravel and repair road to claim.

Dated 24 AUG 1984

J.M. Johnson for Dale Wagner
Signature

BOOK **1657** PAGE **51**

Subscribed to and sworn before me, a Notary Public, this 25 day of August,
19____, by _____

SEAL

My Commission Expires **March 15, 1987**

Lavern Komar
Notary Public

12/26/84

DEAR SIR:

we sent IN P/Labor on wolf
1-2-3-4, Got 2-3-4 back.
did P/Labor on WOLF #1,
for WAGONERS, and didn't
Received acknowledgement of it.
We would like to send them
their copy, if you can send
WOLF #1 AMC 89420 to
me.

✓
Thank you

T. M. JOHNSON
Box 164
Mayer AZ
86333


Ph. 632-7534

STATE OF ARIZONA, } ss. I hereby certify that the within instrument was filed and recorded
County of _____, 19____, at _____ M.
In Docket No. _____, Page _____

Fee No.:

INDEXED

MICROFILMED



Fee: \$ 5/

When recorded mail to:

AFFIDAVIT OF PERFORMANCE OF ANNUAL WORK

RECEIVED
STATE OFFICE
DEC 10 1984
07.45 A.M.
PHOENIX, ARIZONA

State of Arizona }
County of Yavapai } ss

1. T.M. Johnson, Betty Wolschlaeger
Name
Box 164
Address
Mayer City AZ State 86333 Zip

being duly sworn according to law deposes and says that they are a citizen of the United States more than eighteen years of age and that all of the facts set forth in this affidavit are true and correct according to the best of their knowledge, information and belief.

- That they are personally acquainted with the mining claim named Bean Bay #2 89414 situate in the Turkey Creek Mining District, Yavapai County, Arizona, the location of which is recorded in the office of the County Recorder of that County in Book 1249, Page 413-414. Notice of location is posted in Section 28, Township 12-N, Range 1-W, G&SRB&M.
- That between the dates of Mar 8, 84 and June 1, 84 at least 900 one hundred dollars (\$100.00) dollars worth of work and improvements were done and performed upon this claim not including location work.
- The work and improvements were made by and at the expense of above owners, owners of the mine for the purpose of complying with the laws of the United States pertaining to assessments or annual work.
- Severo Precardio, T.M. Johnson were the names of the persons employed by the owner who labored to do the work and improvements.
- The work and improvements done were dedged about 25 x 10 ft gravel, repair & maintain Road

Dated 24 Aug 1984 T.M. Johnson Signature

BOOK 1657 PAGE 53

Subscribed to and sworn before me, a Notary Public, this 25 day of August, 1984, by _____

My Commission Expires March 15, 1987

Lavern Homer
Notary Public


SEAL

STATE OF ARIZONA, } ss. I hereby certify that the within instrument was filed and recorded
County of _____, 19____, at _____ M.
In Docket No. _____, Page _____

Fee No.:

INDEXED

MICROFILMED



Fee: \$ 5/

When recorded mail to:

AFFIDAVIT OF PERFORMANCE OF ANNUAL WORK

RECEIVED
NOTARY OFFICE

DEC 10 1984

07.45 A.M.
PHOENIX, ARIZONA

State of Arizona }
County of Yavapai } ss

1. T.M. Johnson et al Name
Box 164 Address
Mayer City AZ State 86333 Zip

being duly sworn according to law deposes and says that they are a citizen of the United States more than eighteen years of age and that all of the facts set forth in this affidavit are true and correct according to the best of their knowledge, information and belief.

2. That they are personally acquainted with the mining claim named ARCO #1
87416 situate in the TURKEY CREEK Mining District,
Yavapai County, Arizona, the location of which is recorded in the office of
the County Recorder of that County in Book 959, Page 8042
389. Notice of
location is posted in Section X. 12, Township 11-N, Range 1-W, G&SRB&M.

3. That between the dates of 20 May 84 and 5 June 84
at least one hundred dollars (\$100⁰⁰)
dollars worth of work and improvements were done and performed upon this claim not including
location work.

4. The work and improvements were made by and at the expense of T.M. Johnson et al
owners of the mine for the
purpose of complying with the laws of the United States pertaining to assessments or annual work.

5. Clarence and Grady Garrot, JR Garrot, T.M. Johnson
were the names of the persons employed by the owner who labored to do the work and improvements.

6. The work and improvements done were dredged 10 yards gravel
Road Repair

Dated 24 Aug 84 T.M. Johnson Signature

BOOK 1657 PAGE 47

Subscribed to and sworn before me, a Notary Public, this 25 day of August
1984, by _____ **SEAL**

My Commission Expires March 15, 1987 Laura Roman Notary Public

STATE OF ARIZONA, } ss. I hereby certify that the within instrument was filed and recorded
County of _____, 19____, at _____ M.

Fee No.:

In Docket No. _____, Page _____

When recorded mail to:

RECORDED YAVAPAI COUNTY ARIZONA

Instrument # 29625
Recorded Official Records
of Yavapai County, Arizona.
AUG 27 84 - 11 10 AM

at the request of T.M. Johnson
PATSY C. JENNEY, County Recorder Pgs.
Deputy Karen Walsen

INDEXED
MICROFILMED

Fee: \$ 5/

RECEIVED

R.L.M. AZ STATE OFFICE

DEC 10 1984

07.45 A.M.

PHOENIX, ARIZONA

AFFIDAVIT OF PERFORMANCE OF ANNUAL WORK

State of Arizona

County of Yavapai } ss

1. T.M. Johnson et al
Name
Box 164
Address
Mayo R City AZ State 86333 Zip

being duly sworn according to law deposes and says that they are a citizen of the United States more than eighteen years of age and that all of the facts set forth in this affidavit are true and correct according to the best of their knowledge, information and belief.

2. That they are personally acquainted with the mining claim named ARCO Wolf # 2
89417 situate in the TURKEY CREEK Mining District,
Yavapai County, Arizona, the location of which is recorded in the office of
the County Recorder of that County in Book 959, Page 8043. Notice of
location is posted in Section 12, Township 11-N, Range 1-W, G&SRB&M.

3. That between the dates of 20 May 84 and 5 June 84
at least one hundred dollars (\$100.00)
dollars worth of work and improvements were done and performed upon this claim not including
location work.

4. The work and improvements were made by and at the expense of T.M. Johnson et al
owners of the mine for the
purpose of complying with the laws of the United States pertaining to assessments or annual work.

5. Clarence and Grady Garret and SR Garret, T.M. Johnson
were the names of the persons employed by the owner who labored to do the work and improvements.

6. The work and improvements done were sluced and dredged about
4 yards gravel and road repair

Dated 24 Aug 84 T.M. Johnson
Signature

BOOK 1657 PAGE 46

Subscribed to and sworn before me, a Notary Public, this 25 day of August,
1984, by _____

SEAL

My Commission Expires March 15, 1987 Lavern Roman
Notary Public

STATE OF ARIZONA, } ss. I hereby certify that the within instrument was filed and recorded
County of _____, 19____, at _____ M.
In Docket No. _____, Page _____

Fee No.:

When recorded mail to:

RECORDED YAVAPAI COUNTY ARIZONA

Instrument # 29624
Recorded Official Records
of Yavapai County, Arizona.
AUG 27 '84 - 11 10 AM
at the request of J.M. Johnson
PATSY C. JENNEY, County Recorder Pgs. 1
Deputy Karen Walsen

INDEXED

MICROFILMED

Fee: \$ 5/

AFFIDAVIT OF PERFORMANCE OF ANNUAL WORK

RECEIVED
STATE OFFICE

State of Arizona }
County of Yavapai } ss

DEC 10 1984

07.45 A.M.
PHOENIX, ARIZONA

1. T.M. Johnson et al
Name
Box 164
Address
Mayer City AZ State 86333 Zip

being duly sworn according to law deposes and says that they are a citizen of the United States more than eighteen years of age and that all of the facts set forth in this affidavit are true and correct according to the best of their knowledge, information and belief.

2. That they are personally acquainted with the mining claim named ARCO # 3
89418 situate in the TURNKEY CREEK Mining District,
Yavapai County, Arizona, the location of which is recorded in the office of
the County Recorder of that County in Book 959, Page 4044. Notice of
location is posted in Section # 1, Township 11-N, Range 1-W, G&SRB&M.

3. That between the dates of 20 MAY 84 and 5 June 84
at least one hundred dollars (\$100⁰⁰)
dollars worth of work and improvements were done and performed upon this claim not including
location work.

4. The work and improvements were made by and at the expense of T.M. Johnson et al,
owners of the mine for the
purpose of complying with the laws of the United States pertaining to assessments or annual work.

5. Clarence and Grady Garret, J.R. Garret, T.M. Johnson
were the names of the persons employed by the owner who labored to do the work and improvements.

6. The work and improvements done were sluced and graded about
7 YARDS gravel and Road Repair.

Dated 24 Aug 84 _____
J.M. Johnson
Signature

BOOK 1657 PAGE 45

Subscribed to and sworn before me, a Notary Public, this 25 day of August,
1984, by _____


SEAL

My Commission Expires March 15, 1987
L. V. Roman
Notary Public

STATE OF ARIZONA, } I hereby certify that the within instrument was filed and recorded
County of Yavapai } ss. _____, 19____, at _____ M.
In Docket _____, Page _____

Fee No.:

RUSH



Instrument # 29623
Recorded Official Records
of Yavapai County, Arizona.

AUG 27 '84 - 11 10 AM

at the request of T.M. Johnson
PATSY C. JENNEY, County Recorder Pgs.
Deputy Karen Walsen

**INDEXED
MICROFILMED**

Fee: \$ 5

When recorded mail to:

AFFIDAVIT OF PERFORMANCE OF ANNUAL WORK

B.L.M. AZ STATE OFFICE

State of Arizona

County of Yavapai } ss

DEC 10 1984

07.45 A.M.
PHOENIX, ARIZONA

1. T.M. Johnson et al Name
Box 164 Address
Mayer City AZ State 86333 Zip

being duly sworn according to law deposes and says that they are a citizen of the United States more than eighteen years of age and that all of the facts set forth in this affidavit are true and correct according to the best of their knowledge, information and belief.

2. That they are personally acquainted with the mining claim named ARCO # 4
89419 situate in the TURKEY CREEK Mining District,
YAVAPAI County, Arizona, the location of which is recorded in the office of
the County Recorder of that County in Book 959, Page 8045. Notice of
location is posted in Section 12, Township 11-N, Range 1-W, G&SRB&M.

3. That between the dates of 20 May 84 and 5 June 84
at least one hundred dollars (\$100)
dollars worth of work and improvements were done and performed upon this claim not including
location work.

4. The work and improvements were made by and at the expense of T.M. Johnson et al
owners of the mine for the
purpose of complying with the laws of the United States pertaining to assessments or annual work.

5. Clarence and Grady Garrot, JR Garrot, T.M. Johnson
were the names of the persons employed by the owner who labored to do the work and improvements.

6. The work and improvements done were sluced and dredged about
8 yards gravel and Road repair.

Dated 24 Aug 84 T.M. Johnson Signature

BOOK 1657 PAGE 44

Subscribed to and sworn before me, a Notary Public, this 25 day of August,
1984, by _____

SEAL

My Commission Expires March 15, 1987
My Commission expires _____ Lillian Komar Notary Public

STATE OF ARIZONA, } ss. I hereby certify that the within instrument was filed and recorded
County of _____, 19____, at _____ M.

Fee No.:

In Docket No. _____, Page _____

When recorded mail to:

RECORDED YAVAPAI COUNTY ARIZONA

Instrument # **29629**
Recorded Official Records
of Yavapai County, Arizona.
AUG 27 '84 -11 10 AM

at the request of T.M. Johnson
PATSY C. JENNEY, County Recorder Pgs. 1
Deputy Laura Walsen

INDEXED
MICROFILMED

Fee: \$ 5

AFFIDAVIT OF PERFORMANCE OF ANNUAL WORK

RECEIVED
B.L.W. COUNTY OFFICE
DEC 10 1984
07.45 A.M.
PHOENIX, ARIZONA

State of Arizona }
County of Yavapai } ss.

1. T.M. Johnson et al Name
Box 164 Address
Mayer City AZ State 86333 Zip

being duly sworn according to law deposes and says that they are a citizen of the United States more than eighteen years of age and that all of the facts set forth in this affidavit are true and correct according to the best of their knowledge, information and belief.

2. That they are personally acquainted with the mining claim named WOLF # 2
89421 situate in the TURKEY CREEK Mining District,
Yavapai County, Arizona, the location of which is recorded in the office of
the County Recorder of that County in Book 961, Page 674. Notice of
location is posted in Section 31, Township 11 1/2 N, Range 1-E, G&SRB&M.

3. That between the dates of MAY 7, 84 and MAY 18, 84
at least one hundred dollars (\$100⁰⁰)
dollars worth of work and improvements were done and performed upon this claim not including
location work.

4. The work and improvements were made by and at the expense of T.M. Johnson et al
owners of the mine for the
purpose of complying with the laws of the United States pertaining to assessments or annual work.

5. Clarence and Grady Garrut, T.M. Johnson
were the names of the persons employed by the owner who labored to do the work and improvements.

6. The work and improvements done were dredged about 12 yds
gravel and Road Repair and maintenance

Dated 24 Aug 84 Signature T.M. Johnson

BOOK **1657** PAGE **50**

Subscribed to and sworn before me, a Notary Public, this 25 day of August,
19____, by _____

SEAL

My Commission Expires **March 15, 1987**


Laura Komar
Notary Public

STATE OF ARIZONA, } ss. I hereby certify that the within instrument was filed and recorded
County of _____, 19____, at _____ M.
In Docket No. _____, Page _____

Fee No.:

INDEXED

MICROFILMED



Fee: \$ 5/

AFFIDAVIT OF PERFORMANCE OF ANNUAL WORK

REC'D M. AZ STATE OFFICE

DEC 10 1984

07.45 A.M.
PHOENIX, ARIZONA

State of Arizona }
County of Yavapai } ss

1. T.M. Johnson et al Name
Box 164 Address
Mayer City AZ State 86333 Zip

being duly sworn according to law deposes and says that they are a citizen of the United States more than eighteen years of age and that all of the facts set forth in this affidavit are true and correct according to the best of their knowledge, information and belief.

2. That they are personally acquainted with the mining claim named Wolf # 3
89422 situate in the TURKEY CREEK Mining District,
Yavapai County, Arizona, the location of which is recorded in the office of
the County Recorder of that County in Book 961, Page 675. Notice of
location is posted in Section 31, Township 11 1/2 N, Range 1-E, G&SRB&M.

3. That between the dates of May 7, 84 and May 18, 84
at least one hundred dollars (\$100)
dollars worth of work and improvements were done and performed upon this claim not including
location work.

4. The work and improvements were made by and at the expense of T.M. Johnson et al
owners of the mine for the
purpose of complying with the laws of the United States pertaining to assessments or annual work.

5. Clarence and Grady Garret, T.M. Johnson
were the names of the persons employed by the owner who labored to do the work and improvements.

6. The work and improvements done were dredged about Ten yards
gravel and Road repair.

Dated 24 Aug 84 Signature T.M. Johnson

BOOK 1657 PAGE 49

Subscribed to and sworn before me, a Notary Public, this 25 day of August 1984, by _____

My Commission expires March 15, 1987 Signature Lavern Roman
Notary Public

STATE OF ARIZONA, } I hereby certify that the within instrument was filed and recorded
County of _____ } ss. _____, 19____, at _____ M.
In Docket No. _____, Page _____

Fee No.:
INDEXED
MICROFILMED

RECORDED YAVAPAI COUNTY ARIZONA
Instrument # **29627**
Recorded Official Records
of Yavapai County, Arizona.
AUG 27 '84 - 11 10 AM
at the request of T.M. Johnson
PATSY C. JENNEY, County Recorder Pgs. 1
Deputy Karen Walsen

Fee: \$ 51

When recorded mail to:

RECEIVED
B.L.M. AZ STATE OFFICE
DEC 10 1984
07.45 A.M.
PHOENIX, ARIZONA

AFFIDAVIT OF PERFORMANCE OF ANNUAL WORK

State of Arizona }
County of Yavapai } ss

1. T.M. Johnson et al Name
Box 164 Address
Mayer City AZ State 86333 Zip

being duly sworn according to law deposes and says that they are a citizen of the United States more than eighteen years of age and that all of the facts set forth in this affidavit are true and correct according to the best of their knowledge, information and belief.

2. That they are personally acquainted with the mining claim named wolf # 4
89423 situate in the TURKEY CREEK Mining District,
Yavapai County, Arizona, the location of which is recorded in the office of the County Recorder of that County in Book 961, Page 676. Notice of location is posted in Section 31, Township 11 2 N, Range 1 - E, G&SRB&M.

3. That between the dates of May 7, 84 and May 18, 84 at least one hundred dollars (\$100.00) dollars worth of work and improvements were done and performed upon this claim not including location work.

4. The work and improvements were made by and at the expense of T.M. Johnson et al, owners of the mine for the purpose of complying with the laws of the United States pertaining to assessments or annual work.

5. Clarence and Grady Gierhart, T.M. Johnson were the names of the persons employed by the owner who labored to do the work and improvements.

6. The work and improvements done were shedged about 15 yards gravel and road repairs.

Dated 24 Aug 84 T.M. Johnson Signature
BOOK **1657** PAGE **48**

Subscribed to and sworn before me, a Notary Public, this 25 day of August, 1984, by _____

My Commission expires March 15, 1987 Rafaela Roman Notary Public

STATE OF ARIZONA, } ss. I hereby certify that the within instrument was filed and recorded
 County of _____ 19 ____ at _____ M.
 In Docket No. _____, Pg. _____ of _____

Fee No.: _____
INDEXED
MICROFILMED
 Fee: \$ 5

Instrument # **29630**
 Recorded Official Records
 of Yavapai County, Arizona.
AUG 27 '84 - 11 10 AM
 at the request of J.M. Johnson
 PATSY C. JENNEY, County Recorder Pgs. 1
 Deputy Karen Walsen

When recorded mail to:

AFFIDAVIT OF PERFORMANCE OF ANNUAL WORK

RECORDED
 M. AZ. STATE OFFICE
 DEC 10 1984
 07.45 A.M.
 PHOENIX, ARIZONA

State of Arizona }
 County of Yavapai } ss.

1. Dale and Lorraine Wagner
 Name
Box 365
 Address
Mayer City AZ State 86333 Zip

being duly sworn according to law deposes and says that they are a citizen of the United States more than eighteen years of age and that all of the facts set forth in this affidavit are true and correct according to the best of their knowledge, information and belief.

2. That they are personally acquainted with the mining claim named Wolf # 1
AMC 89420 situate in the TURKEY CREEK Mining District,
Yavapai County, Arizona, the location of which is recorded in the office of
 the County Recorder of that County in Book 961, Page 673. Notice of
 location is posted in Section 31, Township 11 1/2 N, Range 1-E, G&SRB&M.

3. That between the dates of MAY 4, 84 and MAY 7, 84
 at least one hundred dollars (\$100⁰⁰)
 dollars worth of work and improvements were done and performed upon this claim not including
 location work.

4. The work and improvements were made by and at the expense of Dale and
Lorraine Wagner, owners of the mine for the
 purpose of complying with the laws of the United States pertaining to assessments or annual work.

5. Clarence and Garry Garret, T.M. Johnson
 were the names of the persons employed by the owner who labored to do the work and improvements.

6. The work and improvements done were drilled about ten yards
gravel and repair road to claim.

Dated 24 AUG 1984
 BOOK 1657 PAGE 51

J.M. Johnson for Dale Wagner
 Signature

Subscribed to and sworn before me, a Notary Public, this 25 day of August,
 19____, by _____

My Commission Expires March 15, 1987

Lavern Komar
 Notary Public

SEAL

89420

Amended Affidavit of Performance of Annual Work

RUSH

For Years 1976 to 1983

Name of Claims & AMC Numbers:

Wolf#1 (AMC 89420); Wolf#2 (AMC 89421); Wolf#3 (AMC 89422); and
Wolf#4 (AMC 89423).

*no
action
2-28-84
5*

The amendment being filed is an amendment to the affidavits of performance of labor filed for years 1976 to 1983 for the Wolf#1 to Wolf#4 (AMC 89420 to AMC 89423) Association placer claims located April 14th, 1975, and of record April 21, 1975, in Book 961, Pages 673 to 676 in the Office of the Recorder of Yavapai County, Arizona.

The Amendment being filed is that all references to Township 11 North and Range 1 West contained in the affidavits of performance of annual work on file for years 1976 to 1983 are to be amended to read:
Township 11½ North and Range 1 East respectively.

16 Feb. 1984
Date

T.M. Johnson
Owner or Locator:

Betty M. Mahlschlegel
Witness:

RECEIVED
B.L.M. AZ STATE OFFICE
FEB 21 1984
07.45 A.M.
PHOENIX, ARIZONA

BOOK 1608 PAGE 271

RECORDED YAVAPAI COUNTY ARIZONA

Instrument # 5629
Recorded Official Records
of Yavapai County, Arizona.
FEB 16 '84 -3 00 PM

at the request of T.M. Johnson
PATSY C. JENNEY, County Recorder
Deputy Karen Walser

INDEXED


MICROFILMED

RECEIVED
B.L.M. AZ STATE OFFICE

FEB 21 1984

07:45 A.M.
PHOENIX, ARIZONA

1984 FEB 21



RECEIVED
B.L.M. AZ STATE OFFICE

FEB 21 1984

07.45 A.M.
PHOENIX, ARIZONA

89416

UNITED STATES
DEPARTMENT OF THE INTERIOR
BUREAU OF LAND MANAGEMENT

If you find an error on the BLM microfiche concerning your mining claim please let us know so that we can correct it.

MINING CLAIM SERIAL NUMBERS:

AMC 89416; 89417; 89418; & 89419

NAME OF CLAIM(S) ARCO #1; ARCO #2; ARCO #3 & ARCO #4

FILL IN ONLY THE FOLLOWING ITEMS THAT NEED CORRECTING:

1. The Name or Number of the claim(s) _____

updated
J

2. The Name and current mailing address of the owner(s) _____

3. Type of Claim (Lode, Placer, Mill Site or Tunnel Site) PLACER NOT MILL SITE

4. The date of location _____

5. LEGAL DESCRIPTION:

TOWNSHIP RANGE SECTION QUARTER SECTION

6. Other:

HAVE MICROFICHE CORRECTED

RECEIVED
B.L.M. AZ STATE OFFICE
DEC 12 1983
7:45 A.M.
PHOENIX, ARIZONA

89

83

89414

STATE OF ARIZONA, } ss. I hereby certify that the within instrument was filed and recorded
 County of _____, 19____, at _____ M.
 In Docket No. _____, Page _____

Fee No.:

When recorded mail to:

Instrument # **31401**
 Recorded Official Records
 of Yavapai County, Arizona.
SEP 20 '83 - 11 40 AM
 at the request of T.M. Johnson
 PATSY C. JENNEY, County Recorder
 Deputy Karen Walsen

MICROFILMED

Fee: \$

5-

AFFIDAVIT OF PERFORMANCE OF ANNUAL WORK

State of Arizona }
 County of Yavapai } ss

1. T.M. Johnson Name
Box 164 Address
Mayer AZ City 86333 State Zip

being duly sworn according to law deposes and says that they are a citizen of the United States more than eighteen years of age and that all of the facts set forth in this affidavit are true and correct according to the best of their knowledge, information and belief.

That they are personally acquainted with the mining claim named Been Prop # 2 ^{AMC 89414}
 situate in the TURKEY CROOK Mining District,
Yavapai County, Arizona, the location of which is recorded in the office of
 the County Recorder of that County in Book 1320, Page 390-391. Notice of
 location is posted in Section 28, Township 12-N, Range 1-W, G&SRB&M.

That between the dates of APRIL 83 and MAY 83
 at least one hundred dollars (\$100⁰⁰)
 dollars worth of work and improvements were done and performed upon this claim not including
 location work.

The work and improvements were made by and at the expense of T.M. Johnson
 owners of the mine for the
 purpose of complying with the laws of the United States pertaining to assessments or annual work.
Bob Rose et al and share owner

were the names of the persons employed by the owner who labored to do the work and improvements.

The work and improvements done were glued and dredged about 30
yards gravel, Road Repair etc

BOOK 1570 PAGE 356

Dated 18 SEPT 83

T.M. Johnson
 Signature

RECEIVED
 B.L.M. AZ STATE OFFICE

SEAL

Subscribed to and sworn before me, a Notary Public, this 18 day of Sept NOV 9 1983
 1983, by Salmon Homer

07.45 A.M.
 PHOENIX, ARIZONA

My Commission expires _____
 My Commission Expires March 15, 1984

Salmon Homer
 Notary Public

89 23

STATE OF ARIZONA, } ss. I hereby certify that the within instrument was filed and recorded
County of _____, 19____, at _____ M.

Fee No.:

In Docket No. _____, Page _____

RECORDED YAVAPAI COUNTY ARIZONA

Instrument # **31404**
Recorded Official Records
of Yavapai County, Arizona.

SEP 20 '83 - 11 40 AM

at the request of T.M. Johnson
PATSY C. JENNEY, County Recorder
Deputy Karen Walker

MICROFILMED

Fee: \$

5-

When recorded mail to:

AFFIDAVIT OF PERFORMANCE OF ANNUAL WORK

State of Arizona }
County of Yavapai } ss

1. T.M. Johnson, Betty Weidenschlager, Eric Challis
Name
Box 164
Address
Mayer City AZ State 86333 Zip

being duly sworn according to law deposes and says that they are a citizen of the United States more than eighteen years of age and that all of the facts set forth in this affidavit are true and correct according to the best of their knowledge, information and belief.

That they are personally acquainted with the mining claim named SCORCROW #2 ^{AMC 89415V}
situate in the BIG BUCK Mining District,
Yavapai County, Arizona, the location of which is recorded in the office of
the County Recorder of that County in Book 1249, Page 415-416. Notice of
location is posted in Section 5, Township 13-N, Range 1-E, G&SRB&M.

That between the dates of AUG 10 83 and AUG-12 83
at least one hundred dollars (\$100)
dollars worth of work and improvements were done and performed upon this claim not including
location work.

The work and improvements were made by and at the expense of T.M. Johnson et al
owners of the mine for the
purpose of complying with the laws of the United States pertaining to assessments or annual work.
Eric Challis, & other owners

were the names of the persons employed by the owner who labored to do the work and improvements.

The work and improvements done were sampled claim by dry washing
removed gravel for processing.

Dated 18 Sept 83

T.M. Johnson
Signature

1570 359

RECEIVED
B.L.M. AZ STATE OFFICE

NOV 9 1983

SEAL

Subscribed to and sworn before me, a Notary Public, this 18 day of Sept.
1983, by Salvador Roman

07.45 A.M.
PHOENIX, ARIZONA

My Commission expires March 15, 1987

Salvador Roman
Notary Public

83

89416

STATE OF ARIZONA, } ss. I hereby certify that the within instrument was filed and recorded
County of _____, 19____, at _____ M.

Fee No.: bju

In Docket No. _____, Page _____

Instrument # **31396**
Recorded Official Records
of Yavapai County, Arizona.
SEP 20 '83 - 11 40 AM
at the request of T. M. Johnson
PATSY C. JENNEY, County Recorder
Deputy Karen Walker

When recorded mail to:

MICROFILMER

Fee: \$

5-

AFFIDAVIT OF PERFORMANCE OF ANNUAL WORK

State of Arizona }
County of Yavapai } ss

1. T. M. Johnson Name
Box 164 Address
Mayer City AZ State 86333 Zip

being duly sworn according to law deposes and says that they are a citizen of the United States more than eighteen years of age and that all of the facts set forth in this affidavit are true and correct according to the best of their knowledge, information and belief.

That they are personally acquainted with the mining claim named ARCO #1 AMC 89416
situate in the TURKEY CREEK Mining District,
Yavapai County, Arizona, the location of which is recorded in the office of
the County Recorder of that County in Book 959, Page 389. Notice of
location is posted in Section 1, Township 11-N, Range 1-W, G&SRB&M.

That between the dates of JUNE 6 83 and JUNE 20 83
at least one hundred dollars (\$100⁰⁰)
dollars worth of work and improvements were done and performed upon this claim not including
location work.

The work and improvements were made by and at the expense of T. M. Johnson
owners of the mine for the
purpose of complying with the laws of the United States pertaining to assessments or annual work.

Halls Richards, ERIC Dellis and 2 hole owner
were the names of the persons employed by the owner who labored to do the work and improvements.

The work and improvements done were Road Repair, sluiced and dredged
about 20 yards gravel

BOOK 1570 PAGE 351

Dated 18 SEPT 83

T. M. Johnson
Signature

RECEIVED
B.L.M. AZ STATE OFFICE

SEAL

Subscribed to and sworn before me, a Notary Public, this 18 day of Sept
1983, by Salvador Roman

NOV 9 1983

07.45 A.M.

PHOENIX, ARIZONA

My Commission expires
My Commission Expires March 15, 1987

Salvador Roman
Notary Public

83

STATE OF ARIZONA, } ss. I hereby certify that the within instrument was filed and recorded
County of _____, 19____, at _____ M.
In Docket No. _____, Page _____

Fee No.:



Instrument # **31397**
Recorded Official Records
of Yavapai County, Arizona.
SEP 20 '83 - 11 40 AM
at the request of Tim Johnson
PATSY C. JENNEY, County Recorder
Deputy Karen Walser

MICROFILMED

Fee: \$ 5

When recorded mail to:

AFFIDAVIT OF PERFORMANCE OF ANNUAL WORK

State of Arizona }
County of Yavapai } ss.

1. Tim Johnson Name
Box 164 Address
Mayer City AZ State 86333 Zip

being duly sworn according to law deposes and says that they are a citizen of the United States more than eighteen years of age and that all of the facts set forth in this affidavit are true and correct according to the best of their knowledge, information and belief.

That they are personally acquainted with the mining claim named ARCA # 2 ⁸⁹⁴¹⁷
situate in the TURKEY CREEK Mining District,
Yavapai County, Arizona, the location of which is recorded in the office of
the County Recorder of that County in Book 959, Page 390. Notice of
location is posted in Section 1, Township 11-N, Range 1-W, G&SRB&M.

That between the dates of June 6 83 and June 20 83
at least one hundred dollars (\$100.00)
dollars worth of work and improvements were done and performed upon this claim not including
location work.

The work and improvements were made by and at the expense of Tim Johnson
owners of the mine for the
purpose of complying with the laws of the United States pertaining to assessments or annual work.

Hellis Richards, ERIC Challis, and above owner
were the names of the persons employed by the owner who labored to do the work and improvements.

The work and improvements done were Road Repair, sliced and dredged
about 15 yards gravel

BOOK 1570 PAGE 352

Dated 18 Sept 83

Tim Johnson
Signature

RECEIVED
B.L.M. AZ STATE OFFICE

SEAL

Subscribed to and sworn before me, a Notary Public, this 18 day of Sept NOV 9 1983
1983, by Lalynn Komar

My Commission expires _____
My Commission Expires March 15, 1987

Lalynn Komar
Notary Public

07:45 A.M.
PHOENIX, ARIZONA

83

STATE OF ARIZONA, } ss. I hereby certify that the within instrument was filed and recorded
County of _____ 19____, at _____ M.

Fee No.:

In Docket No. _____, Page _____

RECORDED YAVAPAI COUNTY ARIZONA

Instrument # **31398**
Recorded Official Records
of Yavapai County, Arizona.
SEP 20 '83 - 11 40 AM

at the request of T.M. Johnson
PATSY C. JENNEY, County Recorder
Deputy Karen Walser

MICROFILMED

Fee: \$ 5

When recorded mail to:

AFFIDAVIT OF PERFORMANCE OF ANNUAL WORK

State of Arizona }
County of Yavapai } ss

1. T.M. Johnson Name
Box 164 Address
Mayer City AZ State 86333 Zip

being duly sworn according to law deposes and says that they are a citizen of the United States more than eighteen years of age and that all of the facts set forth in this affidavit are true and correct according to the best of their knowledge, information and belief.

That they are personally acquainted with the mining claim named ARCO #3 89418 AMC 89447
situate in the TURKEY CREEK Mining District,
Yavapai County, Arizona, the location of which is recorded in the office of
the County Recorder of that County in Book 959, Page 390. Notice of
location is posted in Section 60, Township 11-N, Range 1-E, G&SRB&M.

That between the dates of June 6 83 and June 20 83
at least one hundred dollars (\$ 100.00)
dollars worth of work and improvements were done and performed upon this claim not including
location work.

The work and improvements were made by and at the expense of T.M. Johnson
owners of the mine for the
purpose of complying with the laws of the United States pertaining to assessments or annual work.

Hollis Richards, Eric Challis, Betty Uchlschlegel
and three owner
were the names of the persons employed by the owner who labored to do the work and improvements.

The work and improvements done were Road Repair - sluiced and dredged
about 10 yds gravel

BOOK 1570 PAGE 353

Dated 18 Sept 83
SEAL

T.M. Johnson
Signature

RECEIVED
B.L.M. AZ STATE OFFICE

Subscribed to and sworn before me, a Notary Public, this 18 day of Sept
1983, by Sallern Roman

NOV 9 1983

07.45 A.M.
PHOENIX, ARIZONA

My Commission expires
My Commission Expires March 15, 1987

Sallern Roman
Notary Public

83

STATE OF ARIZONA, } ss. I hereby certify that the within instrument was filed and recorded
County of _____, 19____, at _____ M.

Fee No.:

In Docket No. _____, Page _____

Instrument # **31399**
 Recorded Official Records
 of Yavapai County, Arizona.
SEP 20 '83 - 11 40 AM
 at the request of T.M. Johnson
 PATSY C. JENNEY, County Recorder
 Deputy Karen Walse

MICROFILMED

Fee: \$ 5-

When recorded mail to:

AFFIDAVIT OF PERFORMANCE OF ANNUAL WORK

State of Arizona }
County of Yavapai } ss

1. T.M. Johnson Name
Box 164 Address
Mayer City AZ State 86333 Zip

being duly sworn according to law deposes and says that they are a citizen of the United States more than eighteen years of age and that all of the facts set forth in this affidavit are true and correct according to the best of their knowledge, information and belief.

That they are personally acquainted with the mining claim named ARC #4 ^{AMC 89419}
 situate in the TURKEY CREEK Mining District,
Yavapai County, Arizona, the location of which is recorded in the office of
 the County Recorder of that County in Book 959, Page 392. Notice of
 location is posted in Section 6, Township 11-N, Range 1-E, G&SRB&M.

That between the dates of JUNE 6 83 and JUNE 20 83
at least one hundred dollars (\$100⁰⁰)
dollars worth of work and improvements were done and performed upon this claim not including
location work.

The work and improvements were made by and at the expense of T.M. Johnson
owners of the mine for the
purpose of complying with the laws of the United States pertaining to assessments or annual work.

Harris Richards, Eric Challis, Ratty Wehlschlagel
and 2 hour owner
were the names of the persons employed by the owner who labored to do the work and improvements.

The work and improvements done were Road Repair, sluiced and
dredged about 15 yards gravel

BOOK 1570 PAGE 354

Dated 18 Sept 83 T.M. Johnson
Signature

RECEIVED
B.L.M. AZ STATE OFFICE

SEAL
Subscribed to and sworn before me, a Notary Public, this 18 day of Sept.
1983, by Lavern Roman

NOV 9 1983
07.45 A.M.
PHOENIX, ARIZONA

My Commission expires _____
Lavern Roman
Notary Public

My Commission Expires March 15, 1987

89

83

89420

STATE OF ARIZONA, } I hereby certify that the within instrument was filed and recorded
 County of _____ } ss. _____, 19____, at _____ M.

In Docket No. _____, Page _____

When recorded mail to:

RECORDED YAVAPAI COUNTY ARIZONA

Instrument # **31392**
 Recorded Official Records
 of Yavapai County, Arizona.

SEP 20 '83 - 11 40 AM

at the request of T.M. Johnson
 PATSY C. JENNEY, County Recorder
 Deputy Karen Walsen

Fee No.:
 bgn
MICROFILMED
 Fee: \$ 5-

AFFIDAVIT OF PERFORMANCE OF ANNUAL WORK

State of Arizona }
 County of YAVAPAI } ss

1. T.M. Johnson et al Name
Box 164 Address
MAYER City AZ State 86333 Zip

being duly sworn according to law deposes and says that they are a citizen of the United States more than eighteen years of age and that all of the facts set forth in this affidavit are true and correct according to the best of their knowledge, information and belief.

That they are personally acquainted with the mining claim named WOLF #1 AMC 89420 ✓
 _____ situate in the TURKEY CREEK Mining District,
YAVAPAI County, Arizona, the location of which is recorded in the office of
 the County Recorder of that County in Book 961, Page 673. Notice of
 location is posted in Section S-31, Township 11-N, Range 1-E, G&SRB&M.

That between the dates of 5-31 MAY 10 83 and MAY 15, 83
 at least one hundred dollars (\$ 100.00)
 dollars worth of work and improvements were done and performed upon this claim not including
 location work.

The work and improvements were made by and at the expense of T.M. JOHNSON
 _____, owners of the mine for the
 purpose of complying with the laws of the United States pertaining to assessments or annual work.

CLARENCE GARRETT, JR GARRET and phone owner

 were the names of the persons employed by the owner who labored to do the work and improvements.

The work and improvements done were Repair Road, sluiced & dredged
about 15 yards above!

_____ 1570 347

Dated 18 Sept 83 _____ Signature

SEAL

Subscribed to and sworn before me, a Notary Public, this 18 day of Sept
 1983, by Salmon Roman

My Commission expires _____
Salmon Roman Notary Public

RECEIVED
 B.L.M. AZ STATE OFFICE
 NOV 9 1983
 07:45 A.M.
 PHOENIX, ARIZONA

My Commission Expires March 15, 1987

83-

STATE OF ARIZONA, } ss. I hereby certify that the within instrument was filed and recorded
County of _____, 19____ at _____ M.

Fee No.:

In Docket No. _____, Page _____

When recorded mail to:



Instrument # **31393**
Recorded Official Records
of Yavapai County, Arizona.
SEP 20 '83 - 11 40 AM
at the request of T.M. Johnson
PATSY C. JENNEY, County Recorder
Deputy Karen Walser

MICROFILMED

Fee: \$

5-

AFFIDAVIT OF PERFORMANCE OF ANNUAL WORK

State of Arizona }
County of YAVAPAI } ss

1. TIM JOHNSON Name
Box 164 Address
MAYER City AZ State 86333 Zip

being duly sworn according to law deposes and says that they are a citizen of the United States more than eighteen years of age and that all of the facts set forth in this affidavit are true and correct according to the best of their knowledge, information and belief.

That they are personally acquainted with the mining claim named Wolf #2 89421 ✓
situate in the TURKEY CREEK Mining District,
YAVAPAI County, Arizona, the location of which is recorded in the office of
the County Recorder of that County in Book 961, Page 674. Notice of
location is posted in Section 31, Township 11-N, Range 1-W, G&SRB&M.

That between the dates of MAY 10 83 and MAY 15 83
at least one hundred dollars (\$100) dollars worth of work and improvements were done and performed upon this claim not including location work.

The work and improvements were made by and at the expense of T.M. JOHNSON, owners of the mine for the purpose of complying with the laws of the United States pertaining to assessments or annual work.

CLAUDE GARRETT - JR GARRETT, 2nd above owner were the names of the persons employed by the owner who labored to do the work and improvements.

The work and improvements done were Road Repair, Slope and dredged about 20 YARDS gravel

BOOK 1570 PAGE 348

Dated 18 Sept 83

T.M. Johnson
Signature

RECEIVED
B.L.M. AZ STATE OFFICE
NOV 9 1983
07:45 A.M.
PHOENIX, ARIZONA

Subscribed to and sworn before me, a Notary Public, this 18 day of Sept 1983, by Lavern Romer

My Commission Expires March 15, 1987

Lavern Romer
Notary Public

83

STATE OF ARIZONA, } ss. I hereby certify that the within instrument was filed and recorded
County of _____, 19____, at _____ M.

Fee No.:

In Docket No. _____, Page _____

When recorded mail to:

RECORDED YAVAPAI COUNTY ARIZONA

Instrument # **31394**
Recorded Official Records
of Yavapai County, Arizona.
SEP 20 '83 - 11 40 AM

at the request of T.M. Johnson
PATSY C. JENNEY, County Recorder
Deputy Karen Walker

MICROFILMED

Fee: \$

5

AFFIDAVIT OF PERFORMANCE OF ANNUAL WORK

State of Arizona }
County of Yavapai } ss

1. T.M. Johnson Name
Box 164 Address
Mayer City AZ State 86333 Zip

being duly sworn according to law deposes and says that they are a citizen of the United States more than eighteen years of age and that all of the facts set forth in this affidavit are true and correct according to the best of their knowledge, information and belief.

That they are personally acquainted with the mining claim named Wolf #3 ^{AMC 89422}

_____ situate in the TERROY CREEK Mining District,
Yavapai County, Arizona, the location of which is recorded in the office of
the County Recorder of that County in Book 961, Page 675. Notice of
location is posted in Section 31, Township 11-N, Range 1-W, G&SRB&M.

That between the dates of May 10 83 and May 15 83
at least one hundred dollars (\$100⁰⁰)
dollars worth of work and improvements were done and performed upon this claim not including
location work.

The work and improvements were made by and at the expense of T.M. Johnson
_____, owners of the mine for the
purpose of complying with the laws of the United States pertaining to assessments or annual work.

CLARENCE GARRETT, JR GARRET & JOHN OWENS

were the names of the persons employed by the owner who labored to do the work and improvements.

The work and improvements done were Road Repair, spaced and doaded
about 30 yards gravel

BOOK 1570 PAGE 349

Dated 18 SEPT 83

SEAL

T.M. Johnson
Signature

RECEIVED
B.L.M. AZ STATE OFFICE

NOV 9 1983

Subscribed to and sworn before me, a Notary Public, this 18 day of Sept 07.45 A.M.
1983, by Lalorne Komar
PHOENIX, ARIZONA

My Commission Expires March 15, 1987

Lalorne Komar
Notary Public

89 83

STATE OF ARIZONA, } ss. I hereby certify that the within instrument was filed and recorded
County of _____, 19____, at _____ M.

Fee No.:

In Docket No. _____, Page _____

Instrument # **31395**
Recorded Official Records
of Yavapai County, Arizona.
SEP 20 '83 - 11 40 AM
at the request of T.M. Johnson
PATSY C. JENNEY, County Recorder
Deputy Karen Walker

MICROFILMED

Fee: \$

5-

When recorded mail to:

AFFIDAVIT OF PERFORMANCE OF ANNUAL WORK

State of Arizona }
County of Yavapai } ss

1. T.M. Johnson Name
Box 164 Address
Meyer City AZ State 86333 Zip

being duly sworn according to law deposes and says that they are a citizen of the United States more than eighteen years of age and that all of the facts set forth in this affidavit are true and correct according to the best of their knowledge, information and belief.

That they are personally acquainted with the mining claim named Wolf #4 AMC 89423
situate in the TURKEY CREEK Mining District,
Yavapai County, Arizona, the location of which is recorded in the office of
the County Recorder of that County in Book 961, Page 676. Notice of
location is posted in Section 31, Township 11-N, Range 1-W, G&SRB&M.

That between the dates of May 10 83 and May 15 83
at least one hundred dollars (\$100.00)
dollars worth of work and improvements were done and performed upon this claim not including
location work.

The work and improvements were made by and at the expense of T.M. Johnson
owners of the mine for the
purpose of complying with the laws of the United States pertaining to assessments or annual work.
CLARENCE GARRETT, JR GARRETT & above owners

were the names of the persons employed by the owner who labored to do the work and improvements.

The work and improvements done were Road Repair, and sluiced id Redge
about 15 yards gravel

Dated 18 Sept 83

T.M. Johnson
Signature

BOOK 1570 PAGE 350

RECEIVED
B.L.M. AZ STATE OFFICE

NOV 9 1983

SEAL

Subscribed to and sworn before me, a Notary Public, this 18 day of Sept
1983, by Lalorne Komar

07.45 A.M.
PHOENIX, ARIZONA

My Commission expires
My Commission Expires March 15, 1987

Lalorne Komar
Notary Public

89414

STATE OF ARIZONA, County of Yavapai

28233

I do hereby certify that the within instrument was filed, and recorded at the request of J.M. Johnson on OCT 4 '82-10 25 AM o'clock 1:57 book 1489 Official Records Page 622

Records of Yavapai County, Arizona. WITNESS my hand and official seal the day and year first above written.

INDEXED MICROFILMED

PATSY C. JENNEY, County Recorder
By J.M. Johnson Deputy



When recorded mail to:

Witness my hand and official seal.

County Recorder

Fee: \$

By J.M. Johnson Deputy Recorder

RECEIVED
B.L.M. AZ STATE OFFICE

5

AFFIDAVIT OF PERFORMANCE OF ANNUAL WORK

State of Arizona }
County of YAVAPAI } ss

07:45 A.M.
PHOENIX, ARIZONA

1. T.M. Johnson, Betty Wohlschlaeger et al
Name
130x164
Address
MAYER City AZ State 86333 Zip

being duly sworn according to law deposes and says that they are a citizen of the United States more than eighteen years of age and that all of the facts set forth in this affidavit are true and correct according to the best of their knowledge, information and belief. AMC 89414

2. That they are personally acquainted with the mining claim named Burns #2 situate in the TURKEY CROSS Mining District, YAVAPAI County, Arizona, the location of which is recorded in the office of the County Recorder of that County in Book 1244, Page 413-414. Notice of location is posted in Section 28, Township 12-N, Range 1-W, G&SRB&M.

3. That between the dates of APRIL 82 and MAY 82 at least Three hundred dollars (\$ 300.00) dollars worth of work and improvements were done and performed upon this claim not including location work.

4. The work and improvements were made by and at the expense of T.M. Johnson et al, owners of the mine for the purpose of complying with the laws of the United States pertaining to assessments or annual work.

5. Hollis Richards, Bob Rose, ERIC MINTON and I have owners were the names of the persons employed by the owner who labored to do the work and improvements.

6. The work and improvements done were Backhoed about 25 yards gravel, sluiced and dredge

Dated 26 SEPT 1982

J.M. Johnson et al
Signature

Subscribed to and sworn before me, a Notary Public, this 29 day of SEPT. SEAT 1982, by T.M. Johnson

My Commission expires 3-7-83

Jim T. Johnson
Notary Public

BOOK 1489 PAGE 622

I do hereby certify that the within instrument was filed and recorded at the request of

J.M. Johnson

OCT 4 '82-10 25 AM

o'clock

book 1489

Official Records Page 618

Records of Yavapai County, Arizona. WITNESS my hand and official seal the day and year first above written.

INDEXED

MICROFILMED

PATSY G. JENNEY County Recorder

By

[Signature]

Deputy



Witness my hand and official seal.

County Recorder

Fee: \$

By

RECEIVED

5

When recorded mail to:

B. L. M. AZ STATE OFFICE

AFFIDAVIT OF PERFORMANCE OF ANNUAL WORK

State of Arizona

County of Yavapai } SS

07:45 A.M.
PHOENIX, ARIZONA

1. T. M. Johnson, Betty Wentschler, Eric Challis
Name
Box 164
Address
Mayer City AZ State 86333 Zip

being duly sworn according to law deposes and says that they are a citizen of the United States more than eighteen years of age and that all of the facts set forth in this affidavit are true and correct according to the best of their knowledge, information and belief.

2. That they are personally acquainted with the mining claim named SCORPION #2
AMC @9415 situate in the Poland Unchar Mining District,
Yavapai County, Arizona, the location of which is recorded in the office of
the County Recorder of that County in Book 1249, Page 415-416. Notice of
location is posted in Section 5, Township 13-N, Range 1-E, G&SRB&M.

3. That between the dates of MAR. 82 and APRIL-82
at least 100 one hundred dollars (\$100⁰⁰)
dollars worth of work and improvements were done and performed upon this claim not including
location work.

4. The work and improvements were made by and at the expense of T.M. Johnson et al
owners of the mine for the
purpose of complying with the laws of the United States pertaining to assessments or annual work.

5. ERIC CHALLIS and above owners
were the names of the persons employed by the owner who labored to do the work and improvements.

6. The work and improvements done were dry washed and stucced about
10 yards gravel.

SEAL

Dated 25 Sept 1982

[Signature] Signature

Subscribed to and sworn before me, a Notary Public, this 25 day of SEPT.

19 82, by T.M. Johnson

My Commission expires 3-7-83

[Signature] Notary Public

BOOK 1489 PAGE 618

I do hereby certify that the within instrument was filed and recorded at the request of

89414
J. M. Johnson

on OCT 4 '82 - 10 25 AM o'clock book 1489 Official Records Page 613
Records of Yavapai County, Arizona. WITNESS my hand and official seal the day and year first above written.

MICROFILMED

PATSY O JENNEY, County Recorder

By

J. M. Johnson

Deputy



INDEXED

When recorded mail to:

Witness my hand and official seal.

County Recorder

Fee: \$

By

Deputy Recorder

AFFIDAVIT OF PERFORMANCE OF ANNUAL WORK

RECEIVED
B.L. M. STATE OFFICE
OCT 14 1982
07:45 A.M.
PHOENIX, ARIZONA

State of Arizona

County of Yavapai } ss

1. J. M. Johnson, Betty Wohl's blood et al
Name
Box 164
Address
Meyer City AZ State 86333 Zip

being duly sworn according to law deposes and says that they are a citizen of the United States more than eighteen years of age and that all of the facts set forth in this affidavit are true and correct according to the best of their knowledge, information and belief.

2. That they are personally acquainted with the mining claim named ARCO #1
AMC 89416 situate in the TERKEY CREEK Mining District,
Yavapai County, Arizona, the location of which is recorded in the office of
the County Recorder of that County in Book 959, Page 389. Notice of
location is posted in Section 1, Township 11-N, Range 1-W, G&SRB&M.

3. That between the dates of April 10, 82 and April 25 - 82
at least 100⁰⁰ one hundred dollars (\$100⁰⁰)
dollars worth of work and improvements were done and performed upon this claim not including
location work.

4. The work and improvements were made by and at the expense of J. M. Johnson
owners of the mine for the
purpose of complying with the laws of the United States pertaining to assessments or annual work.

5. Hellis Richards, Fred Lorette and 2 bare owners
were the names of the persons employed by the owner who labored to do the work and improvements.

6. The work and improvements done were Repair Road, Dredge and
Sluce

Dated 25 Sept 82

J. M. Johnson
Signature

SEALED

Subscribed to and sworn before me, a Notary Public, this 25 day of SEPT,
19 82, by J. M. Johnson

My Commission expires 3-7-83

J. T. Morris
Notary Public

BOOK 1489 PAGE 613

I do hereby certify that the within instrument was filed and recorded at the request of J. M. Johnson on OCT 4 '82-10 25 AM o'clock 1489 book 612 Official Records Page

Records of Yavapai County, Arizona. WITNESS my hand and official seal the day and year first above written.

INDEXED

MICROFILMED

PATSY G. JENNEY, County Recorder

By J. M. Johnson

Deputy



When recorded mail to:

witness my hand and official seal.

County Recorder

Fee: \$

By

Deputy Recorder

AFFIDAVIT OF PERFORMANCE OF ANNUAL WORK

RECEIVED
M. AZ STATE OFFICE
OCT 14 1982
07:45 A.M.
PHOENIX, ARIZONA

State of Arizona

County of Yavapai } ss

1. T. M. Johnson, Betty Wehlschlagel et al
Name
Box 164
Address
Mayer City AZ State 86333 Zip

being duly sworn according to law deposes and says that they are a citizen of the United States more than eighteen years of age and that all of the facts set forth in this affidavit are true and correct according to the best of their knowledge, information and belief.

2. That they are personally acquainted with the mining claim named ARCO #2
AMC 89417 situate in the TURKEY CROOK Mining District,
Yavapai County, Arizona, the location of which is recorded in the office of
the County Recorder of that County in Book 959, Page 390. Notice of
location is posted in Section 1, Township 11-N, Range 1-W, G&SRB&M.

3. That between the dates of April 10, 82 and April 25, 82
at least 100 one hundred dollars (\$ 100.00)
dollars worth of work and improvements were done and performed upon this claim not including
location work.

4. The work and improvements were made by and at the expense of T. M. Johnson et al,
owners of the mine for the
purpose of complying with the laws of the United States pertaining to assessments or annual work.

5. Hellis Richards, Fred Lorette, share owners
were the names of the persons employed by the owner who labored to do the work and improvements.

6. The work and improvements done were Road Repair, dredging
and sluicing.

Dated 25 Sept. 82

J. M. Johnson Signature **SEAL**

Subscribed to and sworn before me, a Notary Public, this 25 day of SEPT.

19 82, by T. M. Johnson

My Commission expires 3-7-83

Jim T. Johnson Notary Public
BOOK **1489** PAGE **612**

I do hereby certify that the within instrument was filed and recorded at the request of J.M. Johnson
on OCT 4 '82-10 25 AM o'clock 1489 book 611 Official Records Page

Records of Yavapai County, Arizona. WITNESS my hand and official seal the day and year first above written.

INDEXED

MICROFILMED

PATSY C. JENNEY, County Recorder

By [Signature] Deputy



When recorded mail to:

Witness my hand and official seal.

County Recorder

Fee: \$ 5

By

Deputy Recorder

AFFIDAVIT OF PERFORMANCE OF ANNUAL WORK

RECEIVED
B.L.M. AZ STATE OFFICE
OCT 14 1982
07:45 A.M.
PHOENIX, ARIZONA

State of Arizona

County of Yavapai } ss

1. T.M. Johnson, Betty Wehlschlaeger et al
Name
Box 164
Address
Mayer City AZ State 86333 Zip

being duly sworn according to law deposes and says that they are a citizen of the United States more than eighteen years of age and that all of the facts set forth in this affidavit are true and correct according to the best of their knowledge, information and belief.

2. That they are personally acquainted with the mining claim named ARCO # 3
AMC 89418 situate in the TURKEY CREEK Mining District,
Yavapai County, Arizona, the location of which is recorded in the office of
the County Recorder of that County in Book 959, Page 391. Notice of
location is posted in Section 6, Township 11-N, Range 1-E, G&SRB&M.

3. That between the dates of APRIL 10, 82 and APRIL 25, 82
at least 100⁰⁰ or one hundred dollars (\$100⁰⁰)
dollars worth of work and improvements were done and performed upon this claim not including
location work.

4. The work and improvements were made by and at the expense of T.M. Johnson et al
owners of the mine for the
purpose of complying with the laws of the United States pertaining to assessments or annual work.

5. Hollis Richards, Fred Lapette, share owners
were the names of the persons employed by the owner who labored to do the work and improvements.

6. The work and improvements done were Road Repair, Dredging, Sluicing

Dated 25 Sept 82

[Signature]
Signature

SEAL

Subscribed to and sworn before me, a Notary Public, this 25 day of SEPT,

19 82, by T.M. Johnson

My Commission expires 3-7-83

[Signature]
Notary Public

BOOK 1489 PAGE 611

I do hereby certify that the within instrument was filed and recorded at the request of J. M. Johnson
on OCT 4 '82-10 25 AM o'clock 1489 book Official Records Page 610
Records of Yavapai County, Arizona. WITNESS my hand and official seal the day and year first above written.

INDEXED

MICROFILMED

PATSY C. JENNEY, County Recorder

By J. M. Johnson Deputy

Deputy



When recorded mail to:

Witness my hand and official seal.

County Recorder

Fee: \$

By _____

Deputy Recorder

RUSH

will call

AFFIDAVIT OF PERFORMANCE OF ANNUAL WORK

State of Arizona

County of Yavapai } ss

1. T. M. Johnson, Betty Weibschloeg et al.
Name

Box 164
Address

Mayer City AZ State 86333 Zip

being duly sworn according to law deposes and says that they are a citizen of the United States more than eighteen years of age and that all of the facts set forth in this affidavit are true and correct according to the best of their knowledge, information and belief.

2. That they are personally acquainted with the mining claim named ARCO #4
AMC 89419 situate in the TURKEY CREEK Mining District,
Yavapai County, Arizona, the location of which is recorded in the office of
the County Recorder of that County in Book 959, Page 392. Notice of
location is posted in Section 6, Township 11-N, Range 1-E, G&SRB&M.

3. That between the dates of APRIL 10 - 82 and APRIL 25 - 82
at least one hundred dollars (\$100.00)
dollars worth of work and improvements were done and performed upon this claim not including
location work.

4. The work and improvements were made by and at the expense of T. M. Johnson et al
owners of the mine for the
purpose of complying with the laws of the United States pertaining to assessments or annual work.

5. Hellis Richards, Fred Lorette and other owners
were the names of the persons employed by the owner who labored to do the work and improvements.

6. The work and improvements done were Road Repair, dredging and
sluicing

BOOK 1489 PAGE 610

Dated 25 SEPT. 1982

J. M. Johnson
Signature

SEAL

Subscribed to and sworn before me, a Notary Public, this 25 day of SEPT.

1982, by T. M. Johnson

My Commission expires 3-7-83

Jim T. Moran
Notary-Public

I do hereby certify that the within instrument was filed and recorded at the request of J.M. Johnson

on OCT 4 '82-10 25 AM o'clock book 1489 Official Records Page 616

Records of Yavapai County, Arizona. WITNESS my hand and official seal the day and year first above written.

INDEXED MICROFILMED

PATSY C. JENNEY, County Recorder -

By [Signature] Deputy



When recorded mail to:

Witness my hand and official seal.

County Recorder

Fee: \$

By

Deputy Recorder

AFFIDAVIT OF PERFORMANCE OF ANNUAL WORK

RECEIVED B.L.M. AZ STATE OFFICE

OCT 14 1982

07:45 A.M. PHOENIX, ARIZONA

State of Arizona

County of Yavapai } SS

1. Tim Johnson, Betty Wobischlagel et al
Name

Box 164
Address

Mayer
City

AZ
State

86333
Zip

being duly sworn according to law deposes and says that they are a citizen of the United States more than eighteen years of age and that all of the facts set forth in this affidavit are true and correct according to the best of their knowledge, information and belief.

2. That they are personally acquainted with the mining claim named Wolf #1
AMC 89420 situate in the TURKEY CREEK Mining District,

Yavapai County, Arizona, the location of which is recorded in the office of the County Recorder of that County in Book 961, Page 673. Notice of location is posted in Section 31, Township 11-N, Range 1-E, G&SRB&M.

3. That between the dates of Feb 82 and APR. 82 at least one hundred dollars (\$100⁰⁰) dollars worth of work and improvements were done and performed upon this claim not including location work.

4. The work and improvements were made by and at the expense of Tim Johnson et al, owners of the mine for the purpose of complying with the laws of the United States pertaining to assessments or annual work.

5. Hollis Richards and other owners were the names of the persons employed by the owner who labored to do the work and improvements.

6. The work and improvements done were Road repair, sluiced & spodge

Dated 25 sept 82

[Signature]
Signature **SEA!**

Subscribed to and sworn before me, a Notary Public, this 25 day of SEPT.

19 82, by T.M. Johnson

My Commission expires 3-7-83

[Signature]
Notary Public **BOOK 1489 PAGE 616**

I do hereby certify that the within instrument was filed and recorded at the request of J. M. Johnson
on OCT. 4 '82 at 10 25 AM o'clock book 1489 Official Records Page 620
Records of Yavapai County, Arizona. WITNESS my hand and official seal the day and year first above written.

INDEXED

MICROFILMED

PATSY C. JENNEY, County Recorder

By [Signature]



When recorded mail to:

County Recorder
By Deputy Recorder

Fee: \$

5'

RECEIVED B.L.M. AZ STATE OFFICE

AFFIDAVIT OF PERFORMANCE OF ANNUAL WORK

State of Arizona }
County of Yavapai } ss

07:45 A.M.
PHOENIX, ARIZONA

1. T.M. Johnson, Betty Adelschlagel et al
Name
Box 164
Address
MAYR AZ 86333
City State Zip

being duly sworn according to law deposes and says that they are a citizen of the United States more than eighteen years of age and that all of the facts set forth in this affidavit are true and correct according to the best of their knowledge, information and belief.

2. That they are personally acquainted with the mining claim named Goodwin #1
AMC 92803 situate in the TURKEY CREEK Mining District,
Yavapai County, Arizona, the location of which is recorded in the office of
the County Recorder of that County in Book 1058, Page 779. Notice of
location is posted in Section 33, Township 12-N, Range 1-W, G&SRB&M.

3. That between the dates of MAY 82 and JULY 82
at least 200 Two hundred dollars (\$200⁰⁰)
dollars worth of work and improvements were done and performed upon this claim not including
location work.

4. The work and improvements were made by and at the expense of T.M. Johnson et al
owners of the mine for the
purpose of complying with the laws of the United States pertaining to assessments or annual work.

5. Hellis Richards, Bob Rose, Bob Cabrini, ERIC MINTEN
and other owners
were the names of the persons employed by the owner who labored to do the work and improvements.

6. The work and improvements done were dredge, sluiced about 25 yards
gravel

SEAL

Dated 25 Sept 1982 [Signature]
Signature

Subscribed to and sworn before me, a Notary Public, this 25 day of SEPT.
19 82, by T.M. Johnson BOOK 1489 PAGE 620

My Commission expires 3-7-83 [Signature]
Notary Public

I do hereby certify that the within instrument was filed and recorded at the request of

J.M. Johnson

on OCT 4 '82-10 25 AM o'clock book 1489 Official Records Page 617

Records of Yavapai County, Arizona. WITNESS my hand and official seal the day and year first above written.

INDEXED MICROFILMED

PATSY C. JENNEY, County Recorder

By [Signature]

Deputy



When recorded mail to:

Witness my hand and official seal

County Recorder

Fee: \$

By

Deputy Recorder

5

AFFIDAVIT OF PERFORMANCE OF ANNUAL WORK

RECEIVED

STATE OFFICE

OCT 14 1982

07:45 A.M.

PHOENIX, ARIZONA

State of Arizona

County of Yavapai } ss

1. Tim Johnson Betty Wehlschlagel et al
Box 164
Meyer AZ 8633

being duly sworn according to law deposes and says that they are a citizen of the United States more than eighteen years of age and that all of the facts set forth in this affidavit are true and correct according to the best of their knowledge, information and belief.

2. That they are personally acquainted with the mining claim named Wolf #2
AMC B9421 situate in the Turkey Creek Mining District,
Yavapai County, Arizona, the location of which is recorded in the office of
the County Recorder of that County in Book 961, Page 674. Notice of
location is posted in Section 31, Township 11-N, Range 1-W, G&SRB&M.

3. That between the dates of Feb 82 and April 82
at least one hundred dollars (\$100.00)
dollars worth of work and improvements were done and performed upon this claim not including
location work.

4. The work and improvements were made by and at the expense of Tim Johnson et al
owners of the mine for the
purpose of complying with the laws of the United States pertaining to assessments or annual work.

5. Hollis Richards and above owners
were the names of the persons employed by the owner who labored to do the work and improvements.

6. The work and improvements done were Road Repair, dredging,
sluicing and backhoe

Dated 25 Sept 82

[Signature] Signature SEAL

Subscribed to and sworn before me, a Notary Public, this 25 day of SEPT-

19 82, by T.M. Johnson

BOOK 1489 PAGE 617

My Commission expires 3-7-82

[Signature] Notary Public

J. M. Johnson

I do hereby certify that the within instrument was filed and recorded at the request of on OCT. 4 '82-10 25 AM o'clock book 1489 Official Records Page 615

Records of Yavapai County, Arizona. WITNESS my hand and official seal the day and year first above written.

INDEXED

MICROFILMED

PATSY C. JENNEY, County Recorder

Deputy



Witness my hand and official seal.

When recorded mail to:

County Recorder

Fee: \$

By

Deputy Recorder

5

AFFIDAVIT OF PERFORMANCE OF ANNUAL WORK

RECEIVED

STATE OFFICE

OCT 14 1982

07:45 A.M.

PHOENIX, ARIZONA

State of Arizona

County of Yavapai } ss

1. T.M. Johnson, Betty Wehlschlagel et al
 Name
Box 164
 Address
Mayer City AZ State 86333 Zip

being duly sworn according to law deposes and says that they are a citizen of the United States more than eighteen years of age and that all of the facts set forth in this affidavit are true and correct according to the best of their knowledge, information and belief.

- 2. That they are personally acquainted with the mining claim named Wolf # 3 AMC 89422 situate in the TURKEY CREEK Mining District, Yavapai County, Arizona, the location of which is recorded in the office of the County Recorder of that County in Book 961, Page 675. Notice of location is posted in Section 31, Township 11-N, Range 1-W, G&SRB&M.
- 3. That between the dates of Feb 82 and APRIL 82 at least 100⁰⁰ one hundred dollars (\$100⁰⁰) dollars worth of work and improvements were done and performed upon this claim not including location work.
- 4. The work and improvements were made by and at the expense of T.M. Johnson et al, owners of the mine for the purpose of complying with the laws of the United States pertaining to assessments or annual work.
- 5. Hullis Richards and share owners were the names of the persons employed by the owner who labored to do the work and improvements.
- 6. The work and improvements done were Road Repair, sluice and dredging.

SEAL

Dated 25 Sept 1982

J M Johnson
Signature

Subscribed to and sworn before me, a Notary Public, this 25 day of SEPT.

19 82, by T.M. Johnson

My Commission expires 3-7-83

Jim T. Morris
Notary Public

BOOK 1489 PAGE 615

I do hereby certify that the within instrument was filed and recorded at the request of J. M. Johnson
on OCT 4 '82-10 25 AM o'clock 1189 book 614 Official Records Page

Records of Yavapai County, Arizona. WITNESS my hand and official seal the day and year first above written.

PATSY C. JENNEY, County Recorder

By [Signature] Deputy



INDEXED

MICROFILMED

When recorded mail to:

Witness my hand and official seal.

County Recorder

Fee: \$

By

Deputy Recorder

5

AFFIDAVIT OF PERFORMANCE OF ANNUAL WORK

RECEIVED BY MAIL STATE OFFICE

OCT 14 1982

07:45 A.M.

PHOENIX, ARIZONA

State of Arizona

County of Yavapai } ss

1. T. M. Johnson, Betty Richards et al
Name

Box 164
Address

MAYER City AZ State 86333 Zip

being duly sworn according to law deposes and says that they are a citizen of the United States more than eighteen years of age and that all of the facts set forth in this affidavit are true and correct according to the best of their knowledge, information and belief.

2. That they are personally acquainted with the mining claim named Wolf #4
89423 situate in the TURKEY CREEK Mining District,
Yavapai County, Arizona, the location of which is recorded in the office of
the County Recorder of that County in Book 961, Page 676. Notice of
location is posted in Section 31, Township 11-N, Range 1-W, G&SRB&M.

3. That between the dates of 8 Feb 82 and APRIL 82
at least one hundred dollars (\$100⁰⁰)
dollars worth of work and improvements were done and performed upon this claim not including
location work.

4. The work and improvements were made by and at the expense of T. M. Johnson et al
owners of the mine for the
purpose of complying with the laws of the United States pertaining to assessments or annual work.

5. Hollis Richards and above owners
were the names of the persons employed by the owner who labored to do the work and improvements.

6. The work and improvements done were Road Repair, Sluice and
dredging

BOOK 1489 PAGE 614

Dated 25 Sept 1982

J. M. Johnson
Signature
SEAL

Subscribed to and sworn before me, a Notary Public, this 25 day of SEPT.

19 82, by T. M. Johnson

My Commission expires 3-7-83

James T. Morris
Notary Public

Bureau of Land Management
Phoenix, AZ.

lead - 89414 - 23

lead - 82212 - 3

13 OCT 82

lead - 92803

updated
ms

Dear Sir:

Enclosed copies of ANNUAL work on claims
listed below for 1982

SCORECROW #2 89416

T.G. #1 82212

Goodwin #1 92803

Bean Bag #2 89414

Bean Bag #1 82213

Wolf GR. 1-2-3-4 89420 - 89421 - 89422 - 89423

ARCO GR. 1-2-3-4 89416 - 89417 - 89418 - 89419

T. M. JOHNSON

Box 164

MAYER, AZ. 86333

RECEIVED
B.L.M. AZ STATE OFFICE
OCT 14 1982
07:45 A.M.
PHOENIX, ARIZONA

file 89414


I do hereby certify that the within instrument was filed and recorded at the request of Jim Johnson on SEP 9 '81-2 35 PM o'clock book 1409 Official Records Page 378

done reg

Records of Yavapai County, Arizona. WITNESS my hand and official seal the day and year first above written.

INDEXED MICROFILMED

PATSY C. JENNEY, County Recorder By [Signature] Deputy



When recorded mail to:

Witness my hand and official seal.

County Recorder

By Deputy Recorder

Fee: \$ 3

AFFIDAVIT OF PERFORMANCE OF ANNUAL WORK

ARIZONA STATE OFFICE BU. LAND MANAGEMENT

State of Arizona

County of YAVAPAI } ss

OCT 26 1981

1. Tim Johnson, Betty Wohlschlaeger et al Name

7:45 A.M. PHOENIX, ARIZONA

Box 16 A Address

WAYER City

AZ. State

86333 Zip

being duly sworn according to law deposes and says that they are a citizen of the United States more than eighteen years of age and that all of the facts set forth in this affidavit are true and correct according to the best of their knowledge, information and belief.

2. That they are personally acquainted with the mining claim named Bean Bag # 2 situate in the TURKEY CREEK Mining District, Yavapai County, Arizona, the location of which is recorded in the office of the County Recorder of that County in Book 1370, Page 390-391. Notice of location is posted in Section 28, Township 12-N, Range 1-W, G&SRB&M.

3. That between the dates of MARCH 81 and APRIL 81 at least 250 Twohundred fifty dollars (\$ 250.00) dollars worth of work and improvements were done and performed upon this claim not including location work.

4. The work and improvements were made by and at the expense of Betty Wohlschlaeger, Marie Johnson, Tim Johnson, owners of the mine for the purpose of complying with the laws of the United States pertaining to assessments or annual work.

5. Hollis Richards, ERIC MINTON and above owners were the names of the persons employed by the owner who labored to do the work and improvements.

6. The work and improvements done were about 20 yds gravel sluiced and dredged.

Dated 9 Sept 1981

[Signature] Signature

BOOK 1409 PAGE 378

Subscribed to and sworn before me, a Notary Public, this 9 day of Sept

19 81, by

My Commission expires My Commission Expires Nov. 27, 1981

Notary Public

I do hereby certify that the within document was filed and recorded at the request of

SEP 9 '81-2 35 PM

Tim Johnson 89415
file
done neg

clock book 1409 Official Records Page 382

Records of Yavapai County, Arizona. WITNESS my hand and official seal the day and year first above written.

PATSY C. JENNEY County Recorder

INDEXED

MICROFILMED

[Signature]
Deputy

When recorded mail to:

Witness my hand and official seal.

By *[Signature]*
County Recorder
Deputy Recorder

Fee: \$

AFFIDAVIT OF PERFORMANCE OF ANNUAL WORK

ARIZONA STATE OFFICE
BU. LAND MANAGEMENT

State of Arizona

County of Yavapai } ss

OCT 26 1981

1. Tim Johnson, Betty Waptschleed, Eric Chelli 9:45 A.M.
Name PHOENIX, ARIZONA
Box 164
Address
MIYOKI City AZ State 86333 Zip

being duly sworn according to law deposes and says that they are a citizen of the United States more than eighteen years of age and that all of the facts set forth in this affidavit are true and correct according to the best of their knowledge, information and belief. AMC 89415

2. That they are personally acquainted with the mining claim named SCOPECROW 2 situate in the Blond Junction Mining District, Yavapai County, Arizona, the location of which is recorded in the office of the County Recorder of that County in Book 1249, Page 415-416. Notice of location is posted in Section 5, Township 13-N, Range 1-E, G&SRB&M.

3. That between the dates of MARCH 81 and APRIL 81 at least one hundred dollars (\$100⁰⁰) dollars worth of work and improvements were done and performed upon this claim not including location work.

4. The work and improvements were made by and at the expense of TIM JOHNSON Betty Waptschleed, owners of the mine for the purpose of complying with the laws of the United States pertaining to assessments or annual work.

5. a have owners
were the names of the persons employed by the owner who labored to do the work and improvements.


6. The work and improvements done were about 10 yards gravel hauled and dry washed.

Dated 9 SEPT 1981 *[Signature]*
Signature

BOOK 1409 PAGE 382

Subscribed to and sworn before me, a Notary Public, this 9 day of Sept, 1981, by _____

My Commission expires My Commission Expires Nov. 27, 1981
Notary Public



file 89416


I do hereby certify that the within instrument was filed and recorded at the request of Lein Johnson
on SEP 9 '81-2 35 PM o'clock 1409 Official Records Page 387 *done rlg*
Records of Yavapai County, Arizona. WITNESS my hand and official seal the day and year first above written.

INDEXED MICROFILMED By Patsy G. Jenney Deputy
PATSY G. JENNEY, County Recorder

When recorded mail to:

Witness my hand and official seal.
By _____
County Recorder
Deputy Recorder

Fee: \$



AFFIDAVIT OF PERFORMANCE OF ANNUAL WORK

ARIZONA STATE OFFICE
BU. LAND M...

State of Arizona }
County of Yavapai } ss

OCT 26 1981

7:45 A.M.
PHOENIX, ARIZONA

1. T. W. Johnson, Betty Wohlschlaed, Mari Johnson
Name
Box 164
Address
Mayer City AZ State 86333 Zip

being duly sworn according to law deposes and says that they are a citizen of the United States more than eighteen years of age and that all of the facts set forth in this affidavit are true and correct according to the best of their knowledge, information and belief. *AMC 89416*

2. That they are personally acquainted with the mining claim named ARCO #1
situate in the TURKEY CREEK Mining District,
Yavapai County, Arizona, the location of which is recorded in the office of
the County Recorder of that County in Book 959, Page 389. Notice of
location is posted in Section 1, Township 11-N, Range 1-W, G&SRB&M.

3. That between the dates of April 81 and June 81
at least one hundred dollars (\$100⁰⁰)
dollars worth of work and improvements were done and performed upon this claim not including
location work.

4. The work and improvements were made by and at the expense of T. W. Johnson et al,
owners of the mine for the
purpose of complying with the laws of the United States pertaining to assessments or annual work.

5. Richard Hallis and above owners
were the names of the persons employed by the owner who labored to do the work and improvements.

6. The work and improvements done were about 10 yards gravel
spread + sluiced plus improvements.

Dated 9 Sept 81 Lein Johnson
Signature

BOOK **1409** PAGE **387**

Subscribed to and sworn before me, a Notary Public, this 9 day of Sept,
1981, by _____

My Commission expires My Commission Expires Nov 27
Notary Public



file 89417

Jim Johnson

I do hereby certify that the within instrument was filed and recorded at the request of on SEP 9 81-2 35 PM o'clock book 1409 Official Records Page 388 Records of Yavapai County, Arizona. WITNESS my hand and official seal the day and year first above written.


PATSY C. JENNEY, County Recorder By Katherine Aguilar Deputy

done reg

INDEXED

MICROFILMED

When recorded mail to:



Fee: \$

AFFIDAVIT OF PERFORMANCE OF ANNUAL WORK

ARIZONA STATE OFFICE BU. LAND MANAGEMENT

State of Arizona

County of Yavapai } ss

OCT 26 1981

7:45 A.M. PHOENIX, ARIZONA

1. T.M. Johnson et al

Name

Box 164

Address

Mayer

City

AZ

State

826 333

Zip

being duly sworn according to law deposes and says that they are a citizen of the United States more than eighteen years of age and that all of the facts set forth in this affidavit are true and correct according to the best of their knowledge, information and belief. AMC 89417

2. That they are personally acquainted with the mining claim named ARCO # 2

situate in the TURBOY CREEK Mining District,

Yavapai County, Arizona, the location of which is recorded in the office of the County Recorder of that County in Book 959, Page 390. Notice of location is posted in Section 1, Township 11-N, Range 1-W, G&SRB&M.

3. That between the dates of April 81 and June 81

at least one hundred dollars (\$100) dollars worth of work and improvements were done and performed upon this claim not including location work.

4. The work and improvements were made by and at the expense of T.M. Johnson et al

owners of the mine for the purpose of complying with the laws of the United States pertaining to assessments or annual work.

5. Richard Hollis and 2 bare owners

were the names of the persons employed by the owner who labored to do the work and improvements.

6. The work and improvements done were about 10 yards gravel

spaced and improvements Road etc.

Dated 9 Sept 81

Signature

BOOK 1409 PAGE 388

Subscribed to and sworn before me, a Notary Public, this 9 day of Sept

19 81, by

My Commission expires My Commission Expires Nov 27 1981

Notary Public

file 89418

STATE OF ARIZONA, County of Yavapai—ss 31468

I do hereby certify that the within instrument was filed and recorded at the request of
on SEP 9 '81-2 35 PM o'clock book 1409 Official Records Page 389
Records of Yavapai County, Arizona. WITNESS my hand and official seal the day and year first above written.

Jim Johnson
done reg

INDEXED MICROFILMED

By KATHRYN C. JENNEY, County Recorder
Kathryn Jenney Deputy

When recorded mail to:

By _____ County Recorder
_____ Deputy Recorder

Fee: \$

AFFIDAVIT OF PERFORMANCE OF ANNUAL WORK

State of Arizona }
County of Yavapai } ss

ARIZONA STATE OFFICE
BU. LAND MANAGEMENT

OCT 26 1981

7:45 A.M.
PHOENIX, ARIZONA

1. T.M. Johnson et al Name
Box 164 Address
Mayer City AZ State 86333 Zip

being duly sworn according to law deposes and says that they are a citizen of the United States more than eighteen years of age and that all of the facts set forth in this affidavit are true and correct according to the best of their knowledge, information and belief. AMC 89418

2. That they are personally acquainted with the mining claim named ARCC # 3
situate in the TURKEY CREEK Mining District,
Yavapai County, Arizona, the location of which is recorded in the office of
the County Recorder of that County in Book 959, Page 391. Notice of
location is posted in Section 6, Township 11-N, Range 1-E, G&SRB&M.

3. That between the dates of April 81 and June 81
at least one hundred dollars (\$100) dollars worth of work and improvements were done and performed upon this claim not including location work.

4. The work and improvements were made by and at the expense of T.M. Johnson et al
owners of the mine for the purpose of complying with the laws of the United States pertaining to assessments or annual work.

5. Richard Hollis and 2 bare owners
were the names of the persons employed by the owner who labored to do the work and improvements.

6. The work and improvements done were about 10 yards gravel
sluiced and dredged + improvements


Dated 9 Sept. 81

Signature

BOOK 1409 PAGE 389

Subscribed to and sworn before me, a Notary Public, this 9 day of Sept 1981, by _____

My Commission expires _____ My Commission Expires Nov 1981 Notary Public



I do hereby certify that the within instrument was filed and recorded at the request of

Jim Johnson

on SEP 9 '81-2 35 PM

o'clock book 1409

Official Records Page 390

Records of Yavapai County, Arizona. WITNESS my hand and official seal the day and year first above written.

INDEXED

MICROFILMED

PATSY C. JENNEY, County Recorder

By [Signature] Deputy

done reg

When recorded mail to:

Witness my hand and official seal.



County Recorder

Fee: \$

By

Deputy Recorder

AFFIDAVIT OF PERFORMANCE OF ANNUAL WORK

State of Arizona

County of Yavapai } ss

ARIZONA STATE OFFICE
BU. LAND MAINT

OCT 26 1981

1. Jim Johnson et al

Name

Box 164

Address

7:45 A.M
PHOENIX, ARIZONA

Mayer

City

AZ

State

86333

Zip

being duly sworn according to law deposes and says that they are a citizen of the United States more than eighteen years of age and that all of the facts set forth in this affidavit are true and correct according to the best of their knowledge, information and belief. ARC 89419

2. That they are personally acquainted with the mining claim named ARCO #4

situate in the TURKEY CREEK Mining District,

Yavapai County, Arizona, the location of which is recorded in the office of

the County Recorder of that County in Book 959, Page 392. Notice of

location is posted in Section 6, Township 11-N, Range 1-E, G&SRB&M.

3. That between the dates of APRIL 81 and JUNE 81

at least one hundred dollars (\$100⁰⁰)

dollars worth of work and improvements were done and performed upon this claim not including

location work.

4. The work and improvements were made by and at the expense of Jim Johnson et al

, owners of the mine for the

purpose of complying with the laws of the United States pertaining to assessments or annual work.

5. Richard Hallis and 2 above owners

were the names of the persons employed by the owner who labored to do the work and improvements.

6. The work and improvements done were about 100 yds gravel/staked

and dredged

Dated 9 Sept 81

[Signature] Signature


BOOK 1409 PAGE 390

Subscribed to and sworn before me, a Notary Public, this 9 day of SEPT

19 81, by _____

My Commission expires My Commission Expires Nov. 27, 1981

Notary Public



1163

file 89420

I do hereby certify that the within instrument was filed and recorded at the request of

Lein Johnson

on SEP 9 81-2 35 PM o'clock book 1409 Official Records Page 384

Records of Yavapai County, Arizona. WITNESS my hand and official seal the day and year first above written.

MICROFILMED

PATSY C. JENNEY, County Recorder

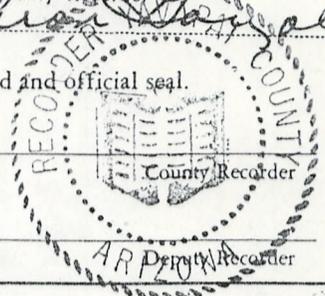
By [Signature] Deputy

done Neg

INDEXED

When recorded mail to:

Witness my hand and official seal.



Fee: \$

AFFIDAVIT OF PERFORMANCE OF ANNUAL WORK

ARIZONA STATE OFFICE BU. LAND MANAGEMENT

State of Arizona

County of Yavapai

ss

OCT 26 1981

1. Tim Johnson, Betty Wolschlag, Marie Johnson Name
Box 164 Address
Mayer City AZ 86323

being duly sworn according to law deposes and says that they are a citizen of the United States more than eighteen years of age and that all of the facts set forth in this affidavit are true and correct according to the best of their knowledge, information and belief.

2. That they are personally acquainted with the mining claim named WOLF #1 TURKEY CREEK & WOLF situate in the Yavapai Mining District, Yavapai County, Arizona, the location of which is recorded in the office of the County Recorder of that County in Book 961, Page 673. Notice of location is posted in Section 31, Township 11-N, Range 1-E, G&SRB&M.

3. That between the dates of APRIL 81 and JUNE 81 at least ONE hundred dollars (\$100) dollars worth of work and improvements were done and performed upon this claim not including location work.

4. The work and improvements were made by and at the expense of TIM JOHNSON et al, owners of the mine for the purpose of complying with the laws of the United States pertaining to assessments or annual work.

5. Hallis Richards and above owners were the names of the persons employed by the owner who labored to do the work and improvements.

6. The work and improvements done were REMOVED ABOUT 10 YARDS GROUP SLICED AND DREDGED.

Dated 9 Sept 81

[Signature] Signature

BOOK 1409 PAGE 384

Subscribed to and sworn before me, a Notary Public, this 9 day of Sept

19 81, by

My Commission expires My Commission Expires Nov. 27, 1981

Notary Public

file 89421

I do hereby certify that the within instrument was filed and recorded at the request of Jim Johnson
on SEP 9 '81-2 35 PM o'clock book 1409 Official Records Page 383
Records of Yavapai County, Arizona. WITNESS my hand and official seal the day and year first above written.

INDEXED

MICROFILMED

PATSY C. FENNEY, County Recorder
By Kathleen Sawyer, Deputy

done reg

When recorded mail to:

By _____
County Recorder
Deputy Recorder

Fee: \$

AFFIDAVIT OF PERFORMANCE OF ANNUAL WORK

ARIZONA STATE OFFICE
BU. LAND MANAGEMENT

State of Arizona }
County of Yavapai } ss

OCT 26 1981

7:45 A.M.
PHOENIX, ARIZONA

1. TIM JOHNSON et al Name
Box 164 Address
Mayer City AZ State 86333 Zip

being duly sworn according to law deposes and says that they are a citizen of the United States more than eighteen years of age and that all of the facts set forth in this affidavit are true and correct according to the best of their knowledge, information and belief.

2. That they are personally acquainted with the mining claim named Wolf #2
situate in the TURKEY-WOLF Mining District,
Yavapai County, Arizona, the location of which is recorded in the office of
the County Recorder of that County in Book 961, Page 674. Notice of
location is posted in Section 31, Township 11-N, Range 1-W, G&SRB&M.

3. That between the dates of April 81 and June 81
at least one hundred dollars (\$100) dollars worth of work and improvements were done and performed upon this claim not including location work.

4. The work and improvements were made by and at the expense of T. M. JOHNSON et al, owners of the mine for the purpose of complying with the laws of the United States pertaining to assessments or annual work.

5. Harris Richards and 2 have owners
were the names of the persons employed by the owner who labored to do the work and improvements.

6. The work and improvements done were about 10 yards gravel
spiced and dredged.

Dated 9 Sept 81

Jim Johnson
Signature

BOOK **1409** PAGE **383**

Subscribed to and sworn before me, a Notary Public, this 9 day of Sept, 1981, by _____

My Commission expires My Commission Expires Nov. 27, 1981

Notary Public

file 89422

I do hereby certify that the within instrument was filed and recorded at the request of Jim Johnson

on SEP 9 '81-2 35 PM o'clock book 1409 Official Records Page 385


Records of Yavapai County, Arizona. WITNESS my hand and official seal the day and year first above written.

*done
rlg*

INDEXED **MICROFILMED**

PATSY O. JEMNEY County Recorder
By Kathleen Gander, Deputy

Witness my hand and official seal.



Fee: \$

When recorded mail to:

AFFIDAVIT OF PERFORMANCE OF ANNUAL WORK

State of Arizona

County of Yavapai } ss

ARIZONA STATE OFFICE
BU. LAND MANAGEMENT

OCT 26 1981

1. T.M. Johnson et al Name
Box 164 Address
Mayer City AZ State 86333 Zip
7:45 A.M.
PHOENIX, ARIZONA

being duly sworn according to law deposes and says that they are a citizen of the United States more than eighteen years of age and that all of the facts set forth in this affidavit are true and correct according to the best of their knowledge, information and belief.

2. That they are personally acquainted with the mining claim named wolf #3 AMC 89422
situate in the TURKEY-WOLF Mining District,
Yavapai County, Arizona, the location of which is recorded in the office of
the County Recorder of that County in Book 961, Page 675. Notice of
location is posted in Section 31, Township 11-N, Range 1-W, G&SRB&M.

3. That between the dates of April 81 and June 81
at least one hundred dollars (\$100⁰⁰)
dollars worth of work and improvements were done and performed upon this claim not including
location work.

4. The work and improvements were made by and at the expense of Tim Johnson et al
owners of the mine for the
purpose of complying with the laws of the United States pertaining to assessments or annual work.

5. Hollis Richards and above owners
were the names of the persons employed by the owner who labored to do the work and improvements.

6. The work and improvements done were about 20 yards square
spaded & sticed.

Dated 9 Sept 1981

Jim Johnson
Signature

BOOK **1409** PAGE **385**

Subscribed to and sworn before me, a Notary Public, this 9 day of Sept,
1981, by _____

My Commission expires _____ My Commission Expires Nov. 27, 1981

[Signature]
Notary Public

file 89423

done reg

STATE OF ARIZONA, County of Yavapai—ss 31465

I do hereby certify that the within instrument was filed and recorded at the request of Jim Johnson on SEP 9 '81-2 35 PM o'clock 1409 book 386 Official Records Page

Records of Yavapai County, Arizona. WITNESS my hand and official seal the day and year first above written.

INDEXED MICROFILMED

PATSY G. JENNEY County Recorder By Richard H. ... Deputy

When recorded mail to:

By _____ County Recorder _____ Deputy Recorder

Fee: \$

AFFIDAVIT OF PERFORMANCE OF ANNUAL WORK

ARIZONA STATE OFFICE
BU. LAND MANAGEMENT

State of Arizona }
County of Yavapai } ss

OCT 26 1981

1. Tim Johnson et al Name 7:45 A.M.
Box 164 Address PHOENIX, ARIZONA
WYOMING City AZ State 86333 Zip

being duly sworn according to law deposes and says that they are a citizen of the United States more than eighteen years of age and that all of the facts set forth in this affidavit are true and correct according to the best of their knowledge, information and belief. AMC- 89423

2. That they are personally acquainted with the mining claim named Wolf # 4 situate in the PERKEY-WOLF Mining District, Yavapai County, Arizona, the location of which is recorded in the office of the County Recorder of that County in Book 961, Page 676. Notice of location is posted in Section 31, Township 11-N, Range 1-W, G&SRB&M.

3. That between the dates of APRIL 81 and JUNE 81 at least one hundred dollars (\$100.00) dollars worth of work and improvements were done and performed upon this claim not including location work.

4. The work and improvements were made by and at the expense of Tim Johnson et al, owners of the mine for the purpose of complying with the laws of the United States pertaining to assessments or annual work.

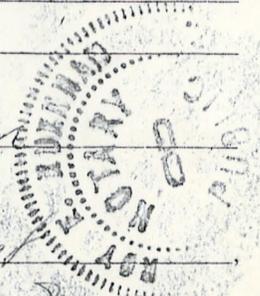
5. Richard Hollis and above owners were the names of the persons employed by the owner who labored to do the work and improvements.

6. The work and improvements done were about 15 yards gravel sluiced + dredged

Dated 9 Sept 81

BOOK **1409** PAGE **386**

Jim Johnson
Signature



Subscribed to and sworn before me, a Notary Public, this 9 day of Sept, 1981, by _____

My Commission expires My Commission Expires Nov 27 81 Notary Public

I do hereby certify that the within instrument was filed and recorded at the request

T.M. Johnson

on AUG 28 80 - 9 10 AM

o'clock Book 1320 Official Records Page 387

Records of Yavapai County, Arizona. WITNESS my hand and official seal the day and year first above written.

PATSY C. JENNEY, County Recorder

By [Signature] Deputy

Storage 1122

witness my hand and official seal.



Fee: \$

When recorded mail to:

AFFIDAVIT OF PERFORMANCE OF ANNUAL WORK

State of Arizona

ARIZONA STATE OFFICE
BU. LAND MANAGEMENT

County of Yavapai } ss

SEP 17 1980

1. T.M. Johnson

Name

7:45 A.M.
PHOENIX, ARIZONA

Box 164

Address

Mayer

City

AZ

State

86333

Zip

being duly sworn according to law deposes and says that they are a citizen of the United States more than eighteen years of age and that all of the facts set forth in this affidavit are true and correct according to the best of their knowledge, information and belief.

2. That they are personally acquainted with the mining claim named Wolf #1-2-3-4

situate in the TURKEY CREEK Mining District,

Yavapai

County, Arizona, the location of which is recorded in the office of

the County Recorder of that County in Book 961, Page 673-676. Notice of

location is posted in Section 31, Township 11-N, Range 1-E, G&SRB&M.

3. That between the dates of APRIL 1980 and MAY 1980

at least 400 Four hundred (\$400) dollars worth of work and improvements were done and performed upon this claim not including location work.

4. The work and improvements were made by and at the expense of T.M. Johnson

Bettie W. Schlegel, MERIE JOHNSON, owners of the mine for the purpose of complying with the laws of the United States pertaining to assessments or annual work.

5. Bill Thompson, Wakefield, Fred Loretto

were the names of the persons employed by the owner who labored to do the work and improvements.

6. The work and improvements done were Done and repaired roads

and excavated about 75 yards gravel.

Dated 28th 1980


[Signature] Signature

Subscribed to and sworn before me, a Notary Public, this 28th day of August,

1980 by T.M. Johnson

My Commission expires July 19 1982

[Signature] Notary Public



BOOK 1320 PAGE 387

wpd 2 rch - 10-13-81 gr

I do hereby certify that the within instrument was filed and recorded at the request of J. M. Johnson

AUG 28 '80 - 9 10 AM o'clock Book 1320 Official Records Page 383


Records of Yavapai County, Arizona. WITNESS my hand and official seal the day and year first above written.

PATSY C. JENNEY, County Recorder

By [Signature] Deputy

When recorded mail to:

Bx 164
Mayer



Fee: \$

3-

AFFIDAVIT OF PERFORMANCE OF ANNUAL WORK

State of Arizona

County of Yavapai } ss

ARIZONA STATE OFFICE
BU. LAND MANAGEMENT

SEP 17 1980

1. T. M. Johnson

Name

7:45 A.M.

PHOENIX, ARIZONA

Bx 164

Address

1124 PR

City

AZ

State

86333

Zip

being duly sworn according to law deposes and says that they are a citizen of the United States more than eighteen years of age and that all of the facts set forth in this affidavit are true and correct according to the best of their knowledge, information and belief.

2. That they are personally acquainted with the mining claim named ARCO GR 1-2-3-4

situate in the TURKEY CREEK Mining District,

Yavapai County, Arizona, the location of which is recorded in the office of the County Recorder of that County in Book 959, Page 389-392. Notice of location is posted in Section 1, Township 11-N, Range 1-W, G&SRB&M.

3. That between the dates of APRIL 1980 and MAY 1986

at least 400 Four hundred (\$400) dollars worth of work and improvements were done and performed upon this claim not including location work.

4. The work and improvements were made by and at the expense of T. M. Johnson

Bett U. Hirschland Marie Johnson, owners of the mine for the purpose of complying with the laws of the United States pertaining to assessments or annual work.

5. Bill Thompson - Sid Bennett - W. Wakefield

were the names of the persons employed by the owner who labored to do the work and improvements.

6. The work and improvements done were Dozed & repaired road from

floods, excavated about 100 yards gravel,

Dated 28 Aug 1980

[Signature]
Signature

Subscribed to and sworn before me, a Notary Public, this 28th day of August

1980 by T. M. Johnson

My Commission expires

July 19, 1987

[Signature]
Notary Public

BOOK 1320 PAGE 383

STATE OF ARIZONA, County of Yavapai—ss 28309

I do hereby certify that the within instrument was filed and recorded at the request of T M Johnson on SEP 14 79 - 12 30 PM o'clock Book 1244 Official Records Page 231 Records of Yavapai County, Arizona. WITNESS my hand and official seal the day and year first above written.

INDEXED

PATSY C. JENNEY, County Recorder
By Dorothy W. Gupper Deputy

RECEIVED

When recorded mail to:

B.L.M. AZ STATE OFFICE

OCT 17 1979

10:00 A.M.

PHOENIX, ARIZONA

Witness my hand and official seal.



Fee: \$

3-

AFFIDAVIT OF PERFORMANCE OF ANNUAL WORK

State of Arizona

County of YAVAPAI } ss

1. T. M. Johnson Name
Box 164 Address
UDY-CR City AZ State 86337 Zip

being duly sworn according to law deposes and says that they are a citizen of the United States more than eighteen years of age and that all of the facts set forth in this affidavit are true and correct according to the best of their knowledge, information and belief.

2. That they are personally acquainted with the mining claim named Wolf Creek 1-2-5-1 situate in the TURKEY CREEK Mining District, Yavapai County, Arizona, the location of which is recorded in the office of the County Recorder of that County in Book 961, Page 675. Notice of location is posted in Section 31, Township 11-N, Range 1-E, G&SRB&M.

3. That between the dates of July and Aug 1979 at least 2100 (\$ 2100) dollars worth of work and improvements were done and performed upon this claim not including location work.

4. The work and improvements were made by and at the expense of T. M. Johnson, Ruth Allen Bill Peterson, owners of the mine for the purpose of complying with the laws of the United States pertaining to assessments or annual work.

5. T. M. Johnson, Bill Peterson, Ruth Allen were the names of the persons employed by the owner who labored to do the work and improvements.

6. The work and improvements done were Repair Road from 1-1-11 to chains, marked 2000 ft. & Road, use of Laser.

RECEIVED
B. L. M. AZ STATE OFFICE
OCT 18 1979
10:00 A.M.
PHOENIX, ARIZONA

Dated 9/13/79 3009 1244 PAGE 231 [Signature] Signature

Subscribed to and sworn before me, a Notary Public, this 14th day of September 1979, by T. M. Johnson

My Commission expires My Commission Expires Dec 1980 Ruth Allen Notary Public

STATE OF ARIZONA, County of Yavapai—ss **28310**

I do hereby certify that the within instrument was filed and recorded at the request of T M Johnson
on SEP 14 1979 - 1:30 PM o'clock Book 1244 Official Records Page 232
Records of Yavapai County, Arizona. WITNESS my hand and official seal the day and year first above written.

INDEXED

RECEIVED

PATSY C. JENNEY, County Recorder
By Dorothy Clapper Deputy

When recorded mail to: **B.L.M. AZ STATE OFFICE**
OCT 17 1979
10:00 A.M.
PHOENIX, ARIZONA

Witness my hand and official seal,

County Recorder
By _____ Deputy Recorder

Fee: \$ 31

AFFIDAVIT OF PERFORMANCE OF ANNUAL WORK

State of Arizona }
County of YAVAPAI } ss

1. T. M. Johnson
Name
Box 1601
Address
MAPYON City AZ State 86333 Zip

being duly sworn according to law deposes and says that they are a citizen of the United States more than eighteen years of age and that all of the facts set forth in this affidavit are true and correct according to the best of their knowledge, information and belief.

2. That they are personally acquainted with the mining claim named ARICOP 1-2-3-4
situate in the PUPKON SKOOL Mining District,
YAVAPAI County, Arizona, the location of which is recorded in the office of
the County Recorder of that County in Book 959, Page 389. Notice of
location is posted in Section 1, Township 1-4, Range 1-11, G&SRB&M.

3. That between the dates of July and AUG 1979
at least 500 (\$ 500)
dollars worth of work and improvements were done and performed upon this claim not including
location work.

4. The work and improvements were made by and at the expense of T. M. Johnson
Bill Hillbush, Bill Peterson, owners of the mine for the
purpose of complying with the laws of the United States pertaining to assessments or annual work.

5. T. M. Johnson, Bill Peterson, Marjorie Hill, Bill Hillbush
were the names of the persons employed by the owner who labored to do the work and improvements.

6. The work and improvements done were Repair road to claims
worked 70 yards gravel stream

Dated 9/13/79 BOOK 1244 PAGE 232

[Signature]
Signature
Notary Public

Subscribed to and sworn before me, a Notary Public, this 14th day of September
19 79, by T. M. Johnson

My Commission expires _____ My Commission Expires Dec. 15, 1980
Notary Public

RECEIVED
B. L. M. AZ STATE OFFICE

OCT 22 1979

10:00 A.M.
PHOENIX, ARIZONA

PHOENIX, ARIZONA

NOTICE!!

These documents have been scanned!

Do not place un-scanned documents beneath this notice!

Do not remove this notice from this file!

GPO Jacket No. 560-102
Print Order 61549
Rise Business Services, LLC
Job=AZ15 9/11/2019



Box Number= AZ15236



Claim Begin-End: AMC089414-AMC089423

5 Miscellaneous



AZ15236-3

AMC087936-AMC093366

**NO
DOCUMENTS
FOUND**

NO DOCUMENTS FOUND
NO DOCUMENTS FOUND

NOTICE!!

These documents have been scanned!

Do not place un-scanned documents beneath this notice!

Do not remove this notice from this file!

GPO Jacket No. 560-102
Print Order 61549
Rise Business Services, LLC
Job=AZ15 9/11/2019



Box Number= AZ15236



Claim Begin-End: AMC089414-AMC089423

6 Location Notices-Amendments and Supporting Documents



AZ15236-3 AMC087936-AMC093366

I do hereby certify that the within instrument was filed and recorded at the request of

on APR 10 '81 - 11 55 AM o'clock book 1373 Official Records Page 48-481
Records of Yavapai County, Arizona. WITNESS my hand and official seal the day and year first above written.

PATSY C. JENNEY, County Recorder

By Patsy Jenney

Deputy

MAY 29 1981
7:45 A.M.
PHOENIX, ARIZONA

When recorded mail to:

T.M. JOHNSON
Box 164
MAYER AZ. 86333

Witness my hand and official seal.

County Recorder

By

Deputy Recorder

Fee: \$

35

NOTICE OF MINING CLAIM LOCATION

- 1. Location Amendment Relocation
- 2. Placer Lode Millsite Tunnelsite

3. The name and address of the Locator is

T.M. JOHNSON et al

Name

Box 164

Address

MAYER

City

AZ.

State

86333

Zip

4. The name of the claim is BEAN BAG #2 A.M.C. 89414

5. The date of the location is 1 SEPT 1979

6. The claim is 3000 feet long and 600 feet wide. The distance from the Location monument to each end of the claim is 3000 feet in a N-S direction and 600 feet in a E-W direction.

7. The general course of the claim is from the N to the S

8. The location of the claim is in Section 28, Township 12-N, Range 1-W
G&SRB&M, TURKEY CREEK Mining District, YAVAPAI County, Arizona.

9. If amending or relocating, the previous claim name was BEAN BAG #2
recorded in Docket 413-414, Book 1249,
TURKEY CREEK Mining District, YAVAPAI County, Arizona.

10. The location of the claim with reference to a natural object or permanent monument is AT

AT CROSSING OF TURKEY CREEK AT GRADWIN EXTENDING
S PARALLEL TO FOREST ROAD 52

AMENDING FOR CLEARER LOCATION, CLAIM SITUATED
IN NW 1/4, SW 1/4 SECT. 28, T-12N, R-1W
RXOWN VEINS OF ROCK (LIDES) CROSS THIS CLAIM AND
NOT PRUDENTLY TO MINE.

Date 9 April 81

BOOK 1373 PAGE 481

T.M. Johnson et al
Signature

MAP OF MINING CLAIM LOCATION

MAY 29 1981

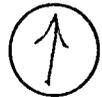
7:45 A.M.
PHOENIX, ARIZONA

- The name of the claim is Beaver Bag # 2
- The W corner of the claim is 3000⁵⁰ feet in a W direction to a survey monument or permanent natural object described as Goodwin
TURKEY CREEK CROSSING
- The type of location monument is Rock & Post
The type of corner and end monuments are Rock
- The bearing and distance between the corners of the claim are beginning at the W corner of the claim, 3000 feet in a S direction to the SW corner, then 600 feet in a E direction to the SE corner, then 3000 feet in a N direction to the NE corner, then 600 feet in a W direction to the point of beginning.

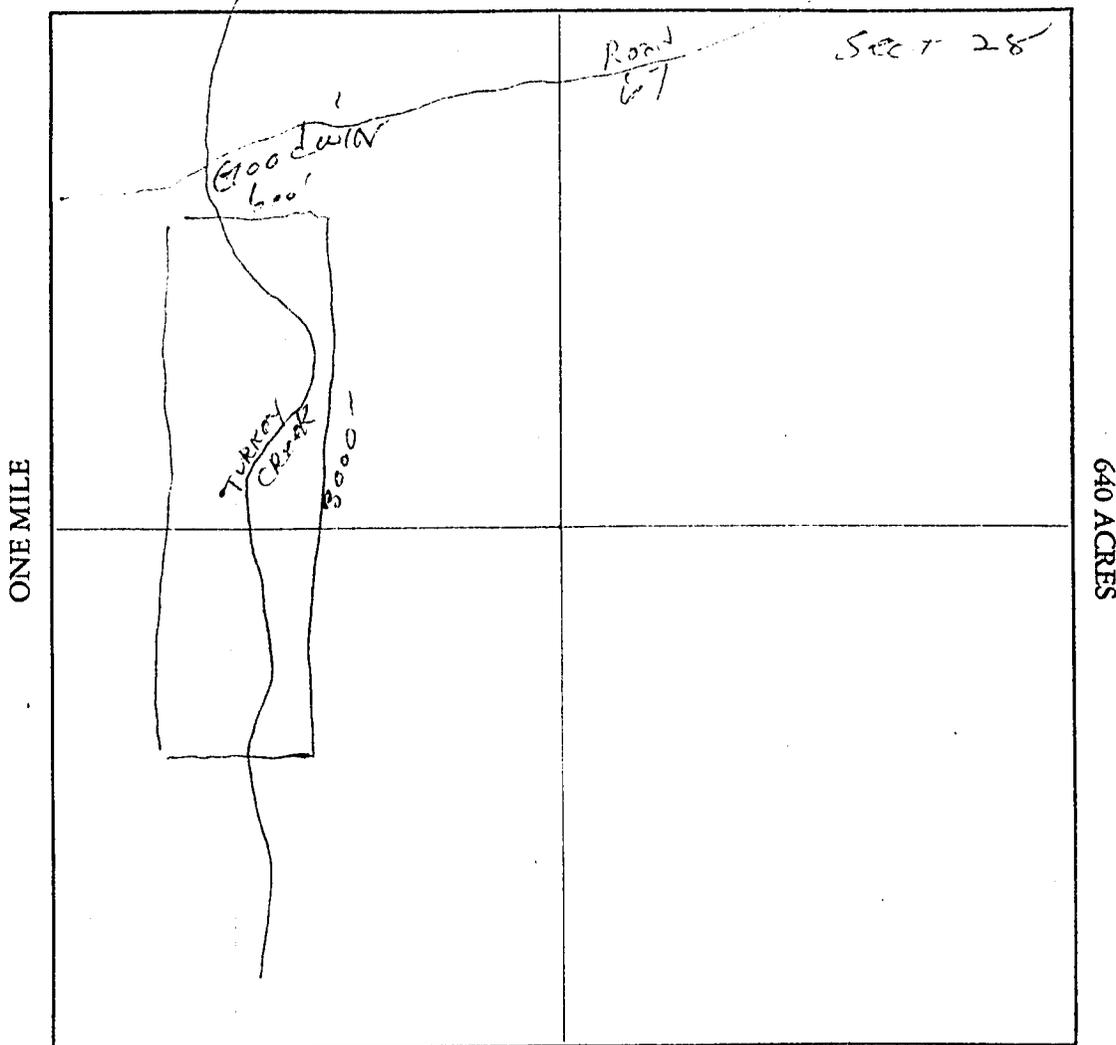
MAP

One inch = One thousand feet

North Arrow



ONE MILE



Section 28 Range 1-11 Township 12-N, G&SRB&M

Date 9 April 81

BOOK **1373** PAGE **482**

[Signature]
Signature

I do hereby certify that the within instrument was filed and recorded at the request of

M. Johnson
349-348

on FEB 19 '82-3 45 PM

at _____ o'clock book 1444 Official Records Page

Records of Yavapai County, Arizona. WITNESS my hand and official seal the day and year first above written.

INDEXED

PATSY JENNEY, County Recorder

By Gina Weedon Deputy



When recorded mail to:

Witness my hand and official seal.

County Recorder

Fee: \$

By

Deputy Recorder

3

NOTICE OF MINING CLAIM LOCATION

- 1. Location Amendment Relocation
- 2. Placer Lode Millsite Tunnelsite

RECEIVED
B.L.M. AZ STATE OFFICE

MAR 4 1982

07:45 A.M.
PHOENIX, ARIZONA

3. The name and address of the Locator is

M. Johnson et al

Name

Box 164

Address

Mayer

City

AZ

State

86333

Zip

4. The name of the claim is Been Bag # 2 Ame 89414

5. The date of the location is 9 OCT 79

6. The claim is 3000 feet long and 600 feet wide. The distance from the Location monument to each end of the claim is 3000 feet in a southw direction and 600 feet in a W + E direction.

7. The general course of the claim is from the N to the S

8. The location of the claim is in Section 28, Township T-11 N, Range 1-W G&SRB&M, TURKEY CREEK Mining District, YAVAPAI County, Arizona.

9. If amending or-relocating, the previous claim name was Been Bag # 2

Prescott AZ recorded in page Docket 413-414, Book 1249,

TURKEY CREEK Mining District, YAVAPAI County, Arizona.

10. The location of the claim with reference to a natural object or permanent monument is

AT CROSS ROAD AT TURKEY CREEK - Goodwin, South
parallel to forest Road.

a amending clarification of co owners Betty Wehlschlegel
MARIE JOHNSON, ERIC CHALLIS

Date 19 Feb. 1982

BOOK 1444 PAGE 347

Eric Challis
marie johnson
Betty Wehlschlegel
M. Johnson
Signature

updated mg

MAP OF MINING CLAIM LOCATION

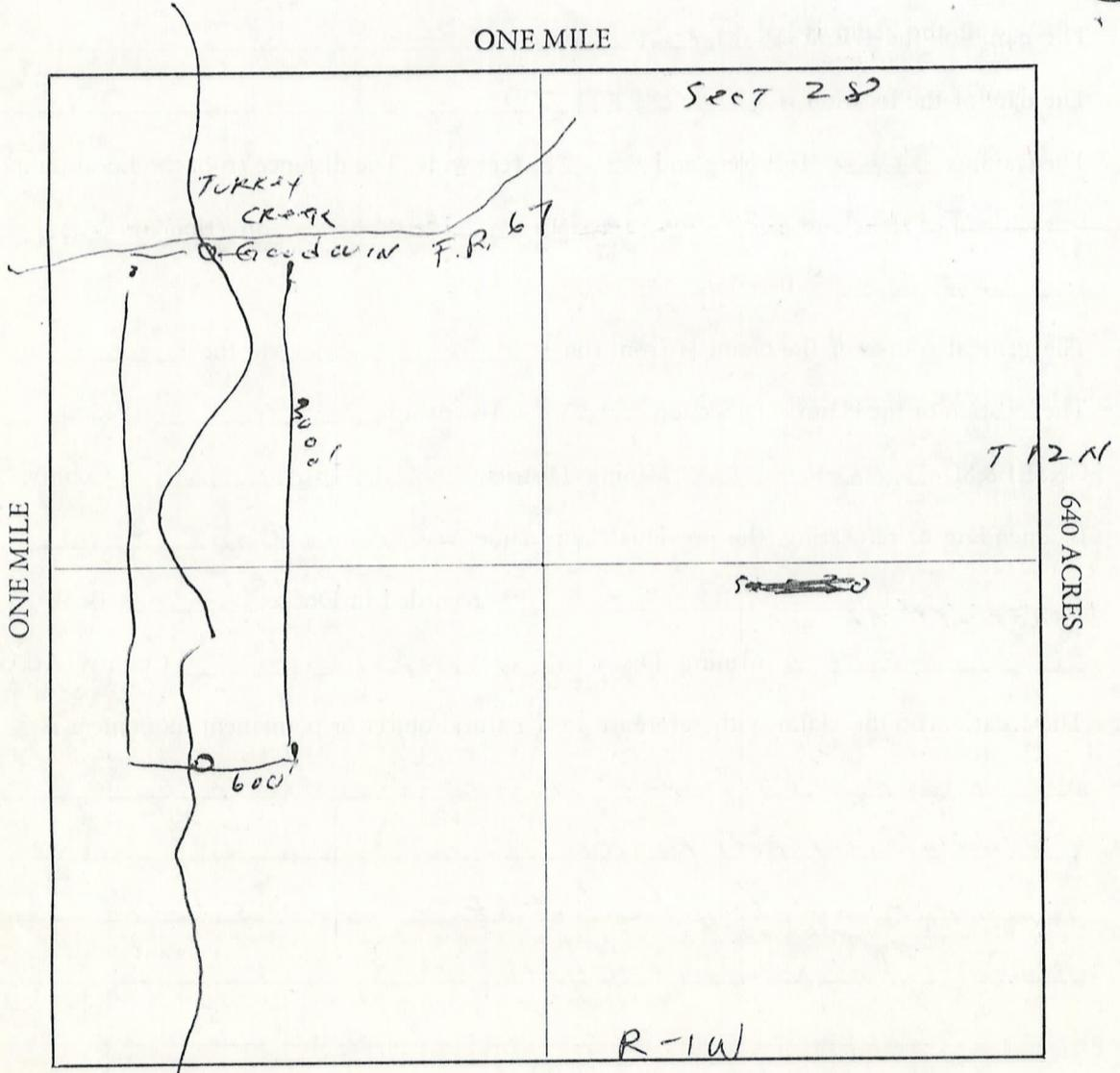
- The name of the claim is BEAN BAG #2
- The NW corner of the claim is 50 feet in a W direction to a survey monument or permanent natural object described as FOREST ROADS 67 & 52 CROSSING AT GOODWIN
- The type of location monument is ROCK-POST
The type of corner and end monuments are ROCK
- The bearing and distance between the corners of the claim are beginning at the corner of the claim, 3000 feet in a S direction to the corner, then 600 feet in a E direction to the S.E. corner, then 3000 feet in a N direction to the N corner, then 600 feet in a W direction to the point of beginning.

RECEIVED
BLM. AZ STATE OFFICE
M.A. CHASE
PHOENIX, ARIZONA
MAR 4 1982
07:43 A.M.
PHOENIX, ARIZONA

MAP

One inch = One thousand feet

North Arrow



Section 28 Range 1-W Township 12-N, G&SRB&M


Date 19 Feb. 82

BOOK 1444 PAGE 348

J. M. Johnson et al
Signature

I do hereby certify that the within instrument was filed and recorded at the request of T. M. Johnson on AUG 28 '80 - 9 10 AM o'clock Book 1320 Official Records Page 390-391 Records of Yavapai County, Arizona. WITNESS my hand and official seal the day and year first above written.

PATSY C. JENNEY, County Recorder
By [Signature] Deputy



Fee: \$

When recorded mail to:

NOTICE OF MINING CLAIM LOCATION

- 1. Location Amendment Relocation
- 2. Placer Lode Millsite Tunnelsite

3. The name and address of the Locator is

ARIZONA STATE OFFICE
BU. LAND MANAGEMENT

T. M. Johnson

Name

SEP 17 1980

Box 164

Address

7:45 A.M.

PHOENIX, ARIZONA

MAYER

City

AZ.

State

86333

Zip

4. The name of the claim is Been Bag #2 A MC 89414

5. The date of the location is Sept 1, 1979

6. The claim is 3000 feet long and 600 feet wide. The distance from the Location monument to each end of the claim is 3000 feet in a N-S direction and 60 feet in a E-W direction.

7. The general course of the claim is from the N to the S

8. The location of the claim is in Section 28, Township 12-N, Range 1-W
G&SRB&M, TURKEY Mining District, YAVAPAI County, Arizona.

9. If amending or relocating, the previous claim name was S2400 (Been Bag)
recorded in Book 413-414 Book 1249.

TURKEY Mining District, YAVAPAI County, Arizona.

10. The location of the claim with reference to a natural object or permanent monument is

BT CROSSING OF TURKEY CREEK AND GRADELINE
extending S, parallel to Forest Road to Crown
KING

Amendment is changing T-11-N to T-12-N
correction

Date 27 Aug 80

BOOK **1320** PAGE **390**

[Signature]
Signature

updated 9-18-80 mjd
hthb2

MAP OF MINING CLAIM LOCATION


- The name of the claim is Beck Bag # 2
- The NW corner of the claim is 50 feet in a W direction to a survey monument or permanent natural object described as Forest Road 5 67 + 52 CROSSING AT GOODWIN
- The type of location monument is ROCK-POST
The type of corner and end monuments are ROCK
- The bearing and distance between the corners of the claim are beginning at the NW corner of the claim, 1500 feet in a S direction to the SW corner, then 1500 feet in a E direction to the SE corner, then 1500 feet in a N direction to the NE corner, then 1500 feet in a W direction to the point of beginning.

PHOENIX, ARIZONA
7:45 A.M.

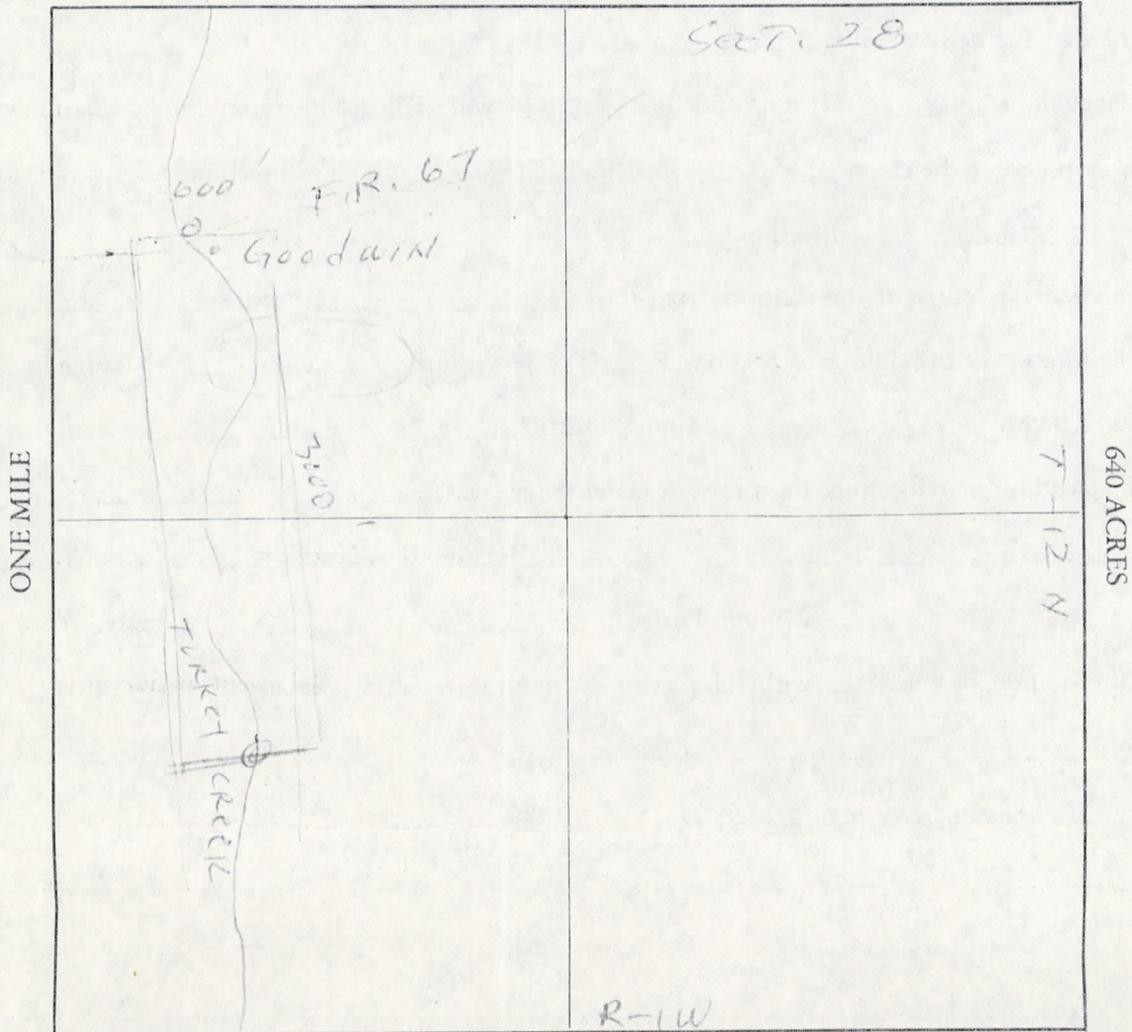
MAP

One inch = One thousand feet

North Arrow



ONE MILE



Section 28 Range 1-W Township 12-N, G&SRB&M

Date 27 Aug 80

BOOK **1320** PAGE **391**

[Signature]
Signature

I do hereby certify that the within document was filed and recorded at the request of

J. M. Johnson
413-404


on OCT 9 '79-9:35 AM o'clock Book 1249 Official Records Page

Records of Yavapai County, Arizona. WITNESS my hand and official seal the day and year first above written.

PATSY C. JENNEY, County Recorder

By Patsy Jenney Deputy

INDEXED



When recorded mail to:

T. M. Johnson
BOX 164
MAYER AZ. 86333

Witness my hand and official seal.

By

Fee: \$

300 cash

NOTICE OF MINING CLAIM LOCATION

AMC 89414

- 1. Location Amendment Relocation
- 2. Placer Lode Millsite Tunnelsite

3. The name and address of the Locator is

Tim M. Johnson
T. M. Johnson Name

Box 164 Address

MAYER City AZ. State 86333 Zip

4. The name of the claim is BEAN BAG #2

5. The date of the location is 1 SEPT. 1979

6. The claim is 3000 feet long and 600 feet wide. The distance from the Location monument to each end of the claim is 3000 feet in a southerly direction and 600 feet in a WIDE direction.

7. The general course of the claim is from the NORTH to the SOUTH

8. The location of the claim is in Section 28, Township T-11 N, Range 1-W G&SRB&M, TRUCKEE CREEK Mining District, YAVAPAI County, Arizona.

9. If amending or relocating, the previous claim name was _____ recorded in Docket _____, Book _____ Mining District, _____ County, Arizona.

10. The location of the claim with reference to a natural object or permanent monument is _____

AT CROSSING OF ROAD OF TURKEY CREEK AT GOODWIN
NORTH SOUTH PARALLEL TO FREST ROAD TO CROWNING

Wahlschlegel
CO OWNERS Betty Wahlschlegel,
Marie Johnson, ERIC CHALLIS
Marie

RECEIVED
B. L. M. AZ STATE OFFICE
OCT 22 1979
10:00 A.M.
PHOENIX, ARIZONA

Date 27 OCT 79

Betty Wahlschlegel
Marie Johnson
Signature

MAP OF MINING CLAIM LOCATION

- The name of the claim is Beck Bog # 2
- The W corner of the claim is 300 feet in a West direction to a survey monument or permanent natural object described as Goodwin's Turkey Creek Crossing
- The type of location monument is Rock & Post
The type of corner and end monuments are Rock
- The bearing and distance between the corners of the claim are beginning at the W corner of the claim, 300 feet in a W direction to the W corner, then 300 feet in a South direction to the S corner, then 600 feet in a E direction to the SE corner, then 300 feet in a N direction to the point of beginning.

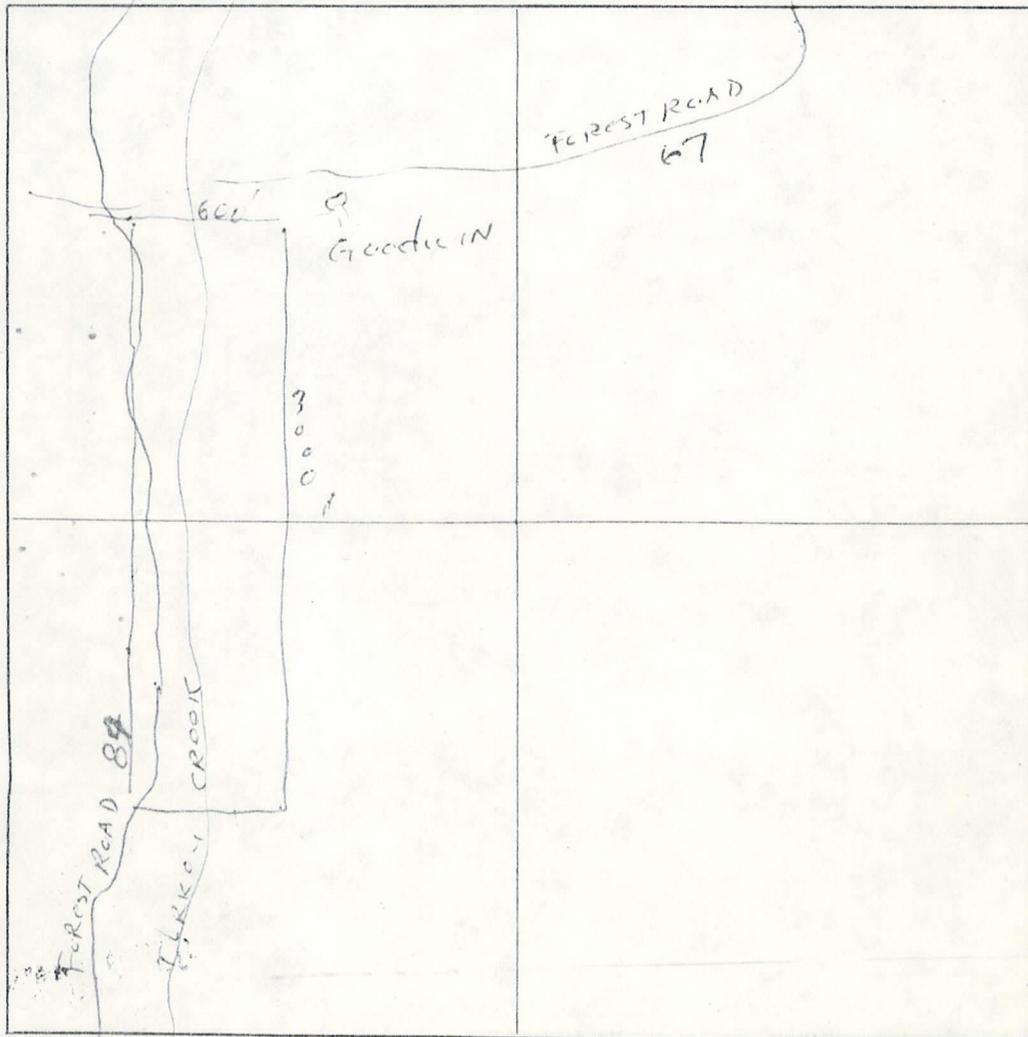
MAP

One inch = One thousand feet

North Arrow



ONE MILE



Section 28 Range R-1W Township T-12N, G&SRB&M

Date 27 OCT 1979

BOOK **1249** PAGE **414**

Betty M. Schlegel
[Signature]
Signature

89414

STATE OF ARIZONA, I hereby certify that the within instrument was filed and
County of _____ ss. recorded _____ 10 at M
In Docket No. _____ Page _____

Fee No.:



INSTRUMENT # 8804073
OFFICIAL RECORDS OF
YAVAPAI COUNTY
PATSY C. JENNEY
REQUEST OF:

T M JOHNSON
DATE: 02/03/88 TIME: 12:30
FEE: 5.00
BOOK 2014 PAGE 341 PAGES: 002

When recorded mail to: Witness my hand a
T.M. Johnson
Box 164
MAYER AZ. 86333
By _____

RUSH

AMENDMENT NOTICE OF MINING CLAIM LOCATION

- 1. Location Amendment *Check one only*
- 2. Placer Lode Millsite Tunnelsite *Check one only*

\$	5	1	P	4	Co	5	\$
	Bk		Map				Pl

3. The name and address of the Locator is T. M. Johnson
Name
Box 164 MAYER AZ 86333
Address City State Zip

4. The name of the claim is Been Bag #2 AMC 89414

5. The date of the location is Sept 1 79

6. The type of location monument is Rock and Post

7. The type of corner and end monument is Rock

8. The claim is 3000 feet long and 600 feet wide. The Distance from the location monument to each end of the claim is 3000 feet in a SOUTH direction and 1500 0 feet in a North direction.

9. The general course is from the N to the S B.L.M. AZ STATE OFFICE

10. The location of the claim occupies all or part of the following quarter sections:

Quarter Section(s)	Section(s)	Township(s)	Range(s)
<u>NW-NE 40A SW-SW 40A</u>	<u>28</u>	<u>T-12N</u>	<u>1-W</u>

RECEIVED FEB 8 1988 7:45 A.M. PHOENIX, ARIZONA

11. The locality of this claim with reference to some natural object or permanent monument and additional information (if any) concerning its locality are as follows:
About 300' S of Forest Cabal F. Roads 67+52 in same sect. at Goodwin
Battle Flat Quadrangle Map Yavapai Co. AZ. 1974 USGS

12. If amending, the previous claim name was Been Bag 2 recorded in Docket 413-414 Book 574 124-9

Mining District, Turkey Creek Yavapai County, Arizona.
Amending Clarification and State Map From Above, Good. Map
Associated Placer.
Date 2 Feb 88 Signature T.M. Johnson

BOOK 2014 PAGE 341

ENTERED IN COMPUTER 2-17-88 LN

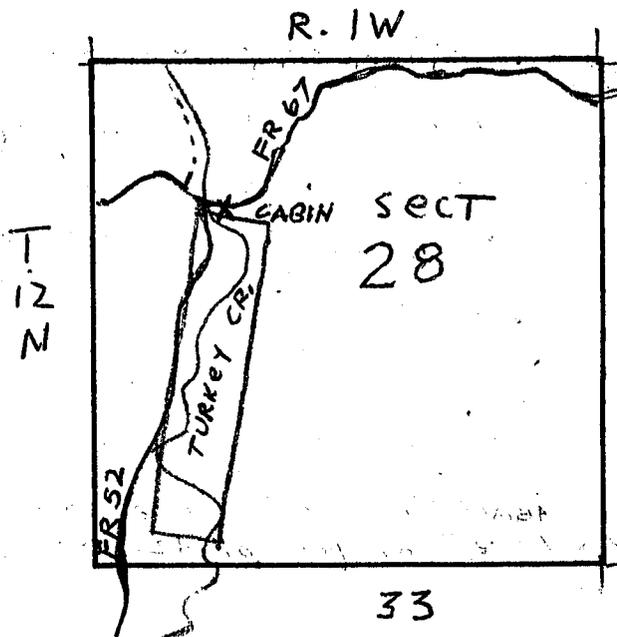
MAP OF MINING CLAIM LOCATION

- The name of the claim is Been Bag 2
- Type of claim is Placer Lode Millsite Tunnelsite *Check one only*
- The NW corner of the claim is _____ feet in a _____ direction to a survey monument or permanent natural object described as Forest Cabin and Forest Roads 67-52
- The bearing and distance between the corners of the claim are beginning at the NW corner of the claim, 3000 feet in a Southerly direction to the SW corner, then 600 feet in a easterly direction to the SE corner, then 3000 feet in a northerly direction to the NE corner, then 600 feet in a westerly to the point of beginning.

MAP

One inch = Two thousand feet

North arrow



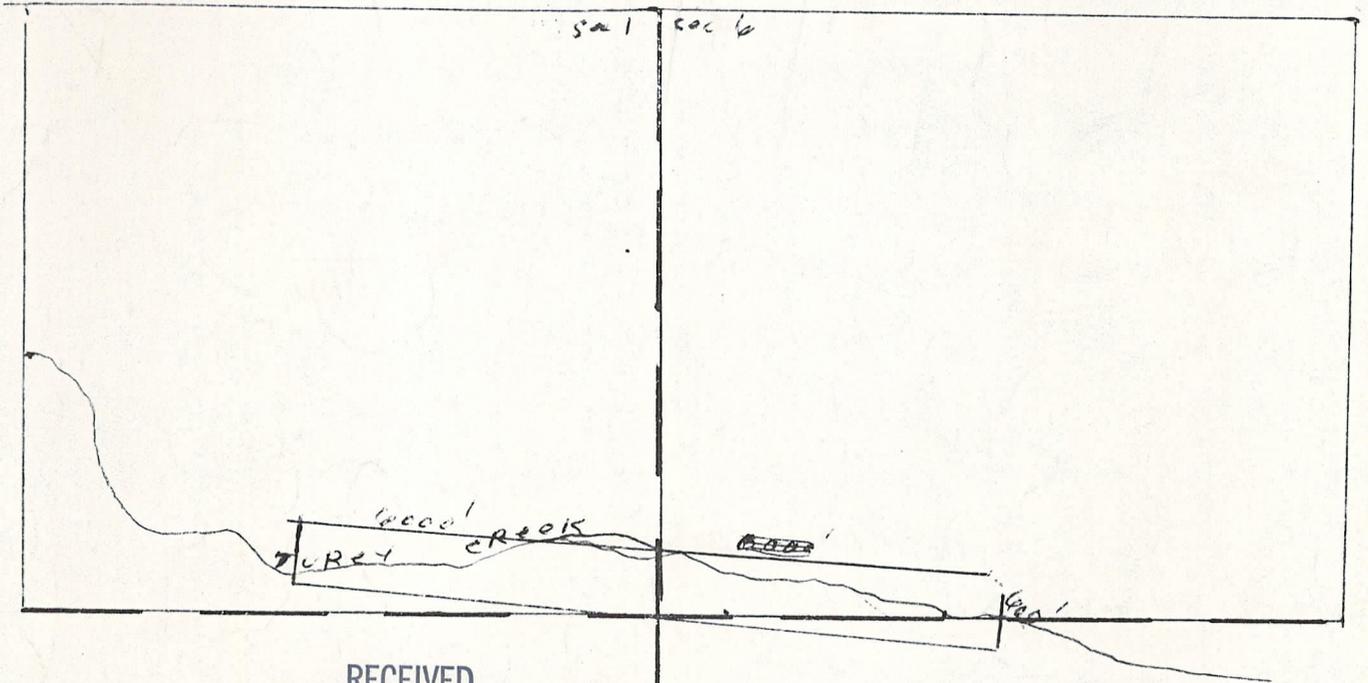
Section 28 Township 12-N Range 1-W G & SRB & M

Date Feb 2 1988

[Signature]
Signature

BOOK 2014 PAGE 342

PLAT OF CLAIM
(To Be Attached to Recorded Copy of
Location Notice Pursuant to A.R.S. § 27-203)



RECEIVED
B.L.M. AZ STATE OFFICE
OCT 17 1979
10:00 A.M.
PHOENIX, ARIZONA



1. Name of Claim: ARCO GP 1-4
2. Name of Locator(s): T.M. Johnson, Bill Rice, Red Raven - Wealthy Raven
3. Type of Claim: Placers included, combined 4 separate to group - 1976
4. The Claim is located in SECTION 1+6, TOWNSHIP 11-N, RANGE 1-W 2 15E
G. & S.R.M. in Yavapai County, Arizona.
5. Type of corner and location monuments used: Rock & Poles
6. Scale: 1" = 1-mile Approx Location Date: 21 APR 1975

IMPORTANT

Instructions for Completion:

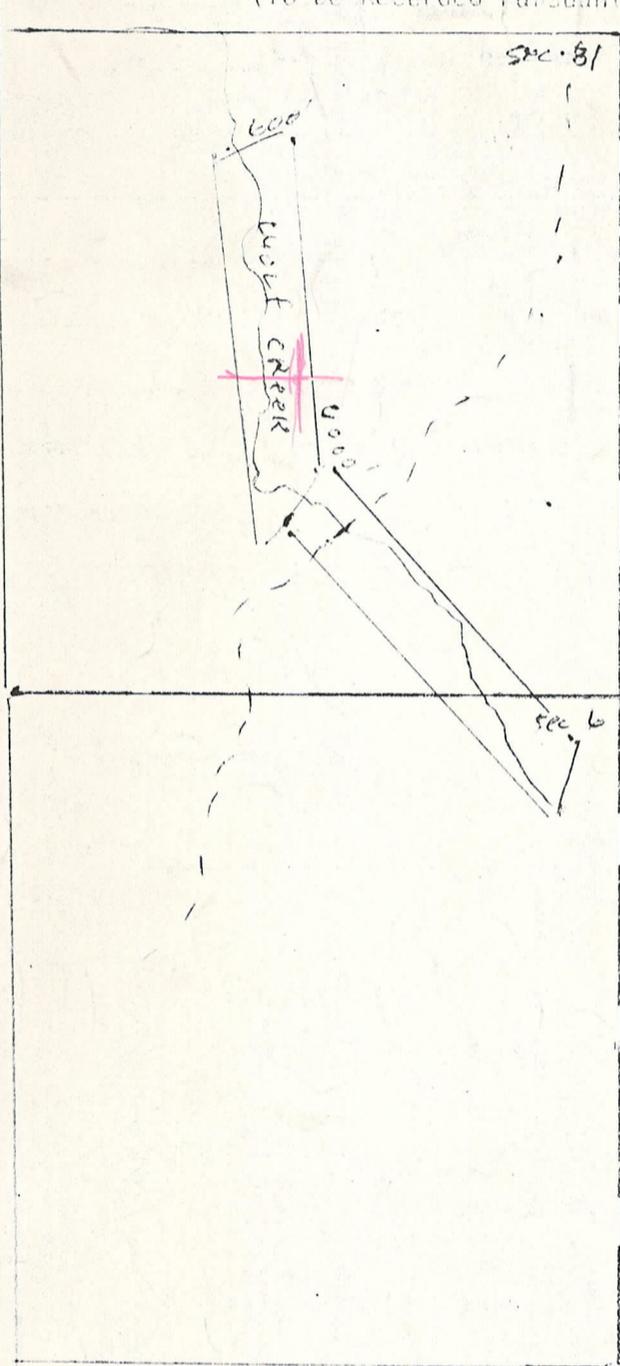
- (i) If the land is surveyed, a corner of the claim must be tied by a course and distance to a monument of the Public Land Survey; if the land is unsurveyed, a corner must be tied by course and distance to an established survey monument of a United States Government agency or a United States Mineral Monument; if no such monuments are available, one or other permanent monument as shown on Plat.
- (ii) North arrow must be shown on Plat.
- (iii) Bearing and distances between corners must be shown on Plat.

RECEIVED
B. L. M. AZ STATE OFFICE
OCT 22 1979
10:00 A.M.
PHOENIX, ARIZONA

PHOENIX, ARIZONA
OCT 22 1979

PHOENIX, ARIZONA

PLAT OF EXISTING CLAIMS
(To Be Recorded Pursuant to A.R.S. § 27-210)



RECEIVED
B.L.M. AZ STATE OFFICE

OCT 17 1979

10:00 A.M.
PHOENIX, ARIZONA



1. Name of Claim(s): Wolf Group 1-4
2. Name of Locator(s): T.M. DAKRISIK et al
3. Type of Claim(s): Placer, Amended to Group of 11 in 771
4. The Claim(s) is (are) located in SECTION 31-6, TOWNSHIP 11-N, RANGE 1-E
G. & S.R.M. in Yavapai County, Arizona.
5. Type of corner and location monuments used: Rock & Posts
6. Scale: 1" = 1 mile approx.
7. Original Location Notices recorded in Book 961 Page 673

IMPORTANT

Instructions for Completion:

(i) If the land is surveyed, a corner of the claim must be tied by a course and distance to a monument of the Public Land Survey; if the land is unsurveyed, a corner must be tied by course and distance to an established survey monument of a United States Government agency or a United States Mineral Monument; if no such monuments are available, one or other permanent monument as shown on Plat.

(ii) North arrow must be shown on Plat.

(iii) Bearing and distances between corners must be shown on Plat.

RECEIVED
B.L.M. AZ STATE OFFICE
OCT 17 1979
10:00 A.M.
PHOENIX, ARIZONA

RECEIVED
B. L. M. AZ STATE OFFICE
OCT 22 1979
10:00 A.M.
PHOENIX, ARIZONA

100-100000-100000

PHOENIX, ARIZONA

RECEIVED

RECEIVED
B.L.M. AZ STATE O

MAY 21 1987

7:45 A.M.
PHOENIX, ARIZONA

INDEXED

MICROFILMED



INSTRUMENT # 8718586
OFFICIAL RECORDS OF
YAVAPAI COUNTY
PATSY C. JENNEY
REQUEST OF:

T M JOHNSON

DATE: 05/14/87 TIME: 13:30

FEE: 5.00

BOOK 1933 PAGE 573 PAGES: 001

RUSH

AMMENDMENT TO CLAIMS

89416 THRU
89419

STATE OF ARIZONA }
COUNTY OF YAVAPAI } ss.

\$ 5	1	P	4	Co	5	St
Bk		Map				Pcl

1. INTEREST IN FOLLOWING PLACER MINING CLAIMS ARE ASSUMED BY T.M. JOHNSON, FROM BETTY WOHLSCHEGAL (WIFE) DECEASED.
2. ARCO NO 1-2-3-4 PLACER MINING CLAIMS, SERIAL NUMBERS 89416 to 89419 INCLUSIVE.

SEAL

T.M. JOHNSON (OWNER)
13 MAY 1987

ENTERED IN COMPUTER
5-21-87

DATED May 13, 1987

[Signature]

SUSCRIBED AND SWORN BEFORE ME, A NOTARY PUBLIC
THIS 13 DAY OF May 1987 BY T. M. Johnson

MY COMMISSION EXPIRES

My Commission Expires Aug. 31, 1988

[Signature]
NOTARY PUBLIC

T.M. JOHNSON Box 164
MAYER, ARIZONA 86333

89416

STATE OF ARIZONA,
County of _____ } ss.

I hereby certify that the within instrument was filed and recorded
19 ____ at ____ M.

Fee No.: _____

In Docket No. _____, Page _____

RECORDED YAVAPAI COUNTY ARIZONA

Instrument # 441
Recorded Official Records
of Yavapai County, Arizona.

JAN 5 '84 - 4 30 PM

at the request of T.M. Johnson
PATSY C. JENNEY, County Recorder 1-2
Deputy Andrea M. ...

INDEXED

MICROFILMED

When recorded mail to:

RUSH

W/C

AMENDED PLACER
NOTICE OF MINING CLAIM LOCATION

5/CA

- 1. Location Amendment Relocation
- 2. Placer Lode Millsite Tunnelsite
- 3. The name and address of ^{ONE OF THE} ~~the~~ Locators is

RECEIVED
B.L.M. AZ STATE OFFICE

T. M. JOHNSON Name JAN 09 1984

BOX 164 Address 7:45 A.M.
PHOENIX, ARIZONA

MAYER City ARIZONA State 86333 Zip

~~The name of the claim is~~ THIS IS AN AMENDMENT TO THE ARCO #1 (ASSOCIATED) PLACER CLAIM LOCATED

~~The date of the location is~~ APRIL 2ND 1975, AND OF RECORD IN BOOK 959, PAGE 8042, IN THE OFFICE OF THE RECORDER OF YAVAPAI COUNTY, AZ.

6. The claim is 1,500 feet long and 600 feet wide. The distance from the Location monument to each end of the claim is 1,500 feet in a N.E. direction and 0 feet in a _____ direction.

7. The general course of the claim is from the SW to the NE

8. The location of the claim is in Section SE 1/4 SEC. 12, Township 11 N, Range 1 W
G&SRB&M, TURKEY CREEK Mining District, YAVAPAI County, Arizona.

9. If amending or relocating, the previous claim name was ASTILL'S ARCO #1
recorded in BOOK 959, Page 8042, Book 959,
TURKEY CREEK Mining District, YAVAPAI County, Arizona.

10. The location of the claim with reference to a natural object or permanent monument is (SEE MAP)
THE WEST CENTER END LINE OF THIS AMENDED LOCATION NOTICE WILL BE FOUND AT THE SOUTHWEST CORNER OF THE CORRAL THAT IS LOCATED IN THE PROJECTED UNSURVEYED NE 1/4 SEC. 12, T11N, R1W, G&SRB&M, AS SHOWN ON THE U.S.G.S. 7 1/2 MINUTE SERIES QUADRANGLE MAP TITLED "BATTLE FLAT QUADRANGLE" DATED 1974. BEGINNING AT THIS NOTICE & MONUMENT THENCE 300 FT IN A S.E. DIRECTION, THENCE 1,500 FT IN A N.E. DIRECTION, THENCE 600 FT IN A N.W. DIRECTION, THENCE 1,500 FT IN A S.W. DIRECTION, THENCE 300 FT IN A S.E. DIRECTION TO THE PLACE OF BEGINNING CONTAINING OVER 20 ACRES ALL IN YAVAPAI COUNTY, ARIZONA.

Date 5 JAN 84 BOOK 1597 PAGE 964

T.M. Johnson et al
Signature

JAN 09 1984

7:45 A.M.
PHOENIX, ARIZONA

PLACER
AMENDED MAP OF MINING CLAIM LOCATION

1. The name of the claim is ARCO #1
2. The SW corner of the claim is 300 feet in a SE direction

to a survey monument or permanent natural object described as THE SW CORNER OF THE

CORRAL SHOWN ON THE PROJECTED UNSURVEYED NE 1/4 OF SEC 12, T11N, R1W
ON THE U.S.G.S BATTLE FLAT QUADRANGLE - ARIZONA-YAVAPAI CO., 30 MINUTE SERIES
DATED 1974

3. The type of location monument is _____
The type of corner and end monuments are _____

4. The bearing and distance between the corners of the claim are beginning at the SW
corner of the claim, 1,500 feet in a NE direction to the SE

corner, then 600 feet in a NW direction to the NE corner,

then 1,500 feet in a SW direction to the NW corner, then

600 feet in a SE direction to the point of beginning.

M.A. 267
ANOSIA XIBOIA

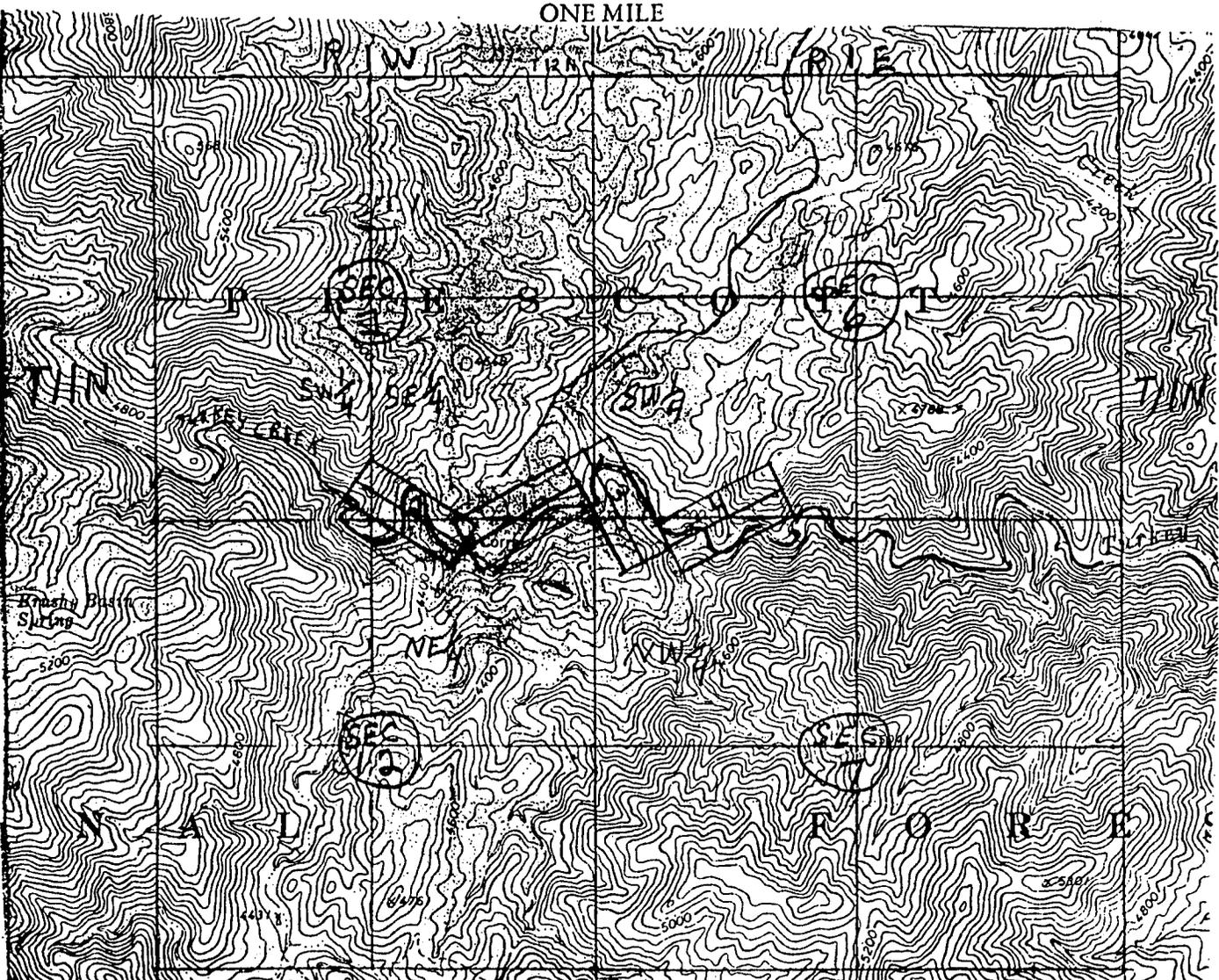
MAP

One inch = One thousand feet

North Arrow



ONE MILE



Section SE 1/4 NE 1/4 Range 1 W Township 11 N G&SRB&M

Date 5 JAN 84

BOOK 1597 PAGE 965


McJohnson et al
Signature

89420

STATE OF ARIZONA, } I hereby certify that the within instrument was filed and recorded
County of _____ } ss. _____, 19____, at _____ M.

Fee No.:

In Docket No. _____, Page _____



Instrument # 5624
Recorded Official Records
of Yavapai County, Arizona.
FEB 16 '84 -3 00 PM

INDEXED

MICROFILMED

When recorded mail to:

RUSH

at the request of T.M. Johnson
PATSY C. JENNEY, County Recorder
Deputy Karen Walker

Fee: \$

6

WILL CALL

* AMENDED *

NOTICE OF MINING CLAIM LOCATION

Updated 2-29-84

- 1. Location Amendment Relocation
- 2. Placer (ASSOCIATION) Lode Millsite
- 3. The name and address of the Locator is

RECEIVED
B.L.M. AZ STATE OFFICE

FEB 21 1984

07.45 A.M.
PHOENIX, ARIZONA

T. M. JOHNSON Name

BOX 164 Address

MAYER City ARIZONA State 86333 Zip

4. The name of the claim is WOLF # 3 (AMC 89420)

5. The date of the location ^{WAS} APRIL 14, 1975
(ASSOCIATION PLACER)

6. The claim is 1,500 feet long and 600 feet wide. The distance from the Location monument to each end of the claim is 0 feet in a SOUTHERLY direction and 1,500 feet in a NORTHERLY direction.

7. The general course of the claim is from the SOUTHEAST to the NORTHWEST.

* 8. The ^{AMENDED} location of the claim is in Section 31, Township 11 1/2 NORTH, Range LEAST
G&SRB&M, WOLF CREEK Mining District, YAVAPAI County, Arizona.

9. If amending or relocating, the previous claim name was STILL IS WOLF # 1 & WAS INTENDED TO
FILED AS AN ASSOCIATION PLACER ^{CLAIM} recorded in ^{PAGE} Docket 673, Book 961,
NIA Mining District, YAVAPAI County, Arizona.

10. The location of ^{THIS} the claim with reference to a natural object or permanent monument is THE
LOCATION NOTICE IS TO BE FOUND AT THE SOUTHWEST CORNER OF THE
CORRAL AS SHOWN ON THE SW 1/4 OF SECTION 31, T11 1/2 N, R1 EAST ON THE
7 1/2 MINUTE SERIES U.S.G.S BATTLE FLAT QUADRANGLE MAP OF YAVAPAI
COUNTY, ARIZONA YEAR 1974. BEGINNING AT THIS LOCATION NOTILE
THENCE 1,500 FT. IN A NORTHWESTERLY DIRECTION, THENCE 600 FT IN
A SOUTHWESTERLY DIRECTION, THENCE 1,500 FT IN A SOUTHEASTERLY
DIRECTION, THENCE 600 FT IN A NORTHEASTERLY DIRECTION TO
THE PLACE OF BEGINNING CONTAINING ABOUT 20.66 ACRES

Date 16 Feb. 84

REC. 1608 PAGE 262

T.M. Johnson
Signature

WITNESS: Betty M. Wechsler

AMC 89420

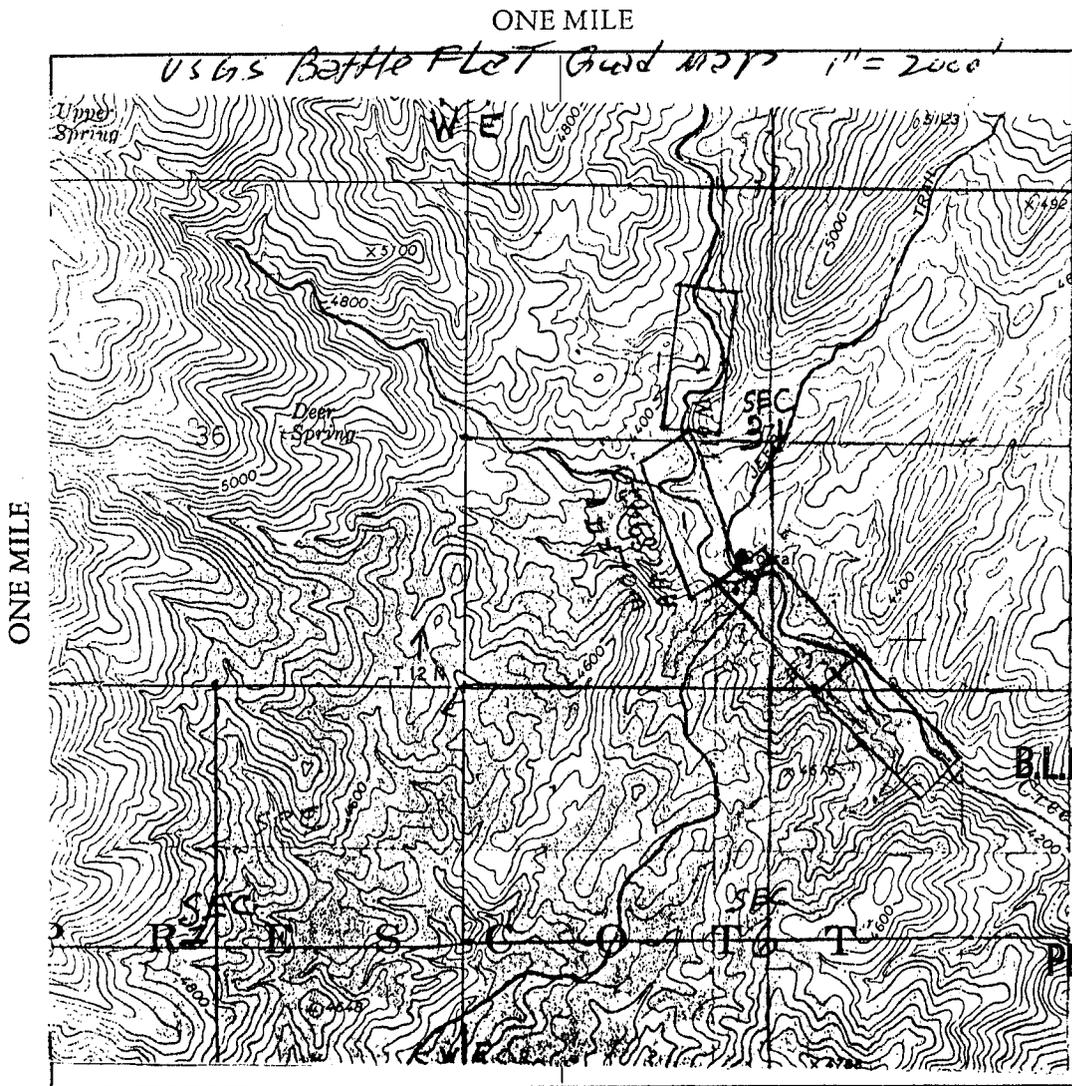
MAP OF MINING CLAIM LOCATION

- The name of the claim is WOLF #7
- The SOUTHEAST corner of the claim is 0 feet in a N/A direction to a survey monument or permanent natural object described as THE BASE OF THE SOUTHWEST CORNER OF THE CORRAL SHOWN ON THE SW 1/4 OF SECTION 31, T11 1/2 N, R1 EAST ON THE 7 1/2 MINUTE SERIES U.S.G.S. BATTLE FLAT QUADRAngle MAP OF YAVAPAI COUNTY, AZ, YEAR 1974.
- The type of location monument is _____
The type of corner and end monuments are _____
- The bearing and distance between the corners of the claim are beginning at the SOUTHEAST corner of the claim, 1500 feet in a NORTHWEST direction to the NORTHEAST corner, then 600 feet in a SOUTHWEST direction to the NORTHWEST corner, then 1500 feet in a SOUTHEAST direction to the SOUTHWEST corner, then 600 feet in a NORTHEAST direction to the point of beginning.

MAP

One inch = ~~Two~~ One thousand feet

North Arrow



RECEIVED
B.L.M. AZ STATE OFFICE

FEB 21 1984

07.45 A.M.
PHOENIX, ARIZONA

Section 31 Range 1 EAST Township 11 1/2 NORTH, G&SRB&M

Date 16 Feb, 84

BOOK 1608 PAGE 263

[Signature]
Signature

WITNESS: Betty M. Walschlagel

AMC 89420

6-9-80 by

89420

STATE OF ARIZONA, County of Yavapai—ss. 9383

I do hereby certify that the within instrument was filed and recorded at the request of J. M. Johnson on April 21 A.D., 1975 at 9:35 o'clock 7 A.M. Book 961 Official Records Page 673 Records of Yavapai County, Arizona.

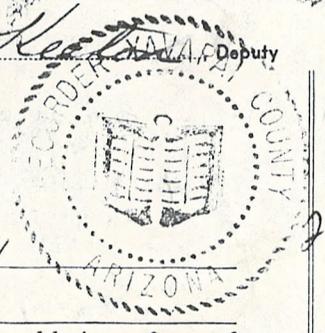
WITNESS my hand and official seal the day and year first above written.

PATSY C. JENNEY, County Recorder
By Kathlyn A. Keenan, Deputy

RECEIVED
B.L.M. AZ STATE OFFICE

OCT 17 1979

Notice of Mining Location PLACER CLAIM



10:00 A.M.
PHOENIX, ARIZONA

This Placer Mining Claim, the name of which is the WOLF NO 1

Place Mining Claim, situate on lands belonging to the United State of America, and being a form of valuable mineral deposit other than in veins or lodes of quartz or other rock in place, was entered

upon and located for the purpose of exploration and purchase by T. M. Johnson
Marie Johnson all citizens of the U.S.

(Locator must insert either "a citizen of the United States" or "who has declared his intention to become a citizen of the United States")
the undersigned, on the 14 day of April, 1975

de claim 20 acres thereof, and have marked the same on the ground as follows: Beginning at center monument T-11N, R-1E
sect. 31

(If the land be surveyed land, make the starting point a corner of a rectilinear subdivision of such survey)

at a Monument (post, stone or other monument) where this notice is posted; thence 300 feet to a S.W. direction, thence 1500 feet to a N.W. direction, thence 600 feet to a N.E. direction, thence 1500 S.E. direction feet to the place of beginning, containing 20 acres, all in WOLF CREEK

Mining District, in the County of Yavapai, in the State of Arizona, about 6 miles in a N.W. direction from Mayer, Ariz

All done under the provisions of Chapter Six of Title XXXII, of the Revised Statutes of the United States [30 U.S.C.A. §21 et. seq.] and the laws of the State of Arizona.

Dated and posted on the ground this 14 day of April, 1975.
Marie Johnson
T. M. Johnson

NOTE—This form of notice is for use upon surveyed lands, the claim must conform to such survey by rectilinear subdivisions.

BOOK 961
RECEIVED
B.L.M. AZ STATE OFFICE
OCT 22 1979
10:00 A.M.
PHOENIX, ARIZONA

STATE OF ARIZONA, County of _____, I hereby certify that the within instrument was filed and recorded Fee \$ _____ M. In Docket No. _____, Page _____, at the request of _____

When recorded mail to:
T.M. Johnson
Box 164
MAYER AZ 86333

Witness my hand and official seal.
County Recorder
By _____ Deputy Recorder

Compared: _____
Photostated: _____
Fee: \$ _____
I. R. S.: \$ _____

89421

STATE OF ARIZONA, } ss. I hereby certify that the within instrument was filed and recorded

Fee No.:

County of _____, 19____, at _____ M.

In Docket No. _____, Page _____

Instrument # **5625**
 Recorded Official Records
 of Yavapai County, Arizona.
FEB 16 '84 - 3 00 PM
 at the request of T.M. Johnson
 PATSY C. JENNEY, County Recorder
 Deputy Karen Walser

INDEXED
MICROFILMED

When recorded mail to:

RUSH

Fee: \$

5

AMENDED

NOTICE OF MINING CLAIM LOCATION

updated
2-29-84

- 1. Location Amendment Relocation
- 2. Placer (Association) Lode Millsite Tunnelsite

3. The name and address of the Locator is

T. M. JOHNSON Name

BOX 164 Address

MAYER City

ARIZONA State

RECEIVED
B.L.M. AZ STATE OFFICE
FEB 21 1984

07.45 A.M.
PHOENIX, ARIZONA
86333 Zip

4. The name of the claim is WOLF #2 (AMC 89421)

5. The date of the location ^{WAS} APRIL 14, 1975
(ASSOCIATION PLACER)

6. The claim is 1,500 feet long and 600 feet wide. The distance from the Location monument to each end of the claim is 0 feet in a SOUTH direction and 1,500 feet in a NORTH direction.

7. The general course of the claim is from the NORTH to the SOUTH

* 8. The ^{AMENDED} location of the claim is in Section 31, Township 11 1/2 NORTH, Range LEAST G&SRB&M, WOLF CREEK Mining District, YAVAPAI County, Arizona.

9. If amending or relocating, the previous claim name was WOLF #2 ^{INTENDED TO BE} WAS FILED AS AN ASSOCIATION PLACER CLAIM recorded in ^{BOOK} 674, Book 961, N/A Mining District, YAVAPAI County, Arizona.

10. The location of ^{THIS} the claim with reference to a natural object or permanent monument is THE LOCATION NOTICE IS ABOUT 1,500 FT. IN A NORTH WEST DIRECTION FROM THE SOUTHWEST CORNER OF THE CORRAL AS SHOWN ON THE SW 1/4 OF SECTION 31, T11 1/2 N, RANGE 1 EAST ON THE 7 1/2 MINUTE SERIES U.S.G.S. BATTLE FLAT QUADRANGLE MAP OF YAVAPAI COUNTY, ARIZONA YEAR 19 BEGINNING AT THIS LOCATION NOTICE THENCE 300 FT. IN A WESTERLY DIRECTION, THENCE 1500 FT. IN A NORTHERLY DIRECTION, THENCE 600 FT. IN A EASTERLY DIRECTION, THENCE 1500 FT. IN A SOUTHERLY DIRECTION, THENCE 300 FT. IN A WESTERLY DIRECTION TO THE PLACE OF BEGINNING CONTAINING ABOUT 20.66 AC

BOOK **1608** PAGE **264**

Date 16 Feb-84

WITNESS: Patsy C. Jenney

T.M. Johnson et al
Signature

AMC 89421

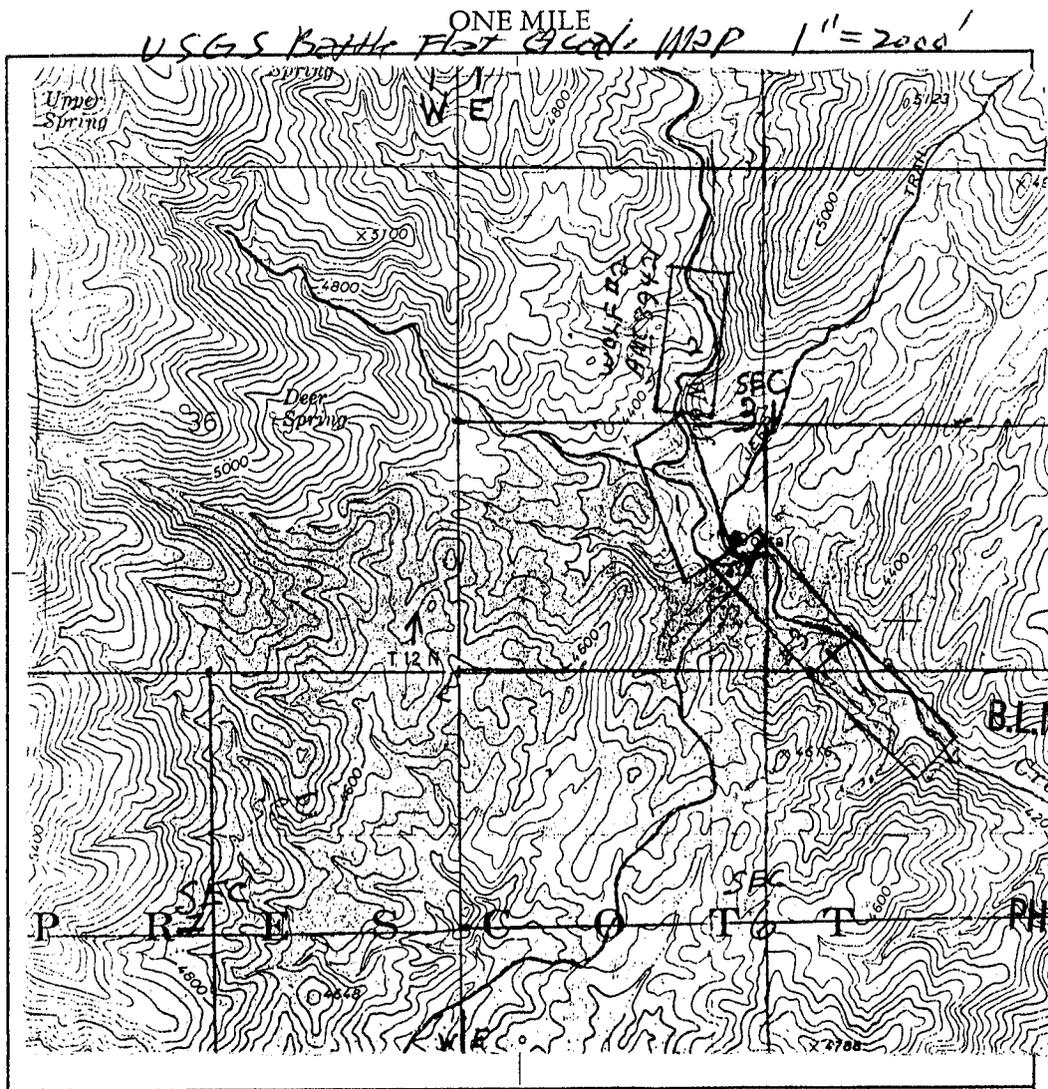
MAP OF MINING CLAIM LOCATION

- The name of the claim is WOLF #2
- The SOUTHWEST corner of the claim is ABOUT 1,500 feet in a NORTHWESTERLY direction to a survey monument or permanent natural object described as (THE ~~WEST~~ SOUTHWEST CORNER OF THE CORRAL SHOWN ON THE SW 1/4 OF SECTION 31, T11 1/2 N, R1E EAST OF THE 7 1/2 MINUTE SERIES U.S.G.S BATTLE FLAT QUADRANGLE OF YAVAPAI COUNTY, ARIZONA YEAR 1974.
- The type of location monument is _____
The type of corner and end monuments are _____
- The bearing and distance between the corners of the claim are beginning at the SOUTHWEST corner of the claim, 1,500 feet in a NORTHERLY direction to the NORTHWEST corner, then 600 feet in a EASTERLY direction to the NORTHEAST corner, then 1,500 feet in a SOUTHERLY direction to the SOUTHEAST corner, then 600 feet in a WESTERLY direction to the point of beginning.

MAP

One inch = ~~One~~ ^{Two} thousand feet

North Arrow



RECEIVED
B.L.M. AZ STATE OFFICE
FEB 21 1984
07.45 A.M.
PHOENIX, ARIZONA

Section 31 Range 1 EAST Township 11 1/2 NORTH, G&SRB&M

Date 16 Feb 84 BOOK 1608 PAGE 265

WITNESS: Betty M Wohlwend

[Signature]
Signature

AMC 89421

STATE OF ARIZONA, County of Yavapai—ss. 9384

I do hereby certify that the within instrument was filed and recorded at the request of J. M. Johnson on April 21 A.D., 1975 at 9:35 o'clock A.M. Book 961 Official Records Page 674 Records of Yavapai County, Arizona.

WITNESS my hand and official seal the day and year first above written.

PATSY C. JENNEY, County Recorder

By Kathleen Keaton, Deputy

RECEIVED B.L.M. AZ STATE OFFICE

Notice of Mining Location PLACER CLAIM

OCT 17 1979 TO ALL WHOM IT MAY CONCERN:

10:00 A.M. This Placer Mining Claim, the name of which is the Wolf # 2

PHOENIX, ARIZONA

Place Mining Claim, situate on lands belonging to the United State of America, and being a form of valuable mineral deposit other than in veins or lodes of quartz or other rock in place, was entered

upon and located for the purpose of exploration and purchase by T. M. Johnson Ruth Allen all citizens of the U.S.

(Locator must insert either "a citizen of the United States" or "who has declared his intention to become a citizen of the United States") the undersigned, on the 14 day of APRIL, 1975 1/2 claim 20 acres thereof, and have marked the same on the ground as follows: Beginning at Measurement T-11N R-10W Sect 31 (If the land be surveyed land, make the starting point a corner of a rectilinear subdivision of such survey)

at a Measurement (post, stone or other monument) where this notice is posted; thence 300 feet to a WESTERNLY DIRECTION, thence 1500 feet to a NORTHERNLY DIR., thence 600 feet to a EASTERNLY DIR., thence 1500 S.E. feet to the place of beginning, containing 20 acres, all in WOLF CREEK

Mining District, in the County of YAVAPAI, in the State of Arizona, about 6 miles N.W. in a N.W. direction from WYLER AZ.

All done under the provisions of Chapter Six of Title XXXII, of the Revised Statutes of the United States [30 U.S.C.A. §21 et. seq.] and the laws of the State of Arizona.

Dated and posted on the ground this 14 day of APRIL, 1975
Billy & Ruth T. M. Johnson
Ruth Allen

NOTE—This form of notice is for use upon surveyed lands, the claim must conform to such survey by rectilinear subdivisions. BOOK 961 PAGE 674

STATE OF ARIZONA, I hereby certify that the within instrument was filed and recorded ss. _____, 19____, at _____ M. County of _____ In Docket No. _____, Page _____, at the request of _____

Fee No.: _____ Indexed: _____ Compared: _____ Photostated: _____ Fee: \$ _____ I. R. S.: \$ _____

When recorded mail to:

T. M. Johnson
Box 164
WYLER AZ. 86333

Witness my hand and official seal.

By _____ County Recorder
Deputy Recorder

RECEIVED
G. L. M. AZ STATE OFFICE
OCT 22 1979
10:00 A.M.
PHOENIX, ARIZONA

Faint handwritten notes, possibly including "TO: [unclear]" and "FROM: [unclear]"

PROPERTY RECEIVED
BY: [unclear]
DATE: [unclear]
OFFICE: [unclear]

10/22/79

89422

STATE OF ARIZONA, } I hereby certify that the within instrument was filed and recorded
County of _____ } ss. _____, 19____, at _____ M.


Fee No.:

In Docket No. _____, Page _____

INDEXED

When recorded mail to:

RUSH



Instrument # **5626**
Recorded Official Records
of Yavapai County, Arizona.
FEB 16 '84 - 3 00 PM
at the request of T.M. Johnson
PATSY C. JENNEY, County Recorder
Deputy Karen Walker

MICROFILMED

Fee: \$

*updated
5-2-84*

*** AMENDED *
NOTICE OF MINING CLAIM LOCATION**

1. Location Amendment Relocation

2. Placer (ASSOCIATION) Lode Millsite

**RECEIVED
B.L.M. AZ STATE OFFICE**

FEB 21 1984

**07.45 A.M.
PHOENIX, ARIZONA**

3. The name and address of the Locator is

T.M. JOHNSON Name
BOX 164 Address
MAYER City ARIZONA State 86 333 Zip

4. The name of the claim is WOLF #3 (AMC 89422)

5. The date of the location ^{was} APRIL 14, 1975
(ASSOCIATION PLACER)

6. The claim is 1,500 feet long and 600 feet wide. The distance from the Location monument to each end of the claim is 0 feet in a NORTH WEST direction and 1,500 feet in a SOUTH EAST direction.

7. The general course of the claim is from the NORTH WEST to the SOUTH EAST.

* 8. The ^{AMENDED} location of the claim is in Section 31, Township 11 1/2 NORTH, Range 1 EAST
G&SRB&M, WOLF CREEK Mining District, YAVAPAI County, Arizona.

9. If amending or ~~relocating~~, the previous claim name was ^{INTENDED TO BE} STILL IS WOLF #3 & WAS FILED
AS AN ASSOCIATION PLACER CLAIM recorded in ^{PAGE} Docket 675, Book 961,
N/A Mining District, YAVAPAI County, Arizona.

10. The location of ^{THIS} the claim with reference to a natural object or permanent monument is THE
LOCATION NOTICE IS TO BE FOUND AT THE SOUTH WEST CORNER OF
THE CORRAL AS SHOWN ON THE SW 1/4 OF SECTION 31, T11 1/2 N, RANGE 1 EAST.
ON THE 7 1/2 MINUTE SERIES ^{U.S.G.S.} BATTLE FLAT QUADRANGLE MAP OF YAVAPAI
COUNTY, ARIZONA YEAR 1974. BEGINNING AT THIS LOCATION NOTICE
THENCE 300 FT IN A NORTH EAST DIRECTION, THENCE 1,500 FT IN A
SOUTHEASTERLY DIRECTION, THENCE 600 FT IN A SOUTH WESTERLY
DIRECTION, THENCE 1,500 FT. IN A NORTH WESTERLY DIRECTION, THENCE 300 FT
IN A NORTH EAST DIRECTION TO THE PLACE OF BEGINNING CONTAINING ABOUT 20.66 ACRES

AMC 89422

BOOK **1608** PAGE **266**

Date 16 Feb- 84

WITNESS: Beth M. Madsen of T.M. Johnson et al
Signature

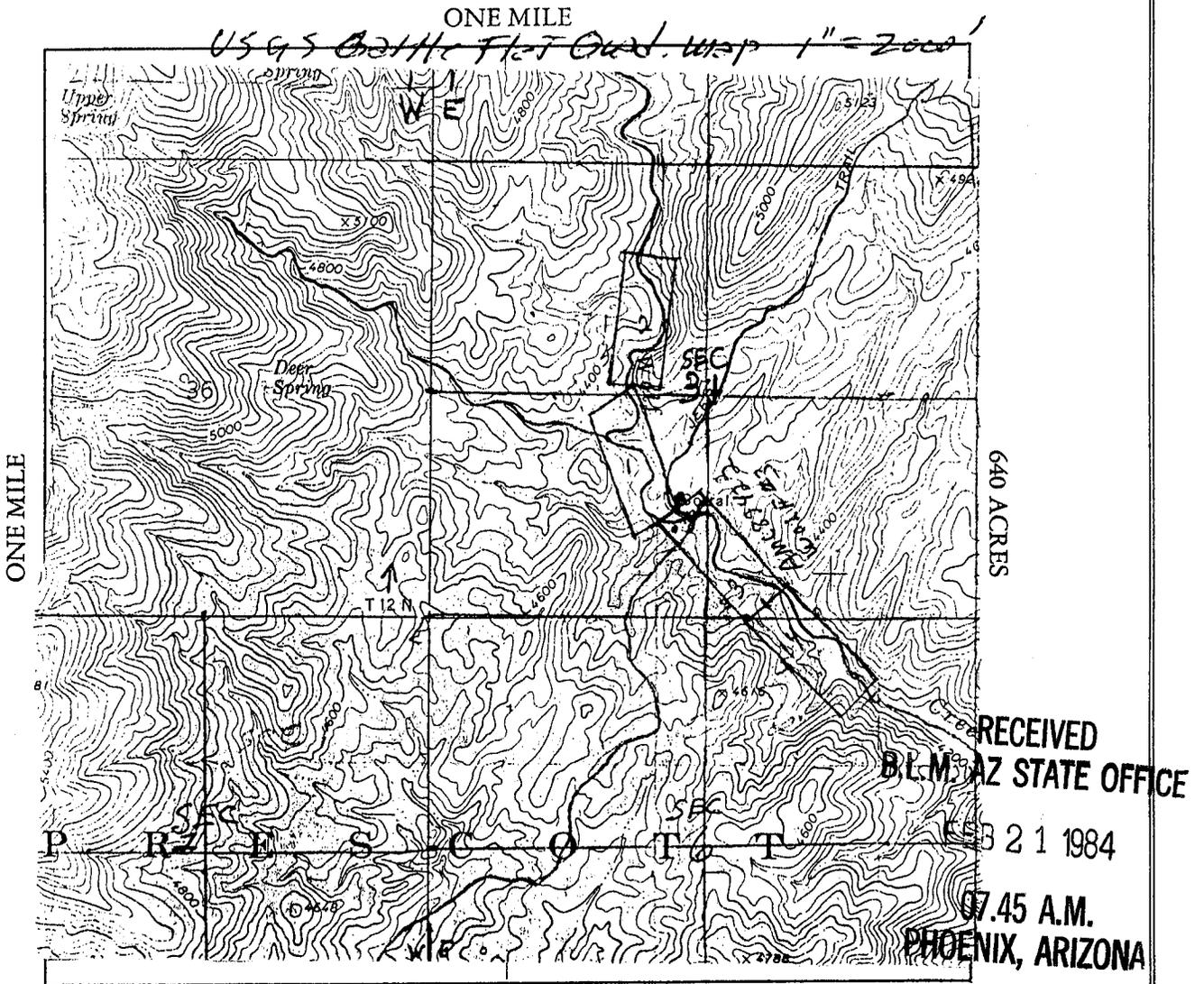
MAP OF MINING CLAIM LOCATION

- The name of the claim is WOLF # 3
- The NORTHWEST corner of the claim is 300 feet in a SOUTHWESTERLY direction to a survey monument or permanent natural object described as (THE BASE OF A 12" DIA. CONCRETE POST) SOUTH WEST CORNER OF THE CORRAL SHOWN ON THE SW 1/4 OF SECTION 31, T11 1/2 N, R1 EAST ON THE 7 1/2 MINUTE SERIES U.S.G.S. BATTLE FLAT QUAD. RANGE MAP OF YAVAPAI COUNTY, ARIZONA YEAR 1974.
- The type of location monument is _____
The type of corner and end monuments are _____
- The bearing and distance between the corners of the claim are beginning at the NORTHWEST corner of the claim, 1,500 feet in a SOUTHEASTERLY direction to the SOUTH WEST corner; then 600 feet in a NORTHEASTERLY direction to the SOUTHEAST corner, then 1,300 feet in a NORTHWESTERLY direction to the NORTHEAST corner, then 600 feet in a SOUTHWESTERLY direction to the point of beginning.

MAP

One inch = ~~One~~ ^{Two} thousand feet

North Arrow



Section 31 Range 1 EAST Township 11 1/2 NORTH, G&SRB&M

Date 16 Feb 84 BSM 1608 PAGE 267

WITNESS: Betty M. Wohlshagen

J. M. Johnson et al
Signature

AMC 89422

69-80 pg

A MC 89422

STATE OF ARIZONA, County of Yavapai—ss. 9385
I do hereby certify that the within instrument was filed and recorded at the request of J.M. Johnson
on April 21 A.D., 1975 at 9:35 o'clock A.M. Book 961 Official Records
Page 675 Records of Yavapai County, Arizona.
WITNESS my hand and official seal the day and year first above written.

Microfilmed By Patsy C. Jenney, County Recorder
Kathleen S. Kaulon Deputy



RECEIVED
B.L.M. AZ STATE OFFICE

Notice of Mining Location PLACER CLAIM

OCT 17 1975 TO ALL WHOM IT MAY CONCERN:

10:00 A.M.
PHOENIX, ARIZONA

This Placer Mining Claim, the name of which is the wolf # 3

Place Mining Claim, situate on lands belonging to the United State of America, and being a form of valuable mineral deposit other than in veins or lodes of quartz or other rock in place, was entered

upon and located for the purpose of exploration and purchase by Bill Rice
J.M. Johnson ALL CITIZENS of the U.S.

(Locator must insert either "a citizen of the United States" or "who has declared his intention to become a citizen of the United States")
the undersigned, on the 14 day of April, 1975
do claim 2.0 acres thereof, and have marked the same on the ground as follows: Beginning at center monument T 11N
R-1W, Sect. 31
(If the land be surveyed land, make the starting point a corner of a rectilinear subdivision of such survey)

at a monument (post, stone or other monument) where this notice is posted;
thence 300 feet to a WESTERNLY
S.E. COR., thence 1500 feet to a
S.E. COR., thence 600 SW. feet to a
1500 N.W.
feet to the place of beginning, containing 2.0 acres, all in WOLF
CRACK

Mining District, in the County of Yavapai, in the State of Arizona,
about 6 miles in a N.W. direction from
AYER, AZ.

All done under the provisions of Chapter Six of Title XXXII, of the Revised Statutes of the United States [30 U.S.C.A. §21 et. seq.] and the laws of the State of Arizona.

Dated and posted on the ground this 14 day of April, 1975
Bill Rice
J.M. Johnson

NOTE—This form of notice is for use upon surveyed lands, the claim must conform to such survey by rectilinear subdivisions.

BOOK 961 PAGE 675

STATE OF ARIZONA, I hereby certify that the within instrument was filed and recorded Fee No.
County of _____ ss. _____, 19____, at _____ M.

In Docket No. _____, Page _____, at the request of _____

When recorded mail to:
J.M. Johnson
Box 160

Witness my hand and official seal.

County Recorder
By _____
Deputy Recorder

Indexed:
Compared:
Photostated:
Fee: \$ _____
I. R. S.: _____

RECEIVED
B. L. W. AZ STATE OFFICE
OCT 22 1979
10:00 A.M.
PHOENIX, ARIZONA



STATE OF ARIZONA, } I hereby certify that the within instrument was filed and recorded
County of _____ } ss. _____, 19____, at _____ M.

In Docket No. _____, Page _____

When recorded mail to:

RUSH



Instrument # **5627**
Recorded Official Records
of Yavapai County, Arizona.
FEB 16 84 - 3 00 PM
at the request of T.M. Johnson
PATSY C. JENNEY, County Recorder
Deputy Karen Walsen

Fee No.:

INDEXED
Updated 2-29-84
MICROFILMED

Fee: \$ 6

** AMENDED **
NOTICE OF MINING CLAIM LOCATION

- 1. Location Amendment Relocation
- 2. Placer (ASSOCIATION) Lode Millsite
- 3. The name and address of the Locator is

T.M. JOHNSON Name
Box 164 Address
MAYER City ARIZONA State 86333 Zip

RECEIVED
B.L.M. AZ STATE OFFICE
FEB 21 1984
07.45 A.M.
PHOENIX, ARIZONA

AMC 89423

- 4. The name of the claim is WOLF # 4 (AMC 89423)
- 5. The date of the location ^{WAS} APRIL 14, 1975
(ASSOCIATION PLACER)
- 6. The claim is 1,500 feet long and 600 feet wide. The distance from the Location monument to each end of the claim is 0 feet in a NORTHWEST direction and 1,500 feet in a SOUTHEAST direction.

7. The general course of the claim is from the NORTHWEST to the SOUTH EAST.

* 8. The ^{AMENDED} location of the claim is in Section 31, Township 11 1/2 NORTH, Range 1 EAST G&SRB&M, WOLF CREEK Mining District, YAVAPAI County, Arizona.

9. If amending or relocating, the previous claim name was STILL IS WOLF # 4 ^{INTENDED TO BE} AS AN ASSOCIATION PLACER CLAIM ^{FILED} recorded in 676 Docket 961, N/A Mining District, YAVAPAI County, Arizona.

10. The location of ^{THIS} the claim with reference to a natural object or permanent monument is THE LOCATION NOTICE IS ^{ABOUT} 1,500 FT. IN A SOUTHEASTERLY DIRECTION FROM THE SOUTHWEST CORNER OF THE CORRAL AS SHOWN ON THE SW 1/4 OF SECTION 31, T11 1/2 N, R1 EAST ON THE 7 1/2 MINUTE SERIES ^{USGS} BATTLE FLAT QUADRANGLE MAP OF YAVAPAI COUNTY, ARIZONA YEAR 1974, BEGINNING AT THIS LOCATION NOTICE THENCE 300 FT. IN A NORTHEASTERLY DIRECTION, THENCE 1,500 FT. IN A SOUTHEASTERLY DIRECTION, THENCE 600 FT. IN A SOUTHWESTERLY DIRECTION, THENCE 1,500 FT. IN A NORTHWESTERLY DIRECTION, THENCE 300 FT. IN A NORTHEASTERLY DIRECTION TO THE PLACE OF BEGINNING CONTAINING ABOUT 20.66 ACRES

Date 16 Feb. 84 BOOK 1608 PAGE 268
WITNESS: Betty M. West Signature T.M. Johnson et al

MAP OF MINING CLAIM LOCATION

- The name of the claim is WOLF #4
- The NORTHEAST corner of the claim is 1,600 feet in a SOUTHEAST direction to a survey monument or permanent natural object described as ^(THE BASE OF) SOUTHWEST CORNER OF THE CORRAL SITOWN ON THE SW 1/4 SECTION 31, T12 N, R1 EAST, OF THE 7 1/2 MINUTE SERIES U.S.G.S. BATTLE FLAT QUADRANGLE MAP OF YAVAPAI COUNTY, ARIZONA, YEAR 1974
- The type of location monument is _____
The type of corner and end monuments are _____
- The bearing and distance between the corners of the claim are beginning at the NORTHEAST corner of the claim, 1,500 feet in a SOUTHEAST direction to the SOUTHEAST corner, then 600 feet in a SOUTHWEST direction to the SOUTHWEST corner, then 1,500 feet in a NORTHWEST direction to the NORTH WEST corner, then 600 feet in a NORTHEAST direction to the point of beginning.

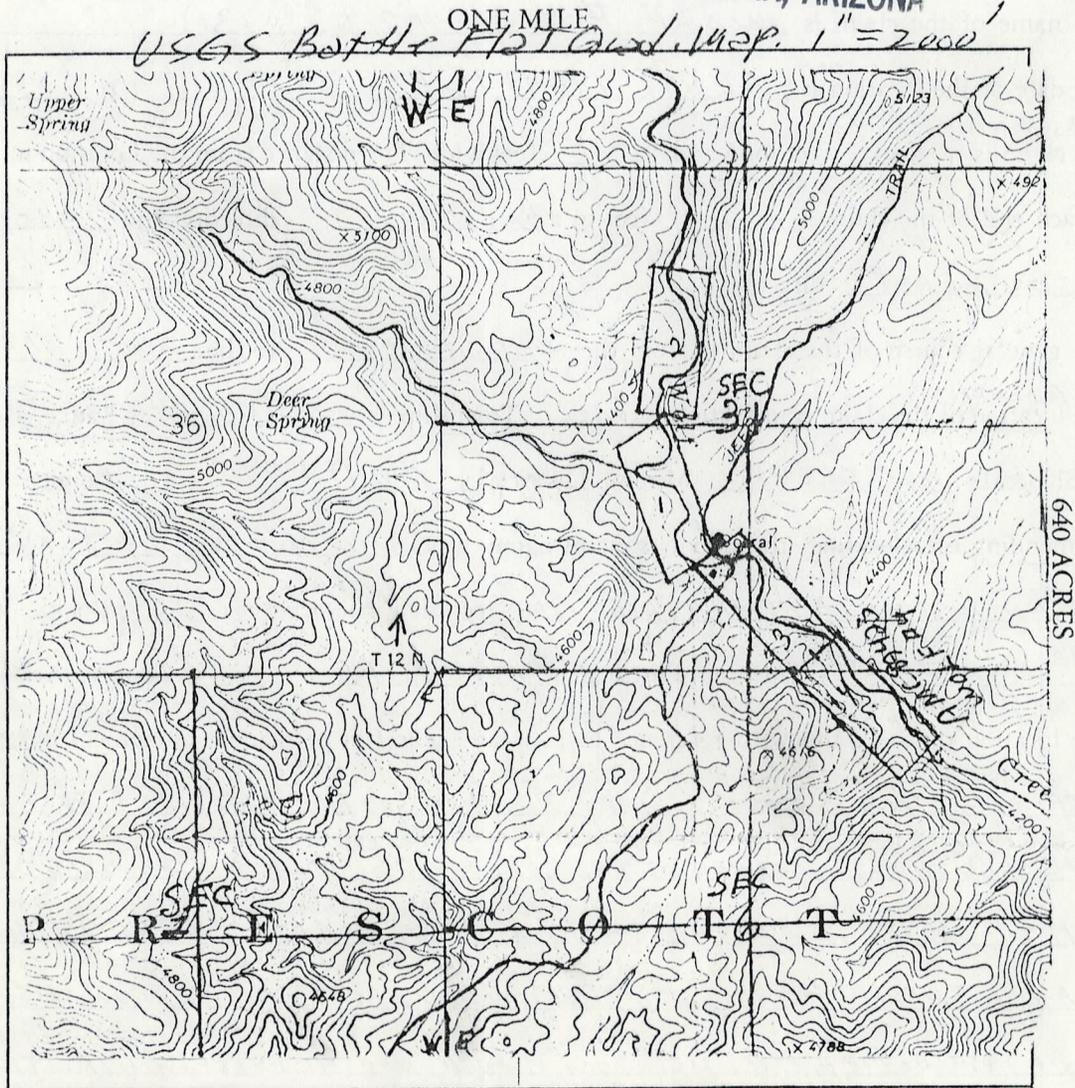
RECEIVED
B.L.M. AZ STATE OFFICE

MAP

FEB 21 1984

One inch = ~~One~~ ^{Two} thousand feet

07.45 A.M. North Arrow
PHOENIX, ARIZONA



Section 31 Range 1 EAST Township 12 NORTH, G&SRB&M

Date 16 Feb. 84 BOOK 1608 PAGE 269

WITNESS: Betty M. Whiteledge W. Johnson et al
Signature

AMC 89423

6-9-80 pg

MC 89423

STATE OF ARIZONA, County of Yavapai—ss. 9386

I do hereby certify that the within instrument was filed and recorded at the request of T.M. Johnson on April 21 A.D., 1975 at 9:35 o'clock A. M. Book 961 Official Records Page 676 Records of Yavapai County, Arizona.

RECEIVED

WITNESS my hand and official seal the day and year first above written.

Microfilmed

PATSY C. JENNEY, County Recorder

By Kathleen Kester Deputy

B.L.M. AZ STATE OFFICE

Notice of Mining Location PLACER CLAIM

OCT 17 1979

TO WHOM IT MAY CONCERN:

PHOENIX, ARIZONA

This Placer Mining Claim, the name of which is the Wolf # 4

Place Mining Claim, situate on lands belonging to the United State of America, and being a form of valuable mineral deposit other than in veins or lodes of quartz or other rock in place, was entered

upon and located for the purpose of exploration and purchase by Bill Rice
T.M. Johnson all citizens of the U.S.

(Locator must insert either "a citizen of the United States" or "who has declared his intention to become a citizen of the United States")
the undersigned, on the 14 day of April, 1975
do claim 20 acres thereof, and have marked the same on the ground as follows: Beginning at Movement, T-11A, R-1W, Sec 31

(If the land be surveyed land, make the starting point a corner of a rectilinear subdivision of such survey)

at a Movement (post, stone or other monument) where this notice is posted; thence 300' feet to a EASTERNLY, thence 1500 feet to a S.E. COR., thence 600 feet to a EASTERNLY, thence 1500 feet to the place of beginning, containing 20 acres, all in WOLF CREEK

11/27
1-2
Sec 31

Mining District, in the County of Yavapai, in the State of Arizona, about 6 miles in a N.W. direction from HOYER A.

All done under the provisions of Chapter Six of Title XXXII, of the Revised Statutes of the United States [30 U.S.C.A. §21 et. seq.] and the laws of the State of Arizona.

Dated and posted on the ground this 14 day of April, 1975

NOTE—This form of notice is for use upon surveyed lands, the claim must conform to such survey by rectilinear subdivisions.

BOOK 961 PAGE 676

STATE OF ARIZONA, I hereby certify that the within instrument was filed and recorded Fee No.:
County of _____, ss. _____, 19____, at _____ M.

In Docket No. _____, Page _____, at the request of _____ Indexed:

When recorded mail to:
T.M. Johnson
Box 164
MAYER AZ 86333

Witness my hand and official seal.

County Recorder
By _____
Deputy Recorder

Compared:
Photostated:
Fee: \$ _____
I. R. S.: \$ _____

RECEIVED
B. L. M. AZ STATE OFFICE
OCT 22 1979
10:00 A.M.
PHOENIX, ARIZONA

AMERICAN UNIVERSITY

1979

WALTER
D. BROWN

An annual filing was not received for the following:

<u>Serial No.</u>	<u>Claim Name</u>	<u>Year</u>
A MC 89415	Scarecrow #2	1984

Owners: T. M. Johnson, Betty Wahlschlegel, Eric Challis

*We abandoned this claim as another party
claimed it (lode) before us.
Thank you for writing.*

T.M. Johnson

RECEIVED
B.L.M. AZ STATE OFFICE
AUG 14 1985
07:45 A.M.
PHOENIX, ARIZONA

SENDER: Complete items 1, 2, 3 and 4.

your address in the "RETURN TO" space on the reverse side. Failure to do this will prevent this card from being returned to you. The return receipt fee will provide you the name of the person delivered to and the date of delivery. For additional fees the following services are available. Consult postmaster for fees and check box(es) for service(s) requested.

1. Show to whom, date and address of delivery.
 2. Restricted Delivery.

A MC 89415 (943-PB)

3. Article Addressed to:

T. M. Johnson, et al
 Box 164
 Mayer, AZ 86333

4. Type of Service:

- Registered Insured
 Certified COD
 Express Mail

Article Number

764087

Always obtain signature of addressee or agent and
DATE DELIVERED.

5. Signature - Addressee

X *T. M. Johnson*

6. Signature - Agent

X

7. Date of Delivery

8. Addressee's Address (ONLY if requested and fee paid)

*PO Box 164
 Mayer, AZ 86333*

UNITED STATES POSTAL SERVICE
OFFICIAL BUSINESS



SENDER INSTRUCTIONS

Print your name, address, and ZIP Code in the space below.

- Complete items 1, 2, 3, and 4 on the reverse.
- Attach to front of article if space permits, otherwise affix to back of article.
- Endorse article "Return Receipt Requested" adjacent to number.

PENALTY FOR PRIVATE
USE, \$300

**RETURN
TO**



B L M

(Name of Sender)

3707 W 7th St

(No. and Street, Apt., Suite, P.O. Box or R.D. No.)

Phoenix, AZ 85014

(City, State, and ZIP Code)

POST OFFICE
AUG 8 7 45 AM
PHOENIX, ARIZONA



United States Department of the Interior

IN REPLY REFER TO:

A MC 89415
(943-PB)

BUREAU OF LAND MANAGEMENT
ARIZONA STATE OFFICE
3707 N. 7th Street
Phoenix, Arizona 85014

August 5, 1985

CERTIFIED MAIL - RETURN RECEIPT REQUESTED

T. M. Johnson, et al
Box 164
Mayer, AZ 86333

DECISION
MINING CLAIMS DECLARED ABANDONED

The Federal Land Policy and Management Act (FLPMA) of 1976, 43 U.S.C. 1744, and the implementing regulations in 43 CFR 3833.2, require an annual filing for all mining claims recorded with the Bureau of Land Management. The Act provides that failure to file evidence of annual assessment work or a notice of intention to hold by December 30 each year shall be deemed conclusively to constitute an abandonment of the claim and it is void by operation of law. The constitutionality of Section 314 of FLPMA was upheld on April 1, 1985 by the United States Supreme Court in U.S. et al v. Locke et al, No. 83-1394. PB

The Bureau of Land Management records do not show receipt of either an affidavit of annual assessment work performed or a notice of intention to hold for the claims listed on the attached sheet during the year(s) cited.

If you did timely file an affidavit or notice of intention to hold with the Bureau of Land Management during the stated year(s), notify this office. Please furnish one of the following for each missing year: (1) a letter of acknowledgement from this office; (2) a postcard of acknowledgement (BLM Form 3830-1); (3) a copy of the affidavit showing the Bureau of Land Management date and time stamp; or (4) other evidence of receipt by our office.

Your proof must show the required documents were timely filed with the Bureau of Land Management for the year(s) shown as missing, otherwise, they will not be accepted. The evidence must be received in this office no later than 30 days from receipt of this decision. If the proof is not furnished during this 30 day period, the claim(s) listed will be removed from our records as abandoned and void.

John T. Mezes

John T. Mezes
Chief, Branch of Lands &
Minerals Operations

*08/15/85 no appeal filed
Case closed
SR*

An annual filing was not received for the following:

<u>Serial No.</u>	<u>Claim Name</u>	<u>Year</u>
A MC 89415	Scarecrow #2	1984

Owners: T. M. Johnson, Betty Wahlschlegel, Eric Challis

I do hereby certify that the within instrument was filed and recorded at the request of


on OCT 9 '79-9:35 AM o'clock Book 1249 Official Records Page 415-416

Records of Yavapai County, Arizona. WITNESS my hand and official seal the day and year first above written.

PATSY C. JENNEY, County Recorder

By Patsy Jenney Deputy

INDEXED



When recorded mail to:

Witness my hand and official seal

By

Fee: \$

AMC 89415

NOTICE OF MINING CLAIM LOCATION

- 1. Location Amendment Relocation
- 2. Placer Lode Millsite Tunnelsite

3. The name and address of the Locator is

Wahlschlegel T M
Betty Wahlschlegel - T.M. Johnson
Name

Box 365
Address

Mayer City AZ State 8633-3 Zip

4. The name of the claim is SCORCROW #2

5. The date of the location is 6 OCT 1979

6. The claim is 300 feet long and 600 feet wide. The distance from the Location monument to each end of the claim is 3000 feet in a Northwesterly direction and 600 feet in a SEasterly direction.

7. The general course of the claim is from the Northwesterly to the SEasterly

8. The location of the claim is in Section 5, Township 13-N, Range 1-E G&SRB&M, Big Bag Mining District, Yavapai County, Arizona.

9. If amending or relocating, the previous claim name was SCORCROW

_____ recorded in Docket _____, Book _____,

_____ Mining District, _____ County, Arizona.

10. The location of the claim with reference to a natural object or permanent monument is _____

3 miles southerly direction from Humboldt
and parallel to Big Bag Creek 1 mile north
Hwy 69

RECEIVED
B. L. M. AZ STATE OFFICE

OCT 22 1979

10:00 A.M.

PHOENIX, ARIZONA

COOWNERS T.M. Johnson - Marie Johnson
ERIC Challis

Date 4 OCT 1979

Betty Wahlschlegel

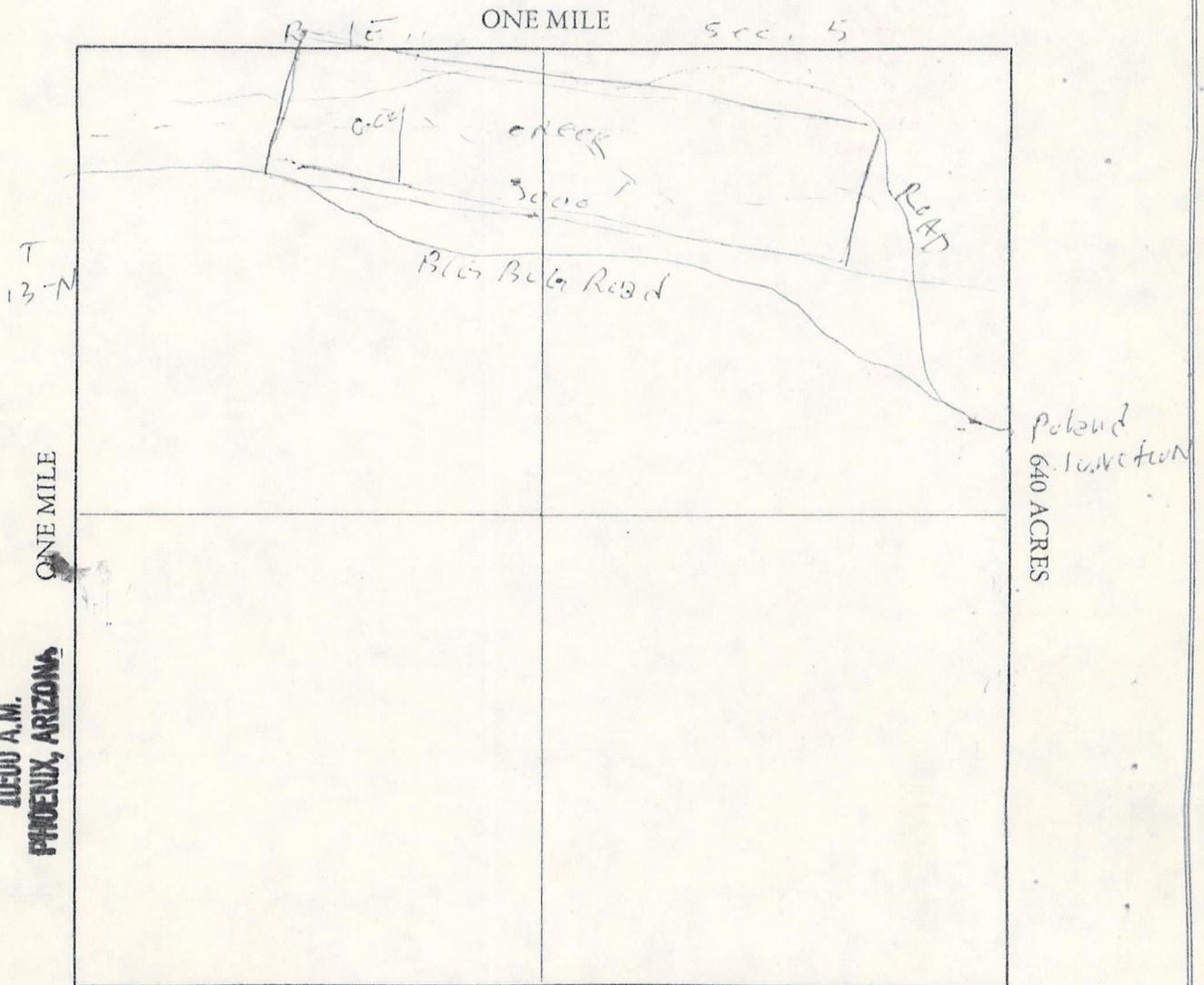
MAP OF MINING CLAIM LOCATION

- The name of the claim is SCORPION # 2
- The S.W. corner of the claim is 600 feet in a southerly direction to a survey monument or permanent natural object described as Big Bug Road 1/2 mile W. of Peland Junction.
- The type of location monument is stone-post
The type of corner and end monuments are stone
- The bearing and distance between the corners of the claim are beginning at the S.W. CORNER corner of the claim, 3000 feet in a Northwesterly direction to the N.W. corner, then 300 feet in a NE direction to the N.E. corner, then 3000 feet in a 9. EASTERN direction to the S.E. corner, then 600 feet in a Southerly direction to the point of beginning.

MAP

One inch = One thousand feet

North Arrow



RECEIVED
S. L. W. STATE OFFICE

OCT 22

10:00 A.M.
PHOENIX, ARIZONA

Section 5 Range 1-E Township 13-N, G&SRB&M

Date 4 OCT 1979

BOOK **1249** PAGE **416**

Signature


Betty Wohlseh
Signature

6-9-80
A MC 89416
PJ

STATE OF ARIZONA, County of Yavapai—ss. 8042
I do hereby certify that the within instrument was filed and recorded at the request of T. M. Johnson
on April 4 A.D., 1975 at 10:00 o'clock A.M. Book 959 Official Records
Page 389 Records of Yavapai County, Arizona.

WITNESS my hand and official seal the day and year first above written.
PATSY C. JENNEY, County Recorder
By Margaret R. Vale, Deputy

Notice of Mining Location
PLACER CLAIM



TO ALL WHOM IT MAY CONCERN:

This Placer Mining Claim, the name of which is the ARCO # 1, Turkey
Creek Mining Dist.

Place Mining Claim, situate on lands belonging to the United State of America, and being a form of valuable mineral deposit other than in veins or lodes of quartz or other rock in place, was entered upon and located for the purpose of exploration and purchase by Billy Rice
T. M. Johnson, Red Raven, WELTHA RAVEN
all citizens of the U.S.

(Locator must insert either "a citizen of the United States" or "who has declared his intention to become a citizen of the United States")
the undersigned, on the 2 day of April, 1975
and claim 20 acres thereof, and have marked the same on the ground as follows: Beginning at center monument + post in the

RECEIVED
B.L.M. AZ STATE OFFICE

SW CORNER of SECTION 1, T 11 N, R 1 W
(If the land be surveyed land, make the starting point a corner of a rectilinear subdivision of such survey)
WELTHA RAVEN, CRICK

OCT 17 1979
10:00 A.M.
PHOENIX, ARIZONA

at a monument (post, stone or other monument) where this notice is posted;
thence 300' feet to a S.E. DIRECTION
NE DIRECTION, thence 1500' feet to a
SW DIRECTION, thence 600' feet to a
SW DIRECTION, thence 1500' SW
feet to the place of beginning, containing 20 acres, all in
TURKEY CREEK

Mining District, in the County of Yavapai, in the State of Arizona,
about 6 miles in a W. W. direction from
WELTHA RAVEN

All done under the provisions of Chapter Six of Title XXXII, of the Revised Statutes of the United States [30 U.S.C.A. §21 et. seq.] and the laws of the State of Arizona.

Dated and posted on the ground this 2 day of April, 1975
Billy Rice WELTHA RAVEN
T. M. Johnson Red Raven

NOTE—This form of notice is for use upon surveyed lands, the claim must conform to such survey by rectilinear subdivisions.

STATE OF ARIZONA, I hereby certify that the within instrument was filed and recorded
County of _____, ss. _____, 19____, at _____ M.
In Docket No. _____, Page _____, at the request of _____

Fee No.:
Indexed:
Compared:
Photostated:
Fee: \$ _____

When recorded mail to:
T. M. Johnson
Box 164
WELTHA RAVEN #2 86333

Witness my hand and official seal.
BOOK 959 PAGE 389
County Recorder
By _____

RECEIVED
B. L. M. AZ STATE OFFICE

OCT 22 1979

10:00 A.M.
PHOENIX, ARIZONA

89417

STATE OF ARIZONA,

I hereby certify that the within instrument was filed and recorded

Fee No.:

County of _____

ss.

In Docket No. _____

Page _____



Instrument # 442
Recorded Official Records
of Yavapai County, Arizona.

JAN 5 '84 - 4 30 PM

at the request of J. M. Johnson
PATSY C. JENNEY, County Recorder
Deputy Andrew M. Weedon
Deputy Recorder

INDEXED

MICROFILMED

Fee: \$

When recorded mail to:

RUSH

AMENDED PLACER
NOTICE OF MINING CLAIM LOCATION

51
CA

- 1. Location Amendment Relocation
- 2. Placer Lode Millsite Tunnelsite

3. The name and address of ^{ONE OF THE} ~~the~~ Locators is

RECEIVED
B.L.M. AZ STATE OFFICE

T. M. JOHNSON

Name

JAN 09 1984

BOX 164

Address

7:45 A.M.
PHOENIX, ARIZONA

MAYER

City

ARIZONA

State

86333

Zip

4. ~~The name of the claim is~~ ^{THIS IS AN AMENDMENT} TO THE ARCO #2 (ASSOCIATED) PLACER CLAIM LOCATED

5. ~~The date of the location is~~ APRIL 2ND, 1975, AND OF RECORD IN BOOK 959, PAGE 8043, IN THE OFFICE OF THE RECORDER OF YAVAPAI COUNTY, AZ

6. The claim is 1,500 feet long and 600 feet wide. The distance from the Location monument to each end of the claim is 1,500 feet in a NW direction and 0 feet in a _____ direction.

7. The general course of the claim is from the SE to the NW

8. ^(AMENDED) The location of the claim is in Section SW 1/4 & SE 1/4 SEC 12, Township 11 N, Range 1 W

G&SRB&M, TURKEY CREEK Mining District, YAVAPAI County, Arizona.

9. If amending or relocating, the previous claim name was STILL IS ARCO #2 recorded in ^{PAGE} Docket 8043, Book 959,

TURKEY CREEK Mining District, YAVAPAI County, Arizona.

10. ^(AMENDED) The location of the claim with reference to a natural object or permanent monument is (SEE MAP)

THE EAST CENTER ENDLINE & THIS AMENDED LOCATION NOTICE WILL BE FOUND AT THE SOUTHWEST CORNER OF THE CORRAL THAT IS LOCATED IN THE PROJECTED UNSURVEYED NE 1/4 SEC. 12, T11N, R1W, G&SRB&M, AS SHOWN ON THE U.S.G.S. 7 1/2 MINUTE SERIES QUADRANGLE MAP TITLED "BATTLE FLAT QUADRANGLE" DATED 1974. BEGINNING AT THIS NOTICE & MONUMENT THENCE 300 FT IN A SW. DIRECTION, THENCE 1,500 FT IN A NW. DIRECTION, THENCE 600 FT IN NE. DIRECTION, THENCE 1,500 FT. IN SE DIRECTION, THENCE 300 FT IN A SW DIRECTION TO THE PLACE OF BEGINNING, CONTAINING OVER 20 ACRES ALL IN YAVAPAI COUNTY, ARIZONA.

Date 5 JAN 84

BOOK 1597 PAGE 966

J. M. Johnson
Signature

JAN 09 1984

PLACER
AMENDED MAP OF MINING CLAIM LOCATION

- The name of the claim is ARCO #2
- The SE corner of the claim is 300 feet in a SW direction

7:45 A.M.
PHOENIX, ARIZONA

to a survey monument or permanent natural object described as THE SW CORNER OF THE CORRAL SHOWN ON THE PROJECTED UNSURVEYED NE 1/4 OF SEC 12, T11N, R1W, ON THE U.S.G.S. BATTLE FLAT QUADRANGLE - ARIZONA - YAVAPAI CO., 7 1/2 MINUTE SERIES DATED 1974

- The type of location monument is _____

The type of corner and end monuments are _____

- The bearing and distance between the corners of the claim are beginning at the SE

corner of the claim, 1,500 feet in a NW direction to the SW

corner, then 600 feet in a NE direction to the NW corner,

then 1,500 feet in a SE direction to the NE corner, then

600 feet in a SW direction to the point of beginning.

JAN 28 AM
PHOENIX, ARIZONA

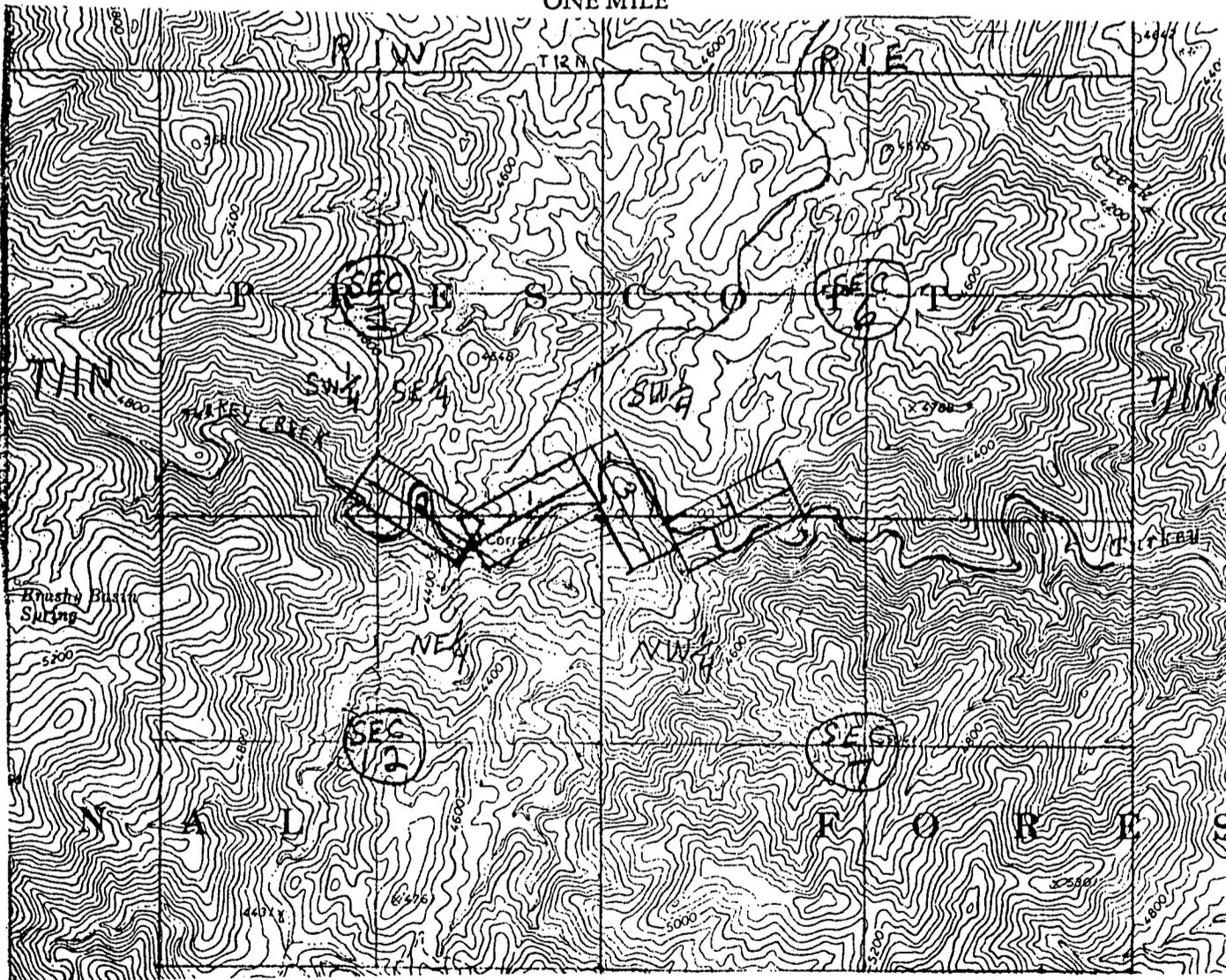
MAP

One inch = One thousand feet

North Arrow



ONE MILE



Section SE 1/4 SW 1/4 NE 1/4 SEC 12 Range 1W Township 11N G&SRB&M

Date 5 Jan 84

BOOK 1597 PAGE 907

[Handwritten Signature]
Signature

STATE OF ARIZONA, County of Yavapai—ss. 8043
I do hereby certify that the within instrument was filed and recorded at the request of T. M. Johnson
on April 4 A.D., 1975 at 10:00 o'clock A. M. Book 959 Official Records
Page 390 Records of Yavapai County, Arizona.
WITNESS my hand and official seal the day and year first above written.

INDEXED
PATSY C. JENNEY, County Recorder
By Margaret R. Thaler Deputy
RECORDED YAVAPAI COUNTY ARIZONA

Notice of Mining Location PLACER CLAIM

TO ALL WHOM IT MAY CONCERN:

This Placer Mining Claim, the name of which is the ARCO #2
TURKEY CREEK mining dist.
Place Mining Claim, situate on lands belonging to the United State of America, and being a form of
valuable mineral deposit other than in veins or lodes of quartz or other rock in place, was entered
upon and located for the purpose of exploration and purchase by Billy Rice
T.M. Johnson, Red Raven, Weltha Raven WELTHA RAVEN
all citizens of the U.S.

(Locator must insert either "a citizen of the United States" or "who has declared his intention to become a citizen of the United States")
the undersigned, on the 2 day of April, 1975
2nd claim 20 acres thereof, and have marked the same on the ground as
follows: Beginning at Monument (center) & Post in the S.W.
corner of Section 7, T.11N, R.1W,
(If the land be surveyed land, make the starting point a corner of a rectilinear subdivision of such survey)
TURKEY CREEK

RECEIVED
B.L.M. AZ STATE OFFICE

OCT 17 1979

10:00 A.M.

PHOENIX, ARIZONA

at a Monument (post, stone or other monument) where this notice is posted;
thence 300 feet to a SW direction
thence 1500 feet to a
NW direction, thence 600 feet to a
NE DIR, thence 1500 SE
feet to the place of beginning, containing 20 acres, all in
TURKEY CREEK CRK.
Mining District, in the County of Yavapai, in the State of Arizona,
about 6 miles in a NW direction from
Moyer AZ.

All done under the provisions of Chapter Six of Title XXXII, of the Revised Statutes of the United States [30 U.S.C.A. §21 et. seq.] and the laws of the State of Arizona.

Dated and posted on the ground this 2 day of April, 1975
Billy D Rice Weltha Raven
T.M. Johnson Red Raven

NOTE—This form of notice is for use upon surveyed lands, the claim must conform to such survey by rectilinear subdivisions.

STATE OF ARIZONA, County of _____	ss. I hereby certify that the within instrument was filed and recorded _____, 19____, at _____ M.	Fee No. _____
In Docket No. _____, Page _____, at the request of _____	Witness my hand and official seal.	Indexed _____
When recorded mail to:	BOOK 959 PAGE 390	Compared: _____
	County Recorder	Photostated: _____
	By _____ Deputy Recorder	Fee: \$ _____
		I. R. S.: \$ _____

RECEIVED
B. L. M. AZ STATE OFFICE
OCT 22 1979
10:00 A.M.
PHOENIX, ARIZONA

89418

STATE OF ARIZONA,
County of _____

I hereby certify that the within instrument was filed and recorded

Fee No. _____
INDEXED
MICROFILMED

In Docket No. _____ Page _____

RECORDED YAVAPAI COUNTY ARIZONA

Instrument # 443
Recorded Official Records
of Yavapai County, Arizona.
JAN 5 '84 - 4 30 PM
at the request of T.M. Johnson
PATSY C. JENNEY, County Recorder 1-2
Deputy Barthley J. Clipp

When recorded mail to:

RUSH

Fee: \$ _____

AMENDED PLACER NOTICE OF MINING CLAIM LOCATION

5/ CA

- 1. Location Amendment Relocation
- 2. Placer Lode Millsite Tunnelsite
- 3. The name and address of ^{ONE OF THE} the Locators is

RECEIVED
B.L.M. AZ STATE OFFICE
JAN 09 1984

T. M. JOHNSON
Name

Box 164
Address

7:45 A.M.
PHOENIX, ARIZONA

MAYER City ARIZONA State 86333 Zip

4. ~~The name of the claim is~~ ^{THIS IS AN AMENDMENT} TO THE ARCO #3 (ASSOCIATED) PLACER CLAIM LOCATED

5. ~~The date of the location is~~ APRIL 2ND, 1975, AND OF RECORD IN BOOK 959, PAGE 8044,
IN THE OFFICE OF THE RECORDER OF YAVAPAI COUNTY, AZ.

6. The claim is 1,500 feet long and 600 feet wide. The distance from the Location monument to each end of the claim is 1,500 feet in a SE direction and 0 feet in a _____ direction.

7. The general course of the claim is from the NW to the SE.

8. The location of the claim is in ^{AMENDED} Section SE 1, SEC 7, T11N, R1W AND SW 1/4 SEC 6 & NW 1/4 SEC 7, T11N, R1E, Township _____, Range _____
G&SRB&M, TURKEY CREEK Mining District, YAVAPAI County, Arizona.

9. If amending or relocating, the previous claim name was IT STILL IS ARCO #3
recorded in ^{PAGE} Docket 8044, Book 959,
TURKEY CREEK Mining District, YAVAPAI County, Arizona.

10. The ^{AMENDED} location of the claim with reference to a natural object or permanent monument is (SEE MAP)
THE SOUTH WEST CORNER MONUMENT OF ARCO #3 & THIS AMENDED LOCATION NOTICE WILL
BE FOUND AT THE COMMON CORNER MONUMENT OF THE NE CORNER OF ARCO #7 AND
THE SOUTH WEST CORNER OF ARCO #3 WHICH IS LOCATED ABOUT 7,515 FT IN
A NORTHEASTERLY DIRECTION FROM THE SOUTHWEST CORNER OF THE CORRAL SHOWING
ON THE PROJECTED UNSURVEYED NE 1/4 SEC 12, T11N, R1W, G&SRB&M ON U.S.G.S
7 1/2 MINUTE SERIES QUADRANGLE MAP TITLED "BATTLE FLAT QUADRANGLE" DATED 1974,
BEGINNING AT THIS LOCATION NOTICE THENCE 1,500 IN A SE DIRECTION, THENCE 600 FT IN A NE
DIRECTION, THENCE 1,500 FT IN NW DIRECTION, THENCE 600 FT IN A SW DIRECTION TO THE
PLACE OF BEGINNING, CONTAINING OVER 20 ACRES ALL IN YAVAPAI CO., AZ.

Date 5 JAN 84 BOOK 1597 PAGE 968

T.M. Johnson et al
Signature

RECEIVED

B.L.M. AZ STATE OFFICE

PLACER
AMENDED MAP OF MINING CLAIM LOCATION

JAN 09 1984

1. The name of the claim is ARCO # 3
2. The SW corner of the claim is ABOUT 1515 feet in a NE direction

7:45 A.M.
PHOENIX, ARIZONA

to a survey monument or permanent natural object described as THE SW CORNER OF THE CORRAL SHOWN ON THE PROJECTED UNSURVEYED NE 1/4 OF SEC 12, T11N, R10W ON THE U.S.G.S. BATTLE FLAT QUADRANGLE - ARIZONA TERRITORY AVAPAI CO. 7 1/2 MINUTE SERIES DATED 1974

3. The type of location monument is _____

The type of corner and end monuments are _____

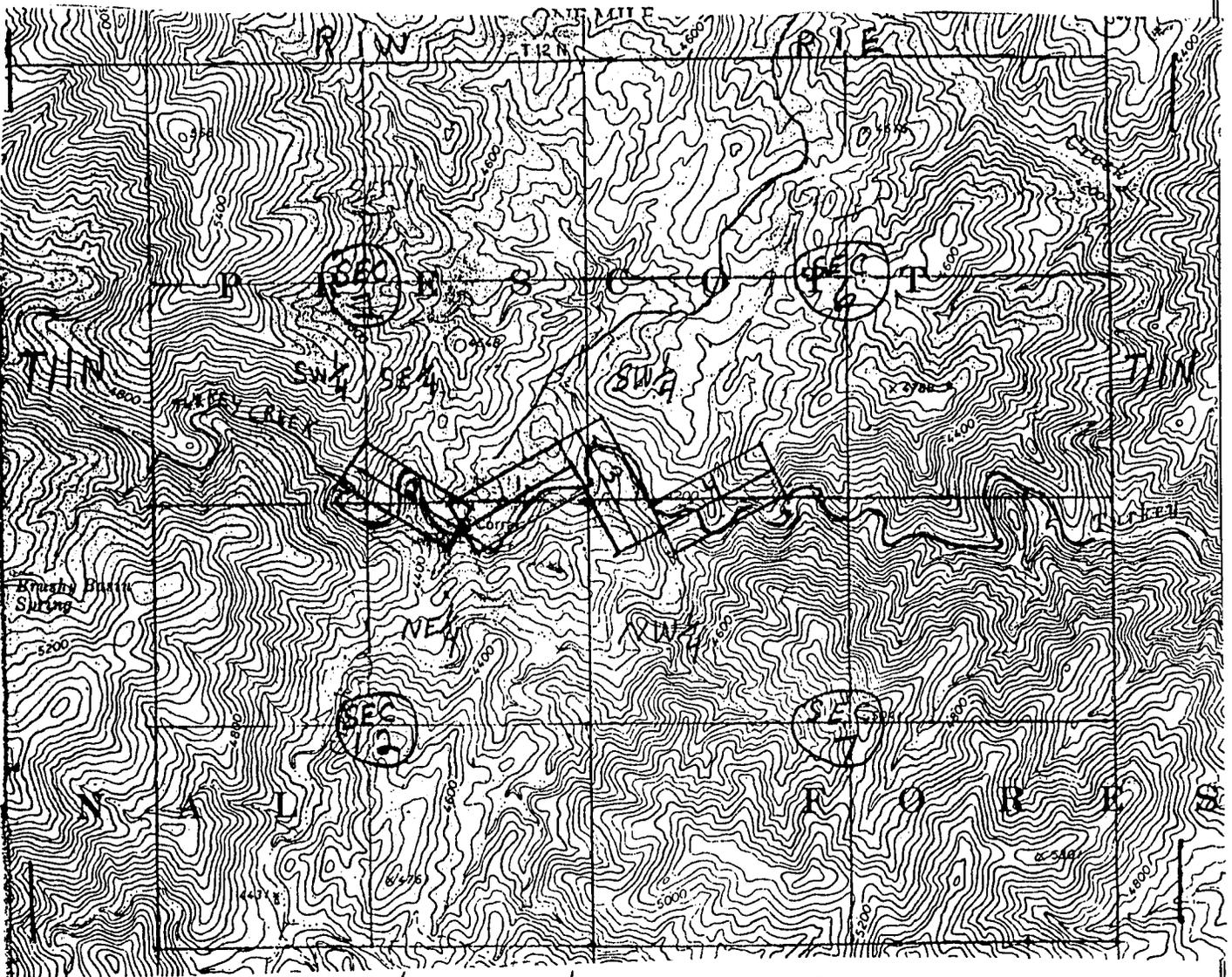
4. The bearing and distance between the corners of the claim are beginning at the SW corner of the claim, 1500 feet in a SE direction to the SE

corner, then 600 feet in a NE direction to the NE corner, then 1,500 feet in a NW direction to the NW corner, then 600 feet in a SW direction to the point of beginning.

MAP

One inch = One thousand feet

North Arrow



SE 1/4 SEC 1, T11N, R10W AND SW 1/4 SEC 6 & NW 1/4 SEC 7, T11N, R10E
Section _____ Range _____ Township _____

G&SRB&M

Date 5 Jan 84

BOOK 1597 PAGE 969

[Signature]
Signature

6-9-80
89

REC 89418

STATE OF ARIZONA, County of Yavapai—ss. 8044


I do hereby certify that the within instrument was filed and recorded at the request of T.M. Johnson
on April 4 A.D., 1975 at 10:00 o'clock A. M. Book 959 Official Records
Page 391 Records of Yavapai County, Arizona.

WITNESS my hand and official seal the day and year first above written.

INDEXED Microfilm

PATSY C. JENNEY, County Recorder
By Margaret R. Hale Deputy

Notice of Mining Location PLACER CLAIM



TO ALL WHOM IT MAY CONCERN:

This Placer Mining Claim, the name of which is the ARCO # 3
TURKEY CREEK MINING DIST.
Place Mining Claim, situate on lands belonging to the United State of America, and being a form of
valuable mineral deposit other than in veins or lodes of quartz or other rock in place, was entered
upon and located for the purpose of exploration and purchase by Billy Rice
T.M. Johnson, Red Rock, Waltha Raven
citizens of the U.S.

(Locator must insert either "a citizen of the United States" or "who has declared his intention to become a citizen of the United States")
the undersigned, on the 7 day of April, 1975
20 claim 20 acres thereof, and have marked the same on the ground as
follows: Beginning at Monument #157 (center) in the S.E.
corner of Section #6 T11N, R1E.
(If the land be surveyed land, make the starting point a corner of a rectilinear subdivision of such survey)

TURKEY CREEK
RECEIVED
B.L.M. AZ STATE OFFICE
OCT 17 1979

at a Monument 10:00 A.M. (post, stone or other monument) where this notice is posted;
thence 300' PHOENIX, ARIZONA feet to a Southerly
Westerly, thence 1500 feet to a
Northerly, thence 1000 feet to a
Southerly, thence 1500 EASTERN
feet to the place of beginning, containing 20 acres, all in TURKEY CREEK
ARCO

Mining District, in the County of Yavapai, in the State of Arizona,
about 6 miles in a W. direction from
Mayer AZ

All done under the provisions of Chapter Six of Title XXXII, of the Revised Statutes of the
United States [30 U.S.C.A. §21 et. seq.] and the laws of the State of Arizona.

Dated and posted on the ground this 4 day of April, 1975
Billy Rice Waltha Raven
T.M. Johnson J.R. Raven

NOTE—This form of notice is for use upon surveyed lands, the claim must conform to such
survey by rectilinear subdivisions.

STATE OF ARIZONA, County of _____	I hereby certify that the within instrument was filed and recorded ss. _____, 19____, at _____ M.	Fee No.: _____
In Docket No. _____, Page _____, at the request of _____	Witness my hand and official seal. BOOK <u>959</u> PAGE <u>391</u> County Recorder	Indexed: _____
When recorded mail to: <u>T.M. Johnson</u> <u>Box 164</u> <u>MAYER AZ. 86333</u>	By _____ Deputy Recorder	Compared: _____
		Photostated: _____
		Fee: \$ _____
		I. R. S.: \$ _____

RECEIVED
B. L. M. AZ STATE OFFICE

OCT 22 1979

10:00 A.M.
PHOENIX, ARIZONA

PHOENIX, ARIZONA
OCT 22 1979

RECEIVED
B.L.M. AT STATE
MAY 21 1987
745 A.M.
PHOENIX, ARIZONA

INDEXED
MICROFILMED

INSTRUMENT # 8718586
OFFICIAL RECORDS OF
YAVAPAI COUNTY
PATSY C. JENNEY
REQUEST OF:
T M JOHNSON
DATE: 05/14/87 TIME: 13:30
FEE: 5.00
BOOK 1933 PAGE 573 PAGES: 001

RUSH

AMMENDMENT TO CLAIMS

89416 THRU
89419

STATE OF ARIZONA }
COUNTY OF YAVAPAI } SS.

\$ 5	1	P	4	Co	5	St
Bk		Map				Pcl

- INTEREST IN FOLLOWING PLACER MINING CLAIMS ARE ASSUMED BY T.M. JOHNSON, FROM BETTY WOHLschlegal (WIFE) DECEASED.
- ARCO NO 1-2-3-4 PLACER MINING CLAIMS, SERIAL NUMBERS 89416 to 89419 INCLUSIVE.

SEAL

T.M. JOHNSON (OWNER)
13 MAY 1987

ENTERED IN COMPUTER
5-21-87

DATED May 13, 1987

T.M. Johnson

SUSCRIBED AND SWORN BEFORE ME, A NOTARY PUBLIC
THIS 13 DAY OF May 1987 BY T. M. Johnson

MY COMMISSION EXPIRES
My Commission Expires Aug. 31, 1988

Alex E. Schaff
NOTARY PUBLIC

T.M. JOHNSON Box 164
MAYER, ARIZONA 86333

89419

STATE OF ARIZONA,

I hereby certify that the within instrument was filed and recorded

Fee No.:

County of:


ss.

19

at

M

In Docket No. _____, Page _____



Instrument # 444
Recorded Official Records
of Yavapai County, Arizona.

JAN 5 '84 - 4 20 PM

at the request of Tom Johnson
PATSY C. JENNEY, County Recorder 1-2
Deputy Dorothy J. Clupper

updated
2-17-84
INDEXED

MICROFILMED

Fee: \$

When recorded mail to:

RUSH

AMENDED PLACER

NOTICE OF MINING CLAIM LOCATION

W
CA

- 1. Location Amendment Relocation
- 2. Placer Lode Millsite Tunnelsite
- 3. The name and address of ^{ONE OF THE} the Locator is

RECEIVED
B.I.M. AZ STATE OFFICE

T. M. JOHNSON

Name

JAN 09 1984

Box 164

Address

7:45 A.M.
PHOENIX, ARIZONA

MAYER

City

ARIZONA

State

86333

Zip

- 4. ^{THIS IS AN AMENDMENT} The name of the claim is TO THE ARCO #4 (ASSOCIATED) PLACER CLAIM LOCATED
- 5. The date of the location is APRIL 2ND 1975, AND OF RECORD IN BOOK 959, PAGE 8045, IN THE OFFICE OF THE RECORDER OF YAVAPAI CO, AZ.
- 6. The claim is 1,500 feet long and 500 feet wide. The distance from the Location monument to each end of the claim is 1,500 feet in a NE direction and 0 feet in a _____ direction.
- 7. The general course of the claim is from the W to the E
- 8. The ^{AMENDED} location of the claim is in Section NW 1/4 SEC 7, Township 11N, Range 1E G&SRB&M, TURKEY CREEK Mining District, YAVAPAI County, Arizona.
- 9. If amending or relocating, the previous claim name was 2 STILL IS ARCO #4 recorded in ^{PAGE} 8045, Book 959, TURKEY CREEK Mining District, YAVAPAI County, Arizona.

- 10. The ^{AMENDED} location of the claim with reference to a natural object or permanent monument is (SEE MAP) THE WEST CENTER END LINE OF THIS AMENDED LOCATION NOTICE WILL BE FOUND AT THE NORTHEAST CORNER MONUMENT OF ARCO #3 WHICH IS LOCATED ABOUT 2,410 FT ALMOST DUE EAST OF THE SW CORNER OF THE CORRAL SHOWN ON THE PROJECTED UNSURVEYED NE 1/4 SEC 12, T11N, R11W, G&SRB&M O.N.U.S.G.S. 7 1/2 MINUTE SERIES QUADRANGLE MAP TITLED "BATTLE FLAT QUADRANGLE" DATED 1974. BEGINNING AT THIS LOCATION NOTICE THENCE 300 FT IN A SE DIRECTION, THENCE 1500 FT IN A NE DIRECTION, THENCE 600 FT IN NW DIRECTION, THENCE 1500 FT IN A SW DIRECTION THENCE 300 FT IN A SE DIRECTION TO THE PLACE OF BEGINNING, CONTAINING OVER 20 ACRES ALL IN YAVAPAI CO. AZ.

Date 5 JAN, 84

BOOK 1597 PAGE 970

Tom Johnson et al
Signature

JAN 09 1984

PLACED
A MEENDED **MAP OF MINING CLAIM LOCATION**

- The name of the claim is ARCO #4
- The NW corner of the claim is ABOUT 2,400 feet in a NE direction

7:45 A.M.
PHOENIX, ARIZONA

to a survey monument or permanent natural object described as THE SW CORNER OF THE CORRAL SHOWN ON THE PROTECTED UNSURVEYED NE 1/4 OF SEC 12, T11N, R10W ON THE U.S.G.S. BATTLE FLAT QUADRANGLE - ARIZONA - YAVAPAI COUNTY 15 MINUTE SERIES DATED 1974

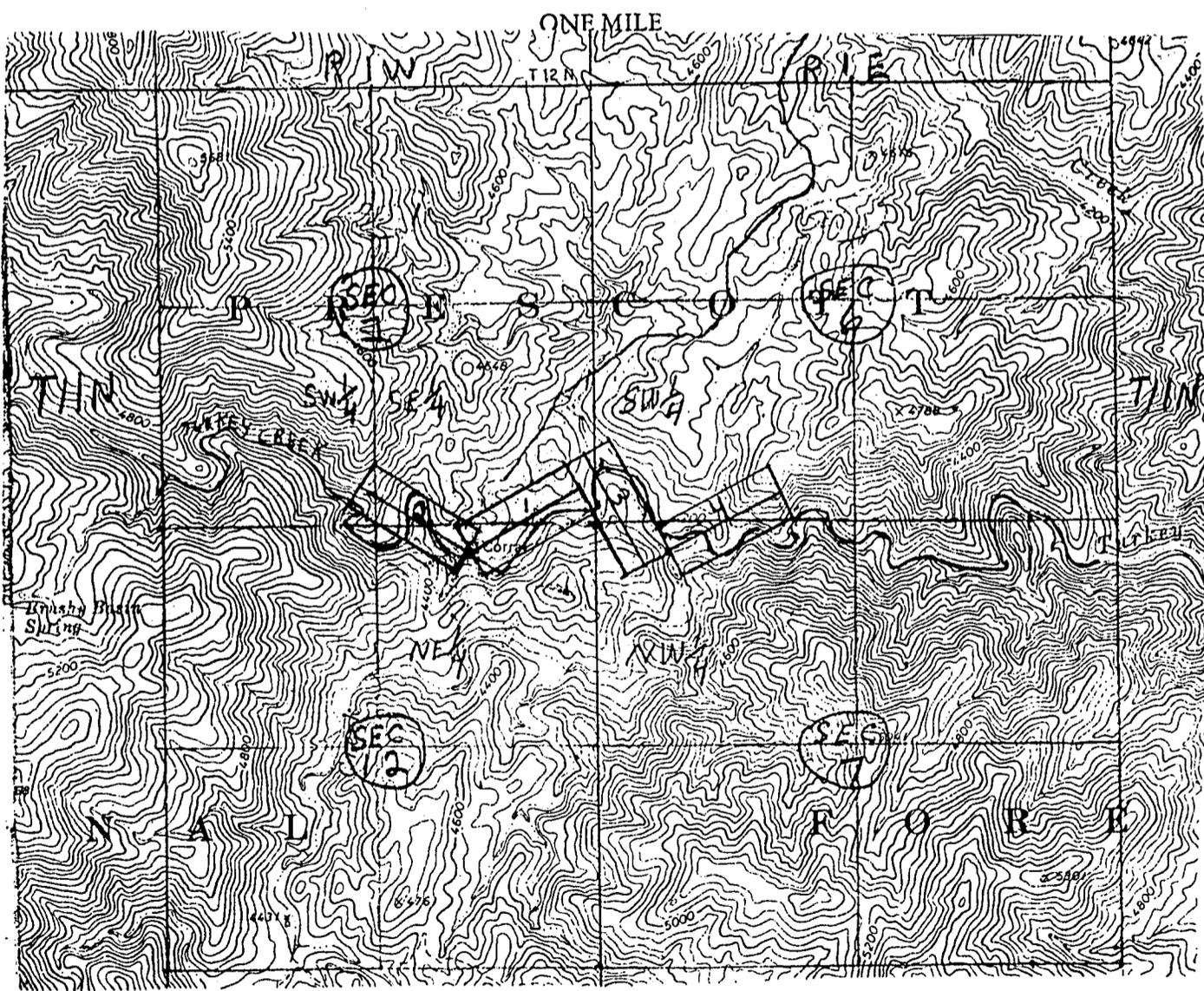
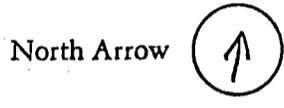
- The type of location monument is _____

The type of corner and end monuments are _____

- The bearing and distance between the corners of the claim are beginning at the SW corner of the claim, 1,500 feet in a NE direction to the SE corner, then 600 feet in a NW direction to the NE corner, then 1,500 feet in a SW direction to the NW corner, then 600 feet in a SE direction to the point of beginning.

MAP

One inch = One thousand feet



Section SW 1/4 SEC 6 + NW 1/4 SEC 7 Range 1E Township 11N G&SRB&M

Date 5 Jan 84

BOOK 1597 PAGE 971

Signature

6-9-809

DC 89419

STATE OF ARIZONA, County of Yavapai—ss. 8045

I do hereby certify that the within instrument was filed and recorded at the request of T. M. Johnson on April 4 A.D., 1975 at 10:00 o'clock A. M. Book 959 Official Records Page 392 Records of Yavapai County, Arizona.

WITNESS my hand and official seal the day and year first above written.


PATSY C. JENNEY, County Recorder

By Margaret R. [unclear] Deputy

INDEXED

Microfilmed

Notice of Mining Location PLACER CLAIM



TO ALL WHOM IT MAY CONCERN:

This Placer Mining Claim, the name of which is the ARCC # 4 TRUCKY CREEK MINING DIST. Place Mining Claim, situate on lands belonging to the United State of America, and being a form of valuable mineral deposit other than in veins or lodes of quartz or other rock in place, was entered

upon and located for the purpose of exploration and purchase by Billy Rice T.M. Johnson, Red Raven, Waltha Raven Waltha Raven of Mayer AZ. all citizens of the U.S.

(Locator must insert either "a citizen of the United States" or "who has declared his intention to become a citizen of the United States") the undersigned, on the 2 day of April, 1975

and claim 20 acres thereof, and have marked the same on the ground as follows: Beginning at monument and post (center) in the S.E. corner of Section #6 T11N, R1E. (If the land be surveyed land, make the starting point a corner of a rectilinear subdivision of such survey)

TRUCKY CREEK **RECEIVED**
B.L.M. AZ STATE OFFICE

OCT 17 1979

10:00 A.M.

at a monument (post stone or other monument) where this notice is posted;

thence 300 feet to a Southwly dir.,
thence 1500 feet to a Westernly dir.,
thence 600 feet to a Northwly dir.,
thence 1500 Northwly feet to the place of beginning, containing 20 acres, all in TRUCKY CREEK ARCC.

Mining District, in the County of Yavapai, in the State of Arizona, about 1 miles in a W direction from Mayer AZ.

All done under the provisions of Chapter Six of Title XXXII, of the Revised Statutes of the United States [30 U.S.C.A. §21 et. seq.] and the laws of the State of Arizona.

Dated and posted on the ground this 2 day of April, 1975

Billy Rice Waltha M. Raven
T.M. Johnson J.R. Raven

NOTE—This form of notice is for use upon surveyed lands, the claim must conform to such survey by rectilinear subdivisions.

STATE OF ARIZONA, County of _____	ss. I hereby certify that the within instrument was filed and recorded _____, 19____, at _____ M.	Fee No. _____
In Docket No. _____, Page _____, at the request of _____	Witness my hand and official seal.	Indexed: _____
When recorded mail to: <u>T.M. Johnson</u> <u>Box 164</u> <u>Mayer AZ, 86333</u>	By _____ Deputy Recorder	Compared: _____
	BOOK <u>959</u> PAGE <u>392</u> County Recorder	Photostated: _____
		Fee: \$ _____
		I. R. S.: \$ _____

RECEIVED
B. L. M. AZ STATE OFFICE
OCT 22 1979
1000 A.M.
PHOENIX, ARIZONA